Open Geospatial Consortium

Submission Date: 2015-09-01

Approval Date: 2015-11-06

Publication Date: 2016-04-27

External identifier of this OGC® document: http://www.opengis.net/doc/PER/GW2IE

Internal reference number of this OGC® document: 15-082

Category: OGC® Engineering Report

Editor: Boyan Brodaric

OGC GroundWaterML 2 – GW2IE FINAL REPORT

Copyright notice

Copyright © 2016 Open Geospatial Consortium To obtain additional rights of use, visit http://www.opengeospatial.org/legal/.

Warning

This document is not an OGC Standard. This document presents a discussion of technology issues considered in an initiative of the OGC Interoperability Program. This document does not represent an official position of the OGC. It is subject to change without notice and may not be referred to as an OGC Standard. However, the discussions in this document could very well lead to the definition of an OGC Standard. Recipients of this document are invited to submit, with their comments, notification of any relevant patent rights of which they are aware and to provide supporting documentation.

Document type: OGC® Public Engineering Report

Document subtype: NA
Document stage: Approved
Document language: English

License Agreement

Permission is hereby granted by the Open Geospatial Consortium, ("Licensor"), free of charge and subject to the terms set forth below, to any person obtaining a copy of this Intellectual Property and any associated documentation, to deal in the Intellectual Property without restriction (except as set forth below), including without limitation the rights to implement, use, copy, modify, merge, publish, distribute, and/or sublicense copies of the Intellectual Property, and to permit persons to whom the Intellectual Property is furnished to do so, provided that all copyright notices on the intellectual property are retained intact and that each person to whom the Intellectual Property is furnished agrees to the terms of this Agreement.

If you modify the Intellectual Property, all copies of the modified Intellectual Property must include, in addition to the above copyright notice, a notice that the Intellectual Property includes modifications that have not been approved or adopted by LICENSOR.

THIS LICENSE IS A COPYRIGHT LICENSE ONLY, AND DOES NOT CONVEY ANY RIGHTS UNDER ANY PATENTS THAT MAY BE IN FORCE ANYWHERE IN THE WORLD.

THE INTELLECTUAL PROPERTY IS PROVIDED "AS IS", WITHOUT WARRANTY OF ANY KIND, EXPRESS OR IMPLIED, INCLUDING BUT NOT LIMITED TO THE WARRANTIES OF MERCHANTABILITY, FITNESS FOR A PARTICULAR PURPOSE, AND NONINFRINGEMENT OF THIRD PARTY RIGHTS. THE COPYRIGHT HOLDER OR HOLDERS INCLUDED IN THIS NOTICE DO NOT WARRANT THAT THE FUNCTIONS CONTAINED IN THE INTELLECTUAL PROPERTY WILL MEET YOUR REQUIREMENTS OR THAT THE OPERATION OF THE INTELLECTUAL PROPERTY WILL BE UNINTERRUPTED OR ERROR FREE. ANY USE OF THE INTELLECTUAL PROPERTY SHALL BE MADE ENTIRELY AT THE USER'S OWN RISK. IN NO EVENT SHALL THE COPYRIGHT HOLDER OR ANY CONTRIBUTOR OF INTELLECTUAL PROPERTY RIGHTS TO THE INTELLECTUAL PROPERTY BE LIABLE FOR ANY CLAIM, OR ANY DIRECT, SPECIAL, INDIRECT OR CONSEQUENTIAL DAMAGES, OR ANY DAMAGES WHATSOEVER RESULTING FROM ANY ALLEGED INFRINGEMENT OR ANY LOSS OF USE, DATA OR PROFITS, WHETHER IN AN ACTION OF CONTRACT, NEGLIGENCE OR UNDER ANY OTHER LEGAL THEORY, ARISING OUT OF OR IN CONNECTION WITH THE IMPLEMENTATION, USE, COMMERCIALIZATION OR PERFORMANCE OF THIS INTELLECTUAL PROPERTY.

This license is effective until terminated. You may terminate it at any time by destroying the Intellectual Property together with all copies in any form. The license will also terminate if you fail to comply with any term or condition of this Agreement. Except as provided in the following sentence, no such termination of this license shall require the termination of any third party end-user sublicense to the Intellectual Property which is in force as of the date of notice of such termination. In addition, should the Intellectual Property, or the operation of the Intellectual Property, infringe, or in LICENSOR's sole opinion be likely to infringe, any patent, copyright, trademark or other right of a third party, you agree that LICENSOR, in its sole discretion, may terminate this license without any compensation or liability to you, your licensees or any other party. You agree upon termination of any kind to destroy or cause to be destroyed the Intellectual Property together with all copies in any form, whether held by you or by any third party.

Except as contained in this notice, the name of LICENSOR or of any other holder of a copyright in all or part of the Intellectual Property shall not be used in advertising or otherwise to promote the sale, use or other dealings in this Intellectual Property without prior written authorization of LICENSOR or such copyright holder. LICENSOR is and shall at all times be the sole entity that may authorize you or any third party to use certification marks, trademarks or other special designations to indicate compliance with any LICENSOR standards or specifications. This Agreement is governed by the laws of the Commonwealth of Massachusetts. The application to this Agreement of the United Nations Convention on Contracts for the International Sale of Goods is hereby expressly excluded. In the event any provision of this Agreement shall be deemed unenforceable, void or invalid, such provision shall be modified so as to make it valid and enforceable, and as so modified the entire Agreement shall remain in full force and effect. No decision, action or inaction by LICENSOR shall be construed to be a waiver of any rights or remedies available to it.

Contents

1.	Sco	ope	. 12
1	.1	Motivation	. 13
1	.2	Historical background	. 13
2.	Co	nformance	. 14
2	2.1	XML implementation.	. 14
2	2.2	Use of vocabularies	. 14
2	2.3	Groundwater data	. 15
3.	Re	ferences	. 15
4.	Te	rms and Definitions	. 16
5.	Co	nventions	. 19
5	5.1	Requirements class	. 19
5	5.2	Requirement	. 20
5	5.3	Conformance class	. 20
5	5.4	Identifiers	. 21
5	5.5	External package abbreviations	. 21
5	5.6	Abbreviated terms	. 22
5	5.7	UML notation.	. 23
5	5.8	Finding requirements and recommendations	. 23
6.	Ba	ckground	. 24
6	5.1	Technical Basis	. 24
6	5.2	Overview of Observations & Measurements	. 24
6	5.3	Sampling features	. 24
6	5.4	Overview of GeoSciML 3.2	. 25
7	Co	ncentual Model	26

Hyc	drogeological Units	26
Flui	id Bodies	27
Voi	ds	27
Flo	W	27
We	lls	27
Cor	nceptual Model Specification	28
.6.1	DocumentCitation	33
.6.2	Elevation	33
.6.3	GL_EarthMaterial	33
.6.4	GL_GeologicUnit	34
.6.5	GW_Aquifer	34
.6.6	GW_AquiferSystem	35
.6.7	GW_AquiferUnit	36
.6.8	GW_Basin	37
.6.9	GW_BiologicConstituent	37
.6.10	GW_ChemicalConstituent	38
.6.11	GW_ConfiningBed	38
.6.12	GW_Constituent	39
.6.13	GW_ConstituentRelation	41
.6.14	GW_Discharge	41
.6.15		
.6.16	GW Flow	42
.6.17	_	
.6.18		
.6.19		
	Flux Voi Flow We Cor .6.1 .6.2 .6.3 .6.4 .6.5 .6.6 .6.7 .6.8 .6.9 .6.10 .6.11 .6.12 .6.13 .6.14 .6.15 .6.16 .6.17	Fluid Bodies Voids Flow Wells Conceptual Model Specification .6.1 DocumentCitation .6.2 Elevation .6.3 GL_EarthMaterial .6.4 GL_GeologicUnit .6.5 GW_Aquifer .6.6 GW_Aquifer .6.6 GW_AquiferUnit .6.8 GW_Basin .6.9 GW_BiologicConstituent .6.10 GW_ChemicalConstituent .6.11 GW_ConfiningBed .6.12 GW_Constituent .6.13 GW_Constituent .6.14 GW_Discharge .6.15 GW_Divide .6.16 GW_Flow .6.17 GW_FlowSystem

	7.6.20	GW_FluidBodySurface	47
	7.6.21	GW_HydrogeoUnit	47
	7.6.22	GW_HydrogeoVoid	50
	7.6.23	GW_InterFlow	51
	7.6.24	GW_IntraFlow	53
	7.6.25	GW_Licence	53
	7.6.26	GW_ManagementArea	53
	7.6.27	GW_MaterialConstituent	56
	7.6.28	GW_Mixture	56
	7.6.29	GW_MonitoringSite	56
	7.6.30	GW_Porosity	57
	7.6.31	GW_Recharge	57
	7.6.32	GW_Spring	58
	7.6.33	GW_UnitFluidProperty	58
	7.6.34	GW_UnitProperties	59
	7.6.35	GW_UnitVoidProperty	59
	7.6.36	GW_Vulnerability	60
	7.6.37	GW_WaterBudget	60
	7.6.38	GW_Well	61
	7.6.39	GW_Yield	62
8.	Logica	l Model	63
8	8.1 Log	gical Model Specification	65
	8.1.1	BoreCollar	75
	8.1.2	Borehole	75
	8.1.3	Casing	77

8.1.4	CasingComponent	77
8.1.5	ConstructionComponent	78
8.1.6	Equipment	79
8.1.7	Filtration	80
8.1.8	FiltrationComponent	80
8.1.9	GW_GeologyLog	81
8.1.1	0 GW_GeologyLogCoverage	82
8.1.1	1 LogValue	83
8.1.1	2 Screen	83
8.1.1	3 ScreenComponent	84
8.1.1	4 Sealing	85
8.1.1	5 SealingComponent	86
8.1.1	6 WellConstruction	87
9. Requ	irements Classes (normative)	88
9.1 A	bstract requirements classes: GWML2 core logical model	88
9.1.1	Quantities	89
9.1.2	Code lists	89
9.1.3	Code lists URI	89
9.1.4	Identifier	90
9.1.5	Feature	90
9.2 R	equirement class: GWML2-Main	90
9.2.1	Feature of interest for Association classes	90
9.3 R	equirement class: GWML2-Constituent	92
9.4 R	equirement class: GWML2-Flow	93
9.5 R	equirement class: GWML2-Well	93

9.5.1 Water wells		93
9.5.2 Well shape		95
9.5.3 Relative position		95
9.5.4 Geology Log		96
9.5.5 Monitoring Sites.		97
9.6 Requirement class: G	WML2-WellConstruction	97
9.6.1 Borehole		97
9.6.2 Construction		97
9.7 Requirement class: V	ertical Well (profile)	98
9.8 Requirement Class: C	GeologyLog (profile)	98
9.9 Requirement class: A	quifer test (profile)	100
9.9.1 Aquifer Test O&	M mapping	102
9.9.2 GW_AquiferTest	<u> </u>	103
9.9.3 SF_SamplingFea	ture properties	103
9.9.4 OM_Observation	1	106
9.9.5 Aquifer test over	view	108
10. XML Implementation (r	normative)	109
10.1 GWML2-XSD		109
10.1.1 Identifier		112
10.1.2 By-Reference pr	roperties	113
10.2 Requirement class:	GWML2-Main XML encoding	114
10.3 Requirement class: 0	GWML2-Constituent XML encoding	116
10.4 Requirement class: 0	GWML2-Flow XML encoding	116
10.5 Requirement class: 0	GWML2-Well XML encoding	117
10.5.1 Well shape		118

10.5.2	Monitoring Sites	123
10.6 Re	equirement class: GWML2-WellConstruction XML encoding	123
10.7 Re	equirement class: GWML2-Well-Vertical XML encoding (profile)	125
10.8 Re	equirement class: GeologicLog XML encoding	125
10.9 Re	equirement class: Aquifer test XML encoding	127
A.1 Int	roduction	132
A.2 Co	nformance classes – UML packages	132
A.2.1	Conformance class: GWML 2.0 core logical model (Abstract)	132
A.2.2	Conformance class: GWML 2.0 main logical model	134
A.2.3	Conformance class: GWML 2.0 constituent logical model	135
A.2.4	Conformance class: GWML 2.0 flow logical model	135
A.2.5	Conformance class: GWML 2.0 Well logical model	135
A.2.6	Conformance class GWML 2.0 Construction logical model	138
A.2.7	Conformance class: GWML 2.0 Vertical Well logical model	139
A.2.8	Conformance class: GWML 2.0 Geologic logs	140
A.2.9	Conformance class : GWML 2.1 Aquifer Test	140
A.3 Co	nformance classes – XML encoding	142
A.3.1	Conformance classes: xml-rules	142
A.3.2	Conformance classes : GWML2-Main xml encoding	144
A.3.3	Conformance classes : GWML2-Constituent xml encoding	144
A.3.4	Conformance classes : GWML2-flow xml encoding	145
A.3.5	Conformance classes: GWML2-well xml encoding	145
A.3.6	Conformance classes : GWML2-construction xml encoding	147
A.3.7	Conformance classes: GWML2-vertical well xml encoding	148
A.3.8	Conformance classes: GWML2-Aquifertest xml encoding	148

1.	Commercial Use Case	. 151
2.	Policy Use Case	. 154
3.	Environmental Use Case	. 158
4.	Scientific Use Case	. 161
5	Technologic Use Case	164

i. Abstract

This document describes a conceptual model, logical model, and GML/XML encoding rules for the exchange of groundwater data. In addition, this document provides GML/XML encoding examples for guidance.

ii. Keywords

The following are keywords to be used by search engines and document catalogues.

ogcdoc, OGC document, groundwater, hydrogeology, aquifer, water well, observation, GroundwaterML, GWML2, well construction, UML, GML

iii. Preface

The primary goal of this document is to capture the semantics, schema, and encoding syntax of key groundwater data, in order to enable information systems to interoperate with such data.

Attention is drawn to the possibility that some of the elements of this document may be the subject of patent rights. The Open Geospatial Consortium shall not be held responsible for identifying any or all such patent rights.

Recipients of this document are requested to submit, with their comments, notification of any relevant patent claims or other intellectual property rights of which they may be aware that might be infringed by any implementation of the standard set forth in this document, and to provide supporting documentation.

iv. Submitting organizations

The following organizations submitted this Document to the Open Geospatial Consortium (OGC):

Geological Survey of Canada (GSC), Canada
U.S. Geological Survey (USGS), United States of America
Commonwealth Scientific and Industrial Research Organisation (CSIRO), Australia
Bureau of Meteorology (BOM), Australia
Federation University Australia (FedUni), Australia
Bureau de Recherches Géologiques et Minières (BRGM), France
Geological Surveys of Germany (GSG), Germany
Salzburg University (U Salzburg), Austria

which this document was developed: ☐ Geological Survey of Canada (GSC), Canada ☐ U.S. Geological Survey (USGS), United States of America ☐ Commonwealth Scientific and Industrial Research Organisation (CSIRO), Australia ☐ Federation University Australia (FedUni), Australia ☐ Bureau of Meteorology (BOM), Australia ☐ European Commission, Directorate General – Joint Research Centre (JRC), European Union □ Polish Association for Spatial Information □ Polish Geological Institute (PGI), Poland ☐ Geological Surveys of Germany (GSG), Germany Salzburg University (U Salzburg), Austria ☐ Bureau de Recherches Géologiques et Minières (BRGM), France ☐ British Geological Survey (BGS), U.K. International Groundwater Resources Assessment Centre (IGRAC), UNESCO

The following organizations initiated the Groundwater Interoperability Experiment 2 in

v. Submitters

All questions regarding this submission should be directed to the editor or the submitters:

Name	Affiliation
Boyan Brodaric	GSC
Eric Boisvert	GSC
Jessica Lucido	USGS
Bruce Simons	CSIRO
Peter Dahlhaus	FedUni
Bernhard Wagner	GSG
Sylvain Grellet	BRGM
Alexander Kmoch	U Salzburg

vi. Future Work

Future work involves coordination with ongoing OGC hydrology standards for surface water and time series observations, to demonstrate how these emerging standards can operate together.

1. Scope

This document is a conceptual and encoding specification for the representation of core groundwater data. GroundWaterML2 is implemented as an application schema of the Geography Markup Language (GML) version 3.2.1, and re-uses entities from other GML application schema, most notably the OGC Observations & Measurements standard and the GeoSciML 3.2.0 standard from the International Union of Geological Sciences (IUGS).

GroundWaterML2.1 (GWML2) is designed to enable a variety of data exchange scenarios. These scenarios are captured by its five motivating use cases, including:

- (1) a commercial use-case focused on drilling water wells with knowledge of aquifers;
- (2) a policy use case concerned with the management of groundwater resources;
- (3) an environmental use-case that considers the role of groundwater in natural ecosystems;
- (4) a scientific use-case concerned with modeling groundwater systems; and
- (5) a technologic use-case concerned with interoperability between diverse information systems and associated data formats.

GWML2 is designed in three stages, each consisting of a schema that builds on the previous stages. The three schemas include:

- (1) **Conceptual** (UML): a technology-neutral schema denoting the semantics of the domain;
- (2) **Logical** (UML): a GML-specific schema that incorporates the OGC suite of standards; and
- (3) XML schema (XSD): a GML syntactical encoding of the logical schema.

In addition, this specification describes general and XML-specific encoding requirements, general and XML-specific conformance tests, and XML encoding examples. The specification is designed for future extension into other non-XML encoding syntaxes, which would require each such encoding to describe the related schema, requirements and conformance classes, as well as provide examples.

The GroundWaterML2 Logical and XML schemas are organized into 6 modular packages.

(1) GWML2-Main: core elements such as aquifers, their pores, and fluid bodies.

- (2) GWML2-Constituent: the biologic, chemical, and material elements of a fluid body.
- (3) GWML2-Flow: groundwater flow within and between containers.
- (4) GWML2-Well: water wells, springs, and monitoring sites.
- (5) GWML2-WellConstruction: the components used to construct a well.
- (6) GWML2-AquiferTest: the elements composing an aquifer test (e.g. pumping test).

Altogether, the schemas and packages represent a precise description of the key features associated with the groundwater domain, as well as their properties and relationships. This provides a semantics and syntax for the correct machine interpretation of the data, which promotes proper use of the data in further analysis. Existing systems can use GWML2 to 'bridge' between existing schema or systems, allowing consistency of the data to be maintained and enabling interoperability.

1.1 Motivation

A significant portion of the global water supply can be attributed to groundwater resources. Effective management of such resources requires the collection, management and delivery of related data, but these are impeded by issues related to data availability, distribution, fragmentation, and heterogeneity: collected data are not all readily available and accessible, available data is distributed across many agencies in different sectors, often thematically fragmented, and similar types of data are diversely structured by the various data providers. This situation holds both within and between political entities, such as countries or states, thereby impairing groundwater management across all jurisdictions. Groundwater data networks are an emerging solution to this problem as they couple data providers through a unified data delivery vehicle, thus reducing or eliminating distribution, fragmentation, and heterogeneity through the incorporation of standards for data access and data content. The relative maturity of OGC data access standards, such as the Web Feature Service (WFS) and Sensor Observation Service (SOS), combined with the rise of water data networks, have created a need for GroundWaterML2 (GWML2), a common groundwater data specification.

1.2 Historical background

Several activities have influenced the development of GWML2:

GWML1: a GML application schema for groundwater data developed at Natural
Resources Canada used to exchange groundwater data within Canada, between
Canada and the USA, and in some other international initiatives (Boisvert &
Brodaric, 2012).
GWIE1: an interoperability experiment within the OGC HDWG, in which
groundwater data was shared across the USA-Canada border (Brodaric & Booth,
2011).
INSPIRE Data Specification on Geology: a conceptual model for geology and
hydrogeology with regulatory force in the European Union (INSPIRE, 2013), and
for which GWML2 is expected to be an encoding candidate.

2. Conformance

This specification has been written to be compliant with the OGC Specification Model – A Standard for Modular Specification (OGC 08-131r3). Extensions of this specification shall themselves be conformant to the OGC Specification Model.

2.1 XML implementation

The XML implementation (encoding) of the conceptual and logical groundwater schemas is described using the XML Schema language and Schematron.

Requirements for **one standardization target type** are considered:

data instances

i.e. XML documents that encode groundwater data. As data *producing* applications should generate conformant data instances, the requirements and tests described in this specification effectively also apply to that target.

Conformance with this specification shall be checked using all the relevant tests specified in Annex A (normative) of this document. The framework, concepts, and methodology for testing, and the criteria to be achieved to claim conformance are specified in ISO 19105: Geographic information — Conformance and Testing. In order to conform to this OGCTM encoding specification, a standardization target shall implement the core conformance class, and choose to implement any one of the other conformance classes (i.e. extensions).

All requirements-classes and conformance-classes described in this document are owned by the standard(s) identified.

2.2 Use of vocabularies

Controlled vocabularies, also known as code-lists, are used in data exchange to identify particular concepts or terms, and sometimes relationships between them. For example, an organization may define a controlled vocabulary for all observed phenomena, such as water quality parameters, that are to be exchanged between parties. Some of these definitions may be related by hierarchies or through other relationships such as equivalence.

GroundWaterML2.1 does not define a set of vocabularies for groundwater data exchange in this version. It is envisaged that specific communities will develop local vocabularies for data exchange within the community. Future work within the Hydrology Domain Working Group could address standardized controlled vocabularies for the groundwater domain. Such vocabularies require a governance structure that allows changes to be made as definitions evolve, possibly using the OGC definition namespace

(http://www.opengis.net/def/groundwaterml/2.1/), which is governed by the OGC Naming Authority (OGC-NA). The OGC-NA is responsible for processing requests to change or add new definitions to this namespace. The procedures for the OGC-NA are

outlined in OGC document 09-046 (OGC-NA – Procedures) and the structure of URIs is outlined in OGC 09-048 (OGC-NA – Name type specification – definitions).

2.3 Groundwater data

Groundwater data conforming to this specification are encoded in GML-conformant XML documents, for this version of GWML2. It is anticipated that future versions or extensions will develop additional encodings such as JSON or RDF. The standard MIME-type and sub-type for GML data should be used to indicate the encoding choice as specified in *MIME Media Types for GML*, namely

application/gml+xml.

3. References

The following normative documents contain provisions that, through reference in this text, constitute provisions of this document. For dated references, subsequent amendments to, or revisions of, any of these publications do not apply. For undated references, the latest edition of the normative document referred to applies.

OGC 06-121r9, OGC® Web Services Common Standard

ISO 19103:2005 – Conceptual Schema Language

ISO 8601- Data elements and interchange formats – Information interchange – Representation of dates and times

OGC 10-004r3 Abstract Specification Topic 20 – Observations and Measurements (aka ISO 19156:2011)

OGC 08-015r2 Abstract Specification Topic 2 – Spatial Referencing by Coordinates (aka ISO 19111:2007)

OGC 07-011 Abstract Specification Topic 6 – Schema for Coverage geometry and functions (aka ISO 19123:2005)

OGC 01-011 Abstract Specification Topic 11 – Geographic information — Metadata (aka ISO 19115:2003)

OGC 07-036 Geography Markup Language (aka ISO 19136:2007)

OGC 10-004r1Observations and Measurements v2.0 http://www.opengis.net/doc/AS/Topic20 (also published as ISO/DIS 19156:2010, Geographic information — Observations and Measurements)

OGC 10-025r1 OGC Observations and Measurements - XML Implementation v2.0 http://www.opengis.net/doc/IS/OMXML/2.0

OGC 08-094r1 SWE Common Data Model Encoding Standard v2.0 http://www.opengeospatial.org/standards/swecommon

Schematron: ISO/IEC 19757-3, Information technology — Document Schema Definition Languages (DSDL) — Part 3: Rule-based validation — Schematron http://standards.iso.org/ittf/PubliclyAvailableStandards/c040833_ISO_IEC_19757-3 2006(E).zip

OGC 08-131r3 The Specification Model — A Standard for Modular specifications http://www.opengis.net/doc/POL/SPEC

Unified Code for Units of Measure (UCUM) – Version 1.8, July 2009

Unified Modeling Language (UML). Version 2.3. May 2010.

Extensible Markup Language (XML) – Version 1.0 (Fourth Edition), August 2006

XML Schema – Version 1.0 (Second Edition), October 2004

4. Terms and Definitions

This document uses the terms defined in Sub-clause 5.3 of [OGC 06-121r8], which is based on the ISO/IEC Directives, Part 2, Rules for the structure and drafting of International Standards. In particular, the word "shall" (not "must") is the verb form used to indicate a requirement to be strictly followed to conform to this standard.

For the purposes of this document, the following additional terms and definitions apply.

4.1

coverage

Feature that acts as a function to return values from its range for any direct position within its spatial, temporal or spatiotemporal domain.

[ISO 19123:2005, definition 4.17]

4.2

domain feature

Feature of a type defined within a particular application domain.

NOTE: This may be contrasted with observations and sampling features, which are features of types defined for cross-domain purposes.

[ISO 19156, definition 4.4]

4.3

element <XML>

Basic information item of an XML document containing child elements, attributes and character data.

NOTE: From the XML Information Set — each XML document contains one or more elements, the boundaries of which are either delimited by start-tags and end-tags, or, for empty elements, by an empty-element tag. Each element has a type, identified by name, sometimes called its 'generic identifier' (GI), and may have a set of attribute specifications. Each attribute specification has a name and a value.

[ISO 19136:2007]

4.4

feature

Abstraction of a real-world phenomena.

[ISO 19101:2002, definition 4.11]

4.5

GML application schema

Application schema written in XML Schema in accordance with the rules specified in ISO 19136:2007.

[ISO 19136:2007]

4.6

GML document

XML document with a root element that is one of the elements AbstractFeature, Dictionary or TopoComplex, specified in the GML schema or any element of a substitution group of any of these elements.

[ISO 19136:2007]

4.7

GML schema

Schema components in the XML namespace —http://www.opengis.net/gml/3.2ll as specified in ISO 19136:2007.

[ISO 19136:2007]

4.8

measurement

Set of operations having the objective of determining the value of a quantity.

[ISO/TS 19101-2:2008, definition 4.20]

4.9

observation

Act of observing a property.

NOTE: The goal of an observation may be to measure or otherwise determine the value of a property.

[ISO 19156:2011 definition 4.10]

4.10

observation procedure

Method, algorithm or instrument, or system which may be used in making an observation.

[ISO19156, definition 4.11]

4.11

observation result

Estimate of the value of a property determined through a known procedure.

[ISO 19156:2011]

4.12

property < General Feature Model>

Facet or attribute of an object referenced by a name.

EXAMPLE: Abby's car has the color red, where "color red" is a property of the car instance.

4.13

sampled feature

The real-world domain feature of interest, such as a groundwater body, aquifer, river, lake, or sea, which is observed.

[ISO 19156:2011]

4.14

sampling feature

Feature, such as a station, transect, section or specimen, which is involved in making observations of a domain feature.

NOTE: A sampling feature is purely an artefact of the observational strategy, and has no significance independent of the observational campaign.

[ISO 19156:2011, definition 4.16]

4.15

schema <XML Schema>

XML document containing a collection of schema component definitions and declarations within the same target namespace.

Example Schema components of W3C XML Schema are types, elements, attributes, groups, etc.

NOTE: The W3C XML Schema provides an XML interchange format for schema information. A single schema document provides descriptions of components associated with a single XML namespace, but several documents may describe components in the same schema, i.e. the same target namespace.

[ISO 19136:2007]

4.16

sensor

Type of observation procedure that provides the estimated value of an observed property at its output.

Note: A sensor uses a combination of physical, chemical or biological means in order to estimate the underlying observed property. At the end of the measuring chain electronic devices often produce signals to be processed.

[OGC SWE Common 2.0, definition 4.5.]

5. Conventions

5.1 Requirements class

Each normative statement (requirement or recommendation) in this specification is a member of a requirements class. Each requirements class is described in a discrete clause or sub-clause, and summarized using the following template:

Requirements class	/req/{classM}
Target type	[artefact or technology type]
Dependency	[identifier for another requirements class]
Requirement	/req/{classM}/{reqN}
Recommendation	/req/{classM}/{recO}
Requirement	/req/{classM}/{reqP}

Requirement	[repeat as necessary]
/Recommendation	

All requirements in a class must be satisfied. Hence, the requirements class is the unit of re-use and dependency, and the value of a dependency requirement is another requirements class. All requirements in a dependency must also be satisfied by a conforming implementation. A requirements class may consist only of dependencies and introduce no new requirements.

5.2 Requirement

All requirements are normative, and each requirement is presented using the following template:

/req/[classM]/[reqN]	[Normative statement]	

where /req/[classM]/[reqN] identifies the requirement or recommendation. The use of this layout convention allows the normative provisions of this specification to be easily located by implementers.

5.3 Conformance class

Conformance to this specification is possible at a number of levels, specified by conformance classes (Annex A). Each conformance class is summarized using the following template:

Conformance class	/conf/{classM}
Dependency	[identifier for another conformance class]
Requirements	/req/{classA}
Tests	[reference to clause(s) containing tests]

All tests in a class must be passed. Each conformance class tests conformance to a set of requirements packaged in a requirements class.

W3C Schema (XSD) and ISO Schematron (SCH) files are considered as part of this specification, although available online only, due to concerns about document size. Many requirements are expressed in a single XSD or SCH file although tests are listed individually in the conformance annex (one test for XSD and one test for SCH).

Schematron files explicitly specify which requirements are being tested in the title of the Schematron pattern.

5.4 Identifiers

Each requirements class, requirement and recommendation is identified by a URI. The identifier supports cross-referencing of class membership, dependencies, and links from each conformance test to the requirements tested. In this specification identifiers are expressed as partial URIs or paths, which can be appended to a base URI that identifies the specification as a whole in order to construct a complete URI for identification in an external context.

The URI for each requirements class has the form

http://www.opengis.net/spec/groundwaterml/2.1/req/[classM].

The URI for each requirement or recommendation has the form

http://www.opengis.net/spec/groundwaterml/2.1/req/[classM]/[reqN].

The URI for each conformance class has the form

http://www.opengis.net/spec/groundwaterml/2.1/conf/[classM].

The URI for each conformance test has the form

http://www.opengis.net/spec/groundwaterml/2.1/conf/[classM]/[testN].

5.5 External package abbreviations

Concepts from schemas defined in some other International Standards are designated with names that start with alpha codes as follow:

GF	ISO 19109:2005 General Feature Model
GFI	ISO 19156:2011 General Feature Model Instances
TM	ISO 19108:2002 Temporal Schema, Temporal Objects

MD ISO 19115 Metadata

CV ISO 19123:2005 Schema for Coverage Geometry and Functions

OM ISO 19156:2011 Observations and Measurements

DQ ISO 19157:201X Data Quality

WML2 OGC® WaterML 2.0: Part 1- Timeseries

GW GroundwaterML 2.1

5.6 Abbreviated terms

In this document the following abbreviations and acronyms are used or introduced:

API Application Program Interface

GeoSciML3.2 GeoScience Mark-up Language version 3.2

GML OGC Geography Mark-up Language

GWML2 Groundwater Markup Language version 2.1 (this specification)

GWML2-Main UML Logical Model of the primary GroundWaterML2

elements (namespace http://www.opengis.net/gwml-main/2.1)

GWML2-Flow UML Logical Model of the elements required to capture

groundwater flow (namespace http://www.opengis.net/gwml-

flow/2.1)

GWML2-Constituent UML Logical Model of the groundwater fluid body

constituents and their relationships (namespace http://www.opengis.net/gwml-constituent/2.1)

GWML2-Well UML Logical Model of the features and properties associated

with water well (namespace http://www.opengis.net/gwml-

well/2.1)

GWML2-WellConstruction UML Logical Model of the well drilling and construction

details (namespace http://www.opengis.net/gwml-

wellconstruction/2.1)

GWML2-AquiferTest UML Logical Model of the features and properties associated

with aquifer test (namespace http://www.opengis.net/gwml-

aguifertest/2.1)

ISO International Organization for Standardization

NACSN North American Commission on Stratigraphic Nomenclature

NADM North American Geological Data Model

OGC Open Geospatial Consortium

O&M OGC Observations and Measurements Conceptual Model

OMXML Observations and Measurements XML Implementation

SensorML Sensor Model Language

SOS Sensor Observation Service

SWE Sensor Web Enablement

UML Unified Modeling Language

UTC Coordinated Universal Time

URI Universal Resource Identifier

URL Universal Resource Locator

WML2 WaterML 2.0 – Part 1

XML Extensible Markup Language

XSD W3C XML Schema Definition Language

5.7 UML notation

The diagrams that appear in this specification, including the GWML2 Conceptual and Logical schemas, are presented using the Unified Modeling Language (UML), in compliance with ISO/IEC 19505-2.

Note: Within the GWML2 conceptual and logical diagrams, the following color scheme is used to identify packages, except where noted (i.e. Figure 16). This is just for information purposes.

Amber: GWML2 defined within this specification

Green and Purple: from GeoSciML

Blue: from O&M

5.8 Finding requirements and recommendations

This specification is identified as http://www.opengis.net/spec/groundwaterml/2.1. For clarity, each normative statement in this specification is in one and only one place and defined within a requirements class table and identified with a URI, whose root is the specification URI. In this specification, all requirements are associated to tests in the abstract test suite in Annex A. using the URL of the requirement as the reference

identifier. Recommendations are not tested but are assigned URLs and are identified using the 'Recommendation' label in the associated requirements table.

Requirements classes are separated into their own clauses, named, and specified according to inheritance (direct dependencies). The Conformance test classes in the test suite are similarly named to establish an explicit and mnemonic link between requirements classes and conformance test classes.

6. Background

6.1 Technical Basis

This specification builds on a number of standards for encoding XML data, including:

OMXML (OGC 10-025r1)
sweCommon (OGC 08-094r1)
GML ISO 19136:2007 (OGC 07-036)
ISO 19139 (Metadata)
W3C XSD

This specification also builds on existing schema, primarily Observations & Measurements (OMXML) and GeoSciML 3.2. It accomplishes this by (a) extending these schemas with groundwater specializations, (b) referring to a class in these schema in order to type a named property, or (c) using a class from the schemas as one of the two participants in a binary relationship.

6.2 Overview of Observations & Measurements

ISO19156 – Observations and Measurements is a generic GML schema for observations. As shown in Figure 1, it defines an observation as "...an act associated with a discrete time instant or period through which a number, term or other symbol is assigned to a phenomenon. It involves application of a specified procedure, such as a sensor, instrument, algorithm or process chain. The procedure may be applied in-situ, remotely, or ex-situ with respect to the sampling location. The result of an observation is an estimate of the value of a property of some feature."

6.3 Sampling features

Sampling features in O&M are defined as a "feature, such as a station, transect, section or specimen, which is involved in making observations concerning a domain feature." Sampling features in the groundwater domain are features along which, or upon, observations are made. The most relevant are water wells and boreholes, which effectively host observations along staged intervals; a collection of these intervals and their observations constitutes a log.

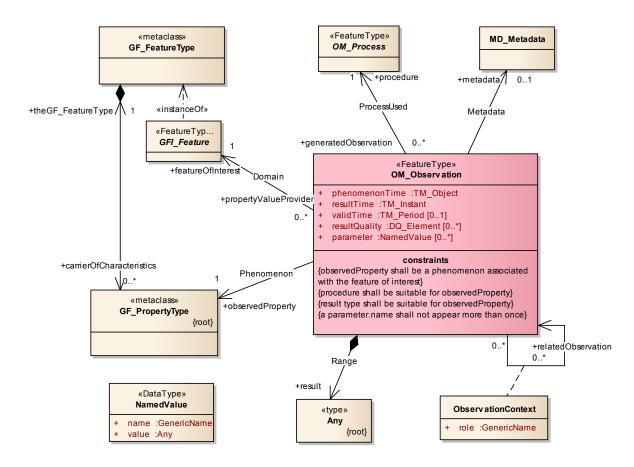


Figure 1: Observation in O&M.

6.4 Overview of GeoSciML 3.2

GeoSciML is a GML schema for core geological entities including geological units, structures, and earth materials. It is particularly relevant to GWML2 because bodies of rock serve as containers for subsurface water bodies. Such rock bodies possess variable hydrogeologic properties according to their material composition and topological organization. Thus, geological units and earth materials are the key GeoSciML entities required by GWML2.

GeoSciML defines a geological unit as "a body of material in the Earth whose complete and precise extent is inferred to exist (NADM GeologicUnit, Stratigraphic unit in sense of NACSN or International Stratigraphic Code), or a classifier used to characterize parts of the Earth (e.g. lithologic map unit like 'granitic rock' or 'alluvial deposit', surficial units like 'till' or 'old alluvium')."

GeoSciML defines an earth material as "naturally occurring substance in the Earth" and intuitively refers to various types of rocks such as sandstone, granite, and gneiss.

7. Conceptual Model

The GWML2 conceptual model is designed to be technology-neutral, and focused on the semantics of the groundwater domain. It consists of five components, as well as related properties and other entities: hydrogeological units, fluid bodies, voids, fluid flow, and wells. Conceptually, these entities form a simple template for a subsurface water container: the fluid container (a unit or its materials), the fluid itself (fluid body), the spaces in the container occupied by the fluid (void), the flow of fluid within and between containers and their spaces (flow), and the natural and artificial artifacts used to withdraw, inject, or monitor fluid with respect to a container (wells, springs, monitoring sites).

Well construction details are excluded from the conceptual model, but are included in the logical model for two reasons: (1) thematic, inasmuch as well construction was considered on the periphery of groundwater science, but important to resource management, and (2) practical, as it is sufficiently modeled in GWML1 and could thus be directly imported with few changes. This eliminates the need for its re-conceptualization in the GWML2 conceptual model, thereby keeping it parsimonious.

7.1 Hydrogeological Units

These are distinct volumes of earth material that serve as containers for subsurface fluids. The boundaries of a unit are typically discriminated from those of another unit using properties related to the potential or actual ability to contain or move water. The properties can be geological or hydraulic, and typically include influences from the surrounding hydrological environment. More specifically, the conceptual model delineates two types of hydrogeological units, with slightly different orientations: aquifer-related units have boundaries delimited by the hydrogeological properties of the rock body, while groundwater basins have boundaries delimited by distinct flow regimes. Aquifer-related units are subdivided into aquifer systems, which are collections of aquifers, confining beds, and other aquifer systems. Confining beds are units that impede water flow to surrounding units, and supersede notions such as aquitards, aquicludes, and aquifuges, which are not included herein, as it is difficult to differentiate these in practice.

Several significant properties are typically attributed to hydrogeological units, such as porosity, permeability, and conductivity, but these and others are modeled more accurately here as occurring necessarily concurrent with (dependent on) voids or fluid bodies. For example, porosity, in its various forms, requires both the presence of a unit (container) and its voids, as it is typically defined as the proportion of void volume to total unit volume (i.e. volume of solid material plus voids). Likewise, properties such as hydraulic conductivity and yield require the presence of units and fluid bodies, as they are concerned with the rate of movement of a fluid through a unit. Note that permeability and hydraulic conductivity are differentiated here: permeability refers to intrinsic permeability, which measures the ability of a unit to host fluid flow, independent of fluid properties and based solely on the connectivity and size of voids, whereas hydraulic conductivity additionally considers fluid properties.

Likewise, management areas are also relational entities in the sense that they are typically necessarily linked with a unit (or system) and possibly a fluid body. Management areas are earth bodies identified for groundwater management purposes and their boundaries can be delineated by social factors, such as policy or regulation, in addition to physical factors related to hydrogeology or hydrology.

7.2 Fluid Bodies

These are distinct bodies of fluid (liquid or gas) that fill the voids in hydrogeological units. Fluid bodies are made of biologic (e.g. organisms), chemical (e.g. solutes), or material constituents (e.g. sediment). While it is expected that the major constituent of a fluid body will be water, the conceptual model allows for other types of major constituents such as petroleum. Minor constituents are not necessarily fluids, but can be gases, liquids, or solids, and are included in the fluid body in various forms of mixture, such as solution, suspension, emulsion, and precipitates. Fluid bodies can also have other fluid bodies as parts, such as plumes or gas bubbles. Surfaces can be identified on a fluid body, such as a water table, piezometric or potentiometric surface, and some such surfaces can contain divides, which are lines projected to the fluid surface denoting divergence in the direction of flow systems.

7.3 Voids

Voids are the spaces inside a unit (e.g. aquifer) or its material (e.g. the sandstone material of an aquifer), and might contain fluid bodies. Voids are differentiated from porosity, in that porosity is a ratio of void volume to total volume of unit plus voids, while voids are the spaces themselves. It is important to conceptually differentiate voids from units and their containers, in order to represent, for example, the volume of fractures, caves, or pores in a particular unit or portion thereof.

7.4 Flow

Groundwater flow denotes the process by which a fluid enters or exits a container (unit) or its voids, or flows within them. Flow **between** one container or void and another is named *InterFlow*, and flow **within** a container or void is named *IntraFlow*. Recharge is the flow into a groundwater container or void, and discharge is flow out of a groundwater container or void. The reciprocal source or destination entity can be any appropriate container or void such as a river, lake, pipe, dam, canyon, flood plain, etc. A flow system is then a collection of flows ordered in a sequence from recharge to discharge, such that the flow segments of the system make up a connected flow path from source to destination. A water budget is a measure of the balance of recharge and discharge valid for a specific time and relative to a specific groundwater feature, such as a basin, aquifer, management area, or well.

7.5 Wells

Well-related entities include water wells, springs, and monitoring sites. Water wells are man-made constructions for monitoring, withdrawing, or injecting water from/into a hydrogeological unit, while springs are features where water discharges to the surface naturally. Both wells and springs possess important links to the hydrogeological environment, including their host units and materials, as well as the intersecting fluid

body. Monitoring sites are locations where devices are placed to measure various properties of significance to hydrogeology, such as water level, flow rate, water temperature, or chemical composition, or to take samples. As such, monitoring sites are roles played by other features, for example, water wells or springs.

7.6 Conceptual Model Specification

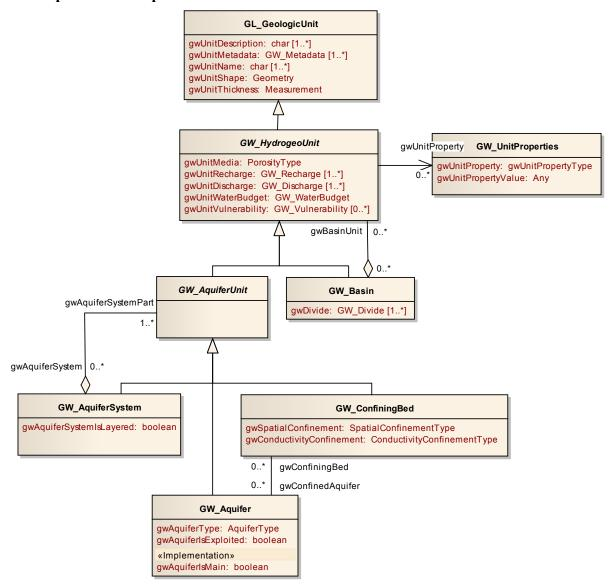


Figure 2: GWML2 CM - Hydrogeological Unit.

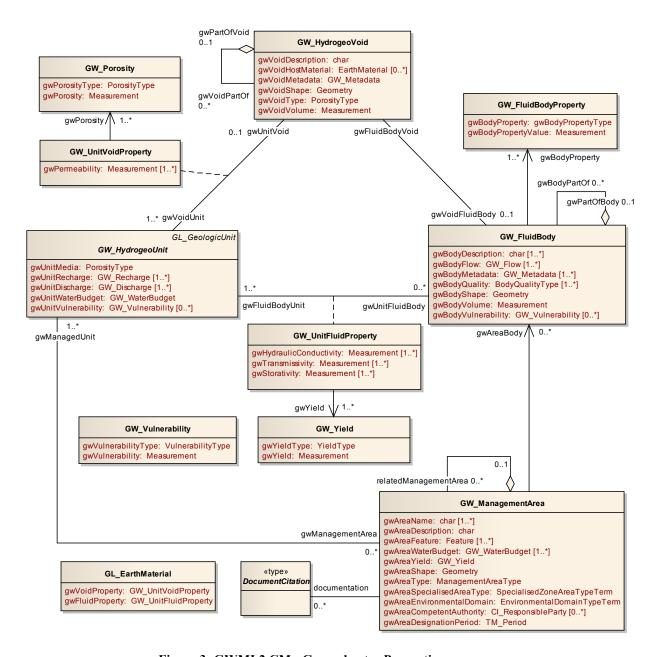


Figure 3: GWML2 CM - Groundwater Properties.

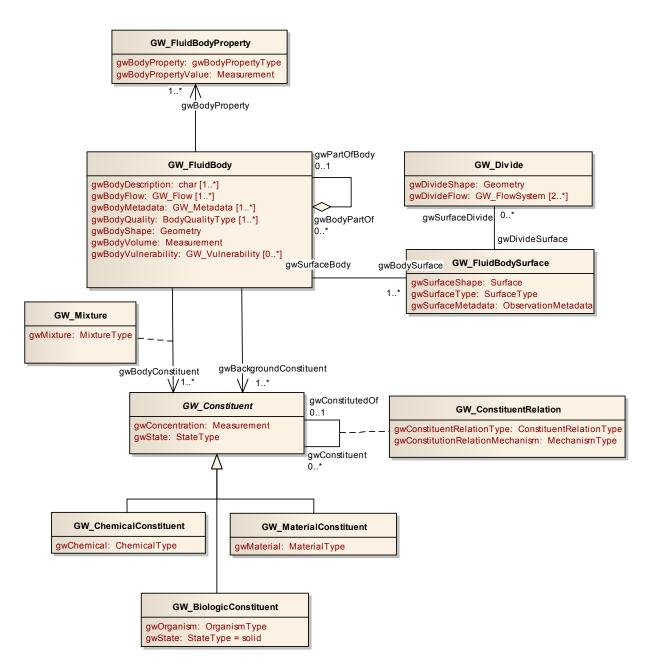


Figure 4: GWML2 CM - Fluid Body.

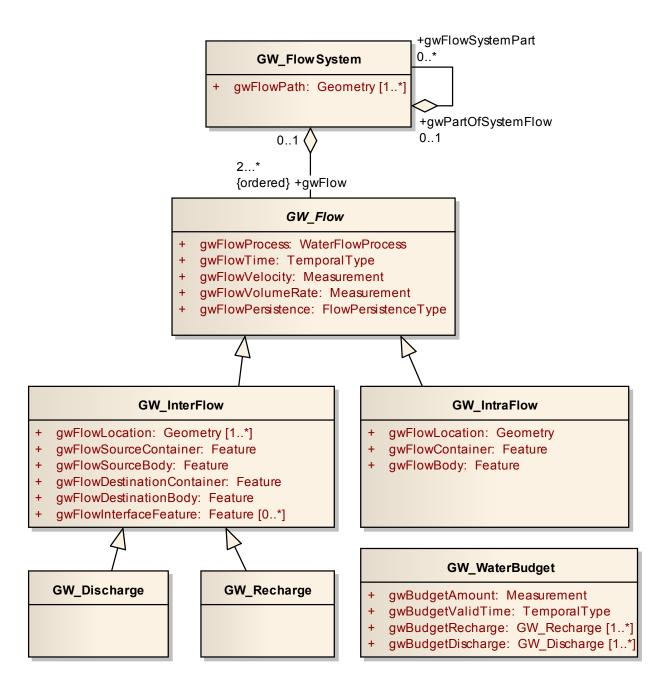


Figure 5: GWML2 CM - Groundwater Flow.

GW_MonitoringSite

gwSiteName: char [0..*]
gwSiteLocation: Geometry

gwSiteReferenceElevation: Elevation [1..*]

gwSiteType: SiteType gwMonitoringHost: Feature

GW Well

gwWellName: char [0..*] gwWellLocation: Geometry

gwWellReferenceElevation: Elevation [1..*] gwWellContributionZone: Geometry gwWellGeology: GeologyLog [0..*] gwWellUnit: GW_HydrogeoUnit [1..*] gwWellBody: GW_FluidBody [0..*] gwWellPurpose: WellPurposeType [1..*]

gwWellStatus: WellStatusType gwWellWaterUse: WellWaterUseType [1..*] gwWellTotalLength: Measurement

gwWellConstructedDepth: Measurement [0..1] gwWellStaticWaterDepth: Measurement

gwWellYield: GW_Yield

gwWellConstruction: WellConstruction gwWellLicence: GW_Licence [0..*]

GW_Licence

gwLicenceID: CharacterString gwPurpose: CharacterString

gwAssociatedGWVolume: QuantityRange

gwTimePeriod: TimeRange

GW_Spring

gwSpringName: CharacterString [0..*]

gwSpringLocation: Geometry

gwSpringReferenceElevation: Elevation [1..*]

gwSpringType: SpringType

gwSpringCauseType: SpringCauseType gwSpringPersistence: SpringPersistenceType gwSpringGeology: GL_Feature [0..*] gwSpringUnit: GW_HydrogeoUnit [1..*] gwSpringBody: GW_FluidBody [0..*]

gwSpringConstruction: SpringConstruction [0..1]

gwSpringLicence: GW_Licence [0..*]

Elevation

elevation: Geometry

elevationAccuracy: PositionalAccuracyTye

 $elevation Measurement Method: \ Elevation Measurement Method Type$

elevationType: elevationTypeTerm

Figure 6: GWML2 CM - Wells.

7.6.1 DocumentCitation

The class DocumentCitation is abstract, and has no attributes, operations or associations. It serves as a placeholder for legislative and reference documentation for a management area. Legislative documentation refers to the legal instrument or document that required the establishment of the management area. Reference documentation might describe the environmental objectives and measures that are to be undertaken in the management area to protect the environment (a reference to a management or action plan), licensing information, and associated maps.

The 'Legislation References' and 'DocumentCitation' classes from the INSPIRE Generic Conceptual Model are possible candidates for DocumentCitation.

Relation	Source	Target	Description
Association	Entity: GW_ManagementArea Role:	Entity: DocumentCitation Role: documentation	Relates legislative and reference documentation to a management area.

7.6.2 Elevation

Elevation of a feature in reference to a datum.

Attribute	Type and Multiplicity	Definition
elevation	Geometry	Numeric value, coordinate reference system (CRS), and unit of measure (UoM) for the elevation.
elevationAccuracy	PositionalAccuracyType	Description of the accuracy of the elevation measurement.
elevationMeasure mentMethod	ElevationMeasurement MethodType	Method used to measure the elevation, e.g. GPS, Survey, DEM, etc.
elevationType	elevationTypeTerm	Type of reference elevation, defined as a feature, e.g. Top of Casing, Ground, etc.

7.6.3 GL EarthMaterial

Earth materials are substances, e.g. sandstone or granite, that constitute physical bodies, e.g. hydrogeological units. This class enables various hydrogeological properties to be attributed to a specific occurrence of a material, e.g. the sandstone of a specific aquifer.

Attribute	Type and Multiplicity	Definition
gwVoidProperty	GW_UnitVoidProperty	The porosity or permeability of a particular earth material that hosts a void.
gwFluidProperty	GW_UnitFluidProperty	The hydraulic conductivity, transmissivity, or storativity of an earth material.

7.6.4 GL GeologicUnit

From GeoSciML:

Conceptually, may represent a body of material in the Earth whose complete and precise extent is inferred to exist (NADM GeologicUnit, Stratigraphic unit in sense of NACSN or International Stratigraphic Code), or a classifier used to characterize parts of the Earth (e.g. lithologic map unit like 'granitic rock' or 'alluvial deposit', surficial units like 'till' or 'old alluvium').

Attribute	Type and Multiplicity	Definition
gwUnitDescription	char [1*]	Description of the unit.
gwUnitMetadata	GW_Metadata [1*]	Metadata for the unit .
gwUnitName	char [1*]	Name of the unit (common local name or formal name).
gwUnitShape	Geometry	The geometry of the unit.
gwUnitThickness	Measurement	Typical thickness of the unit.

Relation	Source	Target	Description
Generalization	Entity: GW_HydrogeoUnit Role:	Entity: GL_GeologicUnit Role:	A hydrogeological unit is a type of geological unit.

7.6.5 GW Aquifer

A body of earth material that contains / potentially contains / potentially contained sufficient saturated permeable material to yield significant quantities of water to wells and springs (after Lohman, 1972).

Attribute	Type and Multiplicity	Definition
gwAquiferType	AquiferType	Water in an Aquifer is, or is not, under pressure. Based on that, several aquifer types can be distinguished: unconfined, confined, artesian, subartesian, or aquitard (after INSPIRE, 2013).
gwAquiferIsExploi ted	boolean	Denotes whether groundwater from the hydrogeological unit is being exploited by wells or other intakes (after INSPIRE, 2013).
gwAquiferIsMain	boolean	Denotes whether the unit is primary in an Aquifer System (after INSPIRE, 2013).

Relation	Source	Target	Description
Association	Entity: GW_Aquifer Role: gwConfinedAquifer	Entity: GW_ConfiningBed Role: gwConfiningBed	Relates an aquifer and its confining beds.
Generalization	Entity: GW_Aquifer Role:	Entity: GW_AquiferUnit Role:	An aquifer is a type of aquifer-related unit.

7.6.6 GW_AquiferSystem

Aquifer system - a body of permeable and poorly permeable material that functions regionally as a water-yielding unit; it comprises two or more permeable beds separated at least locally by confining beds that impede groundwater movement but do not greatly affect the regional hydraulic continuity of the system; includes both saturated and unsaturated parts of permeable material (after ASCE, 1987).

Attribute	Type and Multiplicity	Definition
gwAquiferSystemIs Layered	boolean	True if this aquifer / system is a layered system. (after INSPIRE, 2013).

Relation	Source	Target	Description
Generalization	Entity: GW_AquiferSystem Role:	Entity: GW_AquiferUnit Role:	An aquifer system is a type of aquifer-related unit.
Association	Entity: GW_AquiferSystem Role: gwAquiferSystem	Entity: GW_AquiferUnit Role: gwAquiferSystemPart	Relates an aquifer system with its parts, which can be other systems, aquifers or confining beds.

7.6.7 GW_AquiferUnit

Denotes aquifer-related hydrogeological units: aquifer systems, aquifers, or confining beds.

Relation	Source	Target	Description
Generalization	Entity: GW_AquiferUnit Role:	Entity: GW_HydrogeoUnit Role:	An aquifer unit is a type of hydrogeological unit.
Generalization	Entity: GW_AquiferSystem Role:	Entity: GW_AquiferUnit Role:	An aquifer system is a type of aquifer-related unit.
Association	Entity: GW_AquiferSystem Role: gwAquiferSystem	Entity: GW_AquiferUnit Role: gwAquiferSystemPart	Relates an aquifer system with its parts, which can be other systems, aquifers or confining beds.
Generalization	Entity: GW_ConfiningBed	Entity: GW_AquiferUnit	A confining bed is a type of aquifer-related unit.

Relation	Source	Target	Description
	Role:	Role:	
Generalization	Entity: GW_Aquifer Role:	Entity: GW_AquiferUnit Role:	An aquifer is a type of aquifer-related unit.

7.6.8 GW_Basin

A large hydrogeologically defined body of ground typically consisting of hydraulically connected hydrogeological units, whose waters are flowing to a common or multiple outlets, and which is delimited by a groundwater divide.

Attribute	Type and Multiplicity	Definition
gwDivide	GW_Divide [1*]	"Line on a water table or piezometric surface on either side of which the groundwater flow diverges" (IGH0556).

Relation	Source	Target	Description
Generalization	Entity: GW_Basin Role:	Entity: GW_HydrogeoUnit Role:	A basin is a type of hydrogeological unit.
Aggregation	Entity: GW_Basin Role:	Entity: GW_HydrogeoUnit Role: gwBasinUnit	Relates hydrogeological units and the basins that contain them, in full or part.

7.6.9 GW BiologicConstituent

Characterization of the biological composition of the fluid body, both natural and manmade.

Attribute	Type and Multiplicity	Definition
gwOrganism	OrganismType	Biological species.
gwState	StateType solid	Organisms are always solids.

Relation	Source	Target	Description
Generalization	Entity: GW_BiologicConstituen t Role:	Entity: GW_Constituent Role:	A biologic constituent is a type of fluid body constituent. There are 3 types of fluid body constituents: chemical (e.g. arsenic), biologic (e.g. organisms), and material (e.g. sediment).

7.6.10 GW_ChemicalConstituent

Characterization of the chemical composition of the fluid body, both natural and manmade.

Attribute	Type and Multiplicity	Definition
gwChemical	ChemicalType	Chemical component type, e.g. arsenic.

Relation	Source	Target	Description
Generalization	Entity: GW_ChemicalConstitue nt Role:	Entity: GW_Constituent Role:	A chemical constituent is a type of fluid body constituent. The 3 types of fluid body constituent are: chemical (e.g. arsenic), biologic (e.g. organisms), and material (e.g. sediment).

7.6.11 GW_ConfiningBed

A layer of rock having very low porosity and in consequence hydraulic conductivity that hampers the movement of water into and out of an aquifer (Heath, 1983).

Attribute	Type and Multiplicity	Definition
gwSpatialConfine ment	SpatialConfinementType	Degree of spatial confinement (typically: "Unconfined-Confined", "Partially Confined").
gwConductivityCo nfinement	ConductivityConfinemen tType	Degree of hydraulic confinement (e.g. aquiclude).

Relation	Source	Target	Description
Association	Entity: GW_Aquifer Role: gwConfinedAquifer	Entity: GW_ConfiningBed Role: gwConfiningBed	Relates an aquifer and its confining beds.
Generalization	Entity:	Entity:	A confining bed is a
	GW_ConfiningBed Role:	GW_AquiferUnit Role:	type of aquifer-related unit.

7.6.12 GW_Constituent

General (abstract) entity denoting a material, chemical or biological constituent of a fluid body.

Attribute	Type and Multiplicity	Definition
gwConcentration	Measurement	The concentration (with uom) of the constituent in the fluid body.
gwState	StateType	The physical state of the constituent, i.e. solid, liquid, or gas.

Relation	Source	Target	Description
Association	Entity: GW_FluidBody Role:	Entity: GW_Constituent Role: gwBackgroundConstitu	Relates a fluid body to typical background constituent values for that body.

Relation	Source	Target	Description
		ent	
AssociationClass	Entity: GW_Constituent Role: gwConstituent	Entity: GW_Constituent Role: gwConstitutedOf	A general binary relation between constituents, in which the relation type can be specified in addition to the causal mechanism that caused the relationship.
Generalization	Entity: GW_BiologicConstituen t Role:	Entity: GW_Constituent Role:	A biologic constituent is a type of fluid body constituent. There are 3 types of fluid body constituents: chemical (e.g. arsenic), biologic (e.g. organisms), and material (e.g. sediment).
Generalization	Entity: GW_ChemicalConstitue nt Role:	Entity: GW_Constituent Role:	A chemical constituent is a type of fluid body constituent. There are 3 types of fluid body constituents: chemical (e.g. arsenic), biologic (e.g. organisms), and material (e.g. sediment).
Generalization	Entity: GW_MaterialConstituen t Role:	Entity: GW_Constituent Role:	A material constituent is a type of fluid body constituent. There are 3 types of fluid body constituents: chemical (e.g. arsenic), biologic (e.g. organisms), and material (e.g. sediment).
AssociationClass	Entity: GW_FluidBody	Entity: GW_Constituent	Relates a fluid body to its chemical, biologic, or material

Relation	Source	Target	Description
	Role:	Role: gwBodyConstituent	constituents, and specifies the nature of the mixture of the constituent within the body, e.g. solution, suspension.

7.6.13 GW_ConstituentRelation

Relation between fluid body components, typically caused by a specific mechanism, e.g. coating (from adsorption), constitution (from chemical bonding forming a new material), aggregation (from physical bonding, e.g. pressure), containment (from absorption, digestion).

Attribute	Type and Multiplicity	Definition
gwConstituentRela tionType	ConstituentRelationType	Specific type of relation between fluid body components, e.g. coating, constitution, aggregation, containment.
gwConstitutionRel ationMechanism	MechanismType	Mechanisms by which materials (of various states) come into a relationship, e.g. sorption, precipitation, digestion, excretion, etc.

7.6.14 GW Discharge

An outflow of fluid from a container such as an aquifer, watershed, pipe.

Relation	Source	Target	Description
Generalization	Entity: GW_Discharge		Discharge is a type of interflow in which fluid
	Role:	Role:	exits a feature.

7.6.15 GW Divide

"A line on a water table or piezometric surface, on either side of which the groundwater flow diverges" (IGH0556).

Attribute	Type and Multiplicity	Definition
gwDivideShape	Geometry	Shape / position of the divide (line, plane or point) intersecting a fluid body surface.

Attribute	Type and Multiplicity	Definition
gwDivideFlow	GW_FlowSystem [2*]	Flow system on each side of the divide.

Relation	Source	Target	Description
Association	Entity: GW_Divide Role: gwSurfaceDivide	Entity: GW_FluidBodySurface Role: gwDivideSurface	Relates a fluid body surface to a line on e.g. a water table or piezometric surface, on either side of which the groundwater flow diverges.

7.6.16 **GW_Flow**

Process by which the fluid enters or exits a hydrogeological unit or a void, or flows within a unit or a void. Can flow from/to other natural or man-made features such as rivers, filtration stations, etc.

Attribute	Type and Multiplicity	Definition
gwFlowProcess	WaterFlowProcess	The process causing the flow, e.g. evapotranspiration, evaporation, transpiration, runoff, baseflow, pumping, infiltration, injection, etc.
gwFlowTime	TemporalType	Refers to the duration, instant or interval of the flow (actual time, not observation time). E.g. "yearly", "summer", "2009" or "2009-2011".
gwFlowVelocity	Measurement	Measure of water volume per unit of time.
gwFlowVolumeRat e	Measurement	Measure of water quantity per time period with uom.
gwFlowPersistenc e	FlowPersistenceType	The regularity of flow occurrence, e.g. ephemeral, intermittent, perennial, seasonal. After http://inspire.ec.europa.eu/codeList/WaterPersist enceValue/ (INSPIRE, 2013).

Relation	Source	Target	Description

Relation	Source	Target	Description
Generalization	Entity: GW_InterFlow Role:	Entity: GW_Flow Role:	An interflow is a type of directed flow
	Note.	noie.	between two features, e.g. flow between two units.
Generalization	Entity: GW_IntraFlow	Entity: GW_Flow	An intraflow is a type of flow within a single
	Role:	Role:	feature, e.g. flow within a unit.
Aggregation	Entity: GW_FlowSystem	Entity: GW_Flow	Relates a flow system to the individual flows
	Role:	Role: gwFlow	that comprise the system. Flows are atomic entities that cannot have parts, but which form parts of flow systems.

7.6.17 GW_FlowSystem

Flow path from recharge to discharge location, through hydrogeological units. It is related to a fluid body, and consists of a collection or aggregation of at least two specific flows, as well as possibly other flow systems.

Attribute	Type and Multiplicity	Definition
gwFlowPath	Geometry [1*]	The path of flow of a fluid through a container.

Relation	Source	Target	Description
Association	Entity: GW_FlowSystem Role: gwFlowSystemPart	Entity: GW_FlowSystem Role: gwPartOfSystemFlow	Relates a flow system part to a flow system whole.
Aggregation	Entity: GW_FlowSystem	Entity: GW_Flow	Relates a flow system

Relation	Source	Target	Description
	Role:	Role: gwFlow	to the individual flows that comprise the system. Flows are atomic entities that cannot have parts, but which form parts of flow systems.

7.6.18 GW_FluidBody

A distinct body of some fluid (liquid, gas) that fills the voids of a container such as an aquifer, system of aquifers, water well, etc. In hydrogeology this body is usually constituted by groundwater, but the model allows for other types of fillers e.g. petroleum.

Attribute	Type and Multiplicity	Definition
gwBodyDescriptio n	char [1*]	General description of the fluid body
gwBodyFlow	GW_Flow [1*]	Flows associated with the fluid body.
gwBodyMetadata	GW_Metadata [1*]	Metadata about the fluid body.
gwBodyQuality	BodyQualityType [1*]	Categorical assessment of quality of the fluid body as a whole: e.g. saline, brackish, fresh, turbide, sulfurous, mixed, 1000-3000mg/l tds, etc. A normative quality description is an assessment based upon some guideline edited by a government or a quality standard.
gwBodyShape	Geometry	Shape and position of the fluid body.
gwBodyVolume	Measurement	Description of the volume/quantity of a fluid present in a container at a certain time.
gwBodyVulnerabil ity	GW_Vulnerability [0*]	The susceptibility of the fluid body to specific threats such as surface contamination, etc.

Relation	Source	Target	Description
Association	Entity:	Entity: GW_FluidBody	Relates a void and a fluid body contained by

Relation	Source	Target	Description
	GW_HydrogeoVoid Role: gwFluidBodyVoid	Role: gwVoidFluidBody	the void. Each void contains at most one fluid body, which can have multiple parts that could be disconnected. Likewise, each fluid body is contained by a single void, which could be an aggregation of disconnected void parts.
Association	Entity: GW_ManagementArea Role:	Entity: GW_FluidBody Role: gwAreaBody	Relates a management area to the fluid bodies contained within the area. As with units, the spatial boundaries of management areas do not necessarily coincide with the spatial boundaries of fluid bodies.
Association	Entity: GW_FluidBodySurface Role: gwBodySurface	Entity: GW_FluidBody Role: gwSurfaceBody	Relates a fluid body to a surface hosted by the body, e.g. the top of the water table.
Aggregation	Entity: GW_FluidBody Role: gwPartOfBody	Entity: GW_FluidBody Role: gwBodyPartOf	Relates a fluid body part to a fluid body whole.
AssociationClass	Entity: GW_HydrogeoUnit Role: gwFluidBodyUnit	Entity: GW_FluidBody Role: gwUnitFluidBody	Relates hydrogeological units and the fluid bodies contained by the units.
Association	Entity: GW_FluidBody Role:	Entity: GW_FluidBodyPropert y	Relates a fluid body to additional properties such as age, temperature, density, viscosity, turbidity,

Relation	Source	Target	Description
		Role: gwBodyProperty	color, hardness, acidity, etc.
Association	Entity: GW_FluidBody Role:	Entity: GW_Constituent Role: gwBackgroundConstituent	Relates a fluid body to typical background constituent values for that body.
AssociationClass	Entity: GW_FluidBody Role:	Entity: GW_Constituent Role: gwBodyConstituent	Relates a fluid body to its chemical, biologic, or material constituents, and specifies the nature of the mixture of the constituent within the body, e.g. solution, suspension.

7.6.19 GW_FluidBodyProperty

Additional properties that characterize a fluid body. Can include synoptic values for the whole body or location-specific observations such as age, temperature, density, viscosity, turbidity, color, hardness, acidity, etc.

Attribute	Type and Multiplicity	Definition
gwBodyProperty	gwBodyPropertyType	Type of fluid body property, e.g. age, temperature, density, viscosity, turbidity, color, hardness, acidity, etc.
gwBodyPropertyV alue	Measurement	Value of the fluid body property (with uom).

Relation	Source	Target	Description
Association	Entity: GW_FluidBody Role:	Entity: GW_FluidBodyPropert	Relates a fluid body to additional properties such as age,
		<i>y</i>	temperature, density,

Relation	Source	Target	Description
		Role: gwBodyProperty	viscosity, turbidity, color, hardness, acidity, etc.

7.6.20 GW_FluidBodySurface

A surface on a fluid body within a local or regional area, e.g. piezometric, potentiometric, water table, salt wedge, etc.

Attribute	Type and Multiplicity	Definition
gwSurfaceShape	Surface	Geometry / position of the surface.
gwSurfaceType	SurfaceType	Type of fluid body surface, e.g. piezometric, potentiometric, water table, salt wedge, etc.
gwSurfaceMetadat a	ObservationMetadata	Date, time, method, etc., of the observation or calculation of the surface.

Relation	Source	Target	Description
Association	Entity: GW_Divide Role: gwSurfaceDivide	Entity: GW_FluidBodySurface Role: gwDivideSurface	Relates a fluid body surface to a line on e.g. a water table or piezometric surface, on either side of which the groundwater flow diverges.
Association	Entity: GW_FluidBodySurface Role: gwBodySurface	Entity: GW_FluidBody Role: gwSurfaceBody	Relates a fluid body to a surface hosted by the body, e.g. the top of the water table.

7.6.21 GW_HydrogeoUnit

Any soil or rock unit or zone that by virtue of its hydraulic properties has a distinct influence on the storage or movement of groundwater (after ANS, 1980).

Attribute	Type and Multiplicity	Definition
gwUnitMedia	PorosityType	Type of material or, by proximity, type of voids (e.g. granular, fracture, karstic, or mixed).
gwUnitRecharge	GW_Recharge [1*]	Volumetric flow rate of water that enters an hydrogeologic unit, at potentially multiple locations.
gwUnitDischarge	GW_Discharge [1*]	Volumetric flow rate of water that goes out of an hydrogeologic unit, at potentially multiple locations.
gwUnitWaterBudg et	GW_WaterBudget	Sum of water input and output of a hydrogeologic unit, at a particular point in time, with a description of inflows and outflows.
gwUnitVulnerabili ty	GW_Vulnerability [0*]	The susceptibility of the aquifer to specific threats such as various physical events (earthquakes), human processes (depletion), etc.

Relation	Source	Target	Description
Generalization	Entity: GW_Basin Role:	Entity: GW_HydrogeoUnit Role:	A basin is a type of hydrogeological unit.
Generalization	Entity: GW_AquiferUnit Role:	Entity: GW_HydrogeoUnit Role:	An aquifer unit is a type of hydrogeological unit.
Generalization	Entity: GW_HydrogeoUnit Role:	Entity: GL_GeologicUnit Role:	A hydrogeological unit is a type of geological unit.
AssociationClass	Entity: GW_HydrogeoUnit	Entity: GW_HydrogeoVoid	Relates hydrogeological units with a void hosted by

Relation	Source	Target	Description
	Role: gwVoidUnit	Role: gwUnitVoid	the units. A unit hosts one void, which can be an aggregation of multiple voids potentially spatially disconnected. Voids in turn can be hosted by many units, particularly when units are arranged in whole-part relations, such that a void hosted by a part is also hosted by any associated whole, e.g. a void is hosted by both an aquifer and a related aquifer system, or a member and a related formation.
Association	Entity: GW_HydrogeoUnit Role:	Entity: GW_UnitProperties Role: gwUnitProperty	Relates a hydrogeological unit to possibly many additional properties.
Aggregation	Entity: GW_Basin Role:	Entity: GW_HydrogeoUnit Role: gwBasinUnit	Relates hydrogeological units and the basins that contain them, in full or part.
AssociationClass	Entity: GW_HydrogeoUnit Role: gwFluidBodyUnit	Entity: GW_FluidBody Role: gwUnitFluidBody	Relates hydrogeological unts and the fluid bodies contained by the units.
Association	Entity: GW_ManagementArea Role:	Entity: GW_HydrogeoUnit Role: gwManagedUnit	Relates a management area to the hydrogeological units contained within it. Because the spatial

Relation	Source	Target	Description
	gwManagementArea		boundaries of management areas can be determined by human concerns, e.g. regulatory, these boundaries do not necessarily align with the spatial boundaries of units, which are determined by physical criteria.

7.6.22 GW HydrogeoVoid

Voids represent the spaces inside (hosted by) a unit or its material. E.g. the pores in an aquifer, or in the sandstone of an aquifer. Voids can contain fluid bodies. Voids are differentiated from 'porosity' in that porosity is the proportion of void volume to total volume, while voids are the spaces themselves. Voids are required in GWML2, for example, to capture the volume of fractures in an aquifer.

Attribute	Type and Multiplicity	Definition
gwVoidDescriptio n	char	General description of the void
gwVoidHostMateri al	EarthMaterial [0*]	The material that hosts the void, if specified. Note voids can be hosted by a unit (an aquifer) or its material (e.g. sandstone).
gwVoidMetadata	GW_Metadata	Metadata for the void.
gwVoidShape	Geometry	Shape and position of the void.
gwVoidType	PorosityType	Type of void e.g. fractured, intergranular, etc.
gwVoidVolume	Measurement	Volume of the void.

Relation	Source	Target	Description
Association	Entity: GW HydrogeoVoid	Entity: GW_FluidBody	Relates a void and a fluid body contained by
	_ , 0	Role:	the void. Each void
	Role: gwFluidBodyVoid	gwVoidFluidBody	contains at most one fluid body, which can

Relation	Source	Target	Description
			have multiple parts that could be disconnected. Likewise, each fluid body is contained by a single void, which could also be an aggregation of disconnected void parts.
AssociationClass	Entity: GW_HydrogeoUnit Role: gwVoidUnit	Entity: GW_HydrogeoVoid Role: gwUnitVoid	Relates hydrogeological units with a void hosted by the units. A unit hosts one void, which can be an aggregation of multiple voids potentially spatially disconnected. Voids in turn can be hosted by many units, particularly when units are arranged in whole-part relations, such that a void hosted by a part is also hosted by any associated whole, e.g. a void is hosted by both an aquifer and a related aquifer system, or a member and a related formation.
Aggregation	Entity: GW_HydrogeoVoid Role: gwPartOfVoid	Entity: GW_HydrogeoVoid Role: gwVoidPartOf	Relates a void part to a void whole.

7.6.23 GW_InterFlow

Fluid flow between features through an interface, exiting one feature and entering another. Features into which fluid is flowing are usually units, voids, or fluid bodies, but

can be natural surface water features such as rivers or lakes, or even man-made features such as dams or canals. Likewise for features where water is exiting.

Attribute	Type and Multiplicity	Definition
gwFlowLocation	Geometry [1*]	The location at which water is being transferred from one feature into another.
gwFlowSourceCon tainer	Feature	The feature from which water is flowing.
gwFlowSourceBod y	Feature	The fluid body from which water is flowing.
gwFlowDestinatio nContainer	Feature	The feature into which water is flowing.
gwFlowDestinatio nBody	Feature	The fluid body into which water is flowing.
gwFlowInterfaceF eature	Feature [0*]	The feature that denotes the interface between, for example, the groundwater and surface, such as a well, spring, seep, etc., or between two aquifers.

Relation	Source	Target	Description
Generalization	Entity: GW_InterFlow Role:	Entity: GW_Flow Role:	An interflow is a type of directed flow between two features, e.g. flow between two units.
Generalization	Entity: GW_Recharge Role:	Entity: GW_InterFlow Role:	Recharge is a type of interflow in which fluid enters a feature.
Generalization	Entity: GW_Discharge Role:	Entity: GW_InterFlow Role:	Discharge is a type of interflow in which fluid exits a feature.

7.6.24 GW IntraFlow

Fluid flow within a feature such as a unit, void, gw body, or even a man-made feature such as a conduit of some kind.

Attribute	Type and Multiplicity	Definition
gwFlowLocation	Geometry	The location where a fluid is flowing within a feature.
gwFlowContainer	Feature	The feature in which the fluid is flowing. Typically a unit, void, or gw body, but can also be a man made feature such as some conduit.
gwFlowBody	Feature	The fluid body that is flowing.

Relation	Source	Target	Description
Generalization	Entity: GW_IntraFlow	Entity: GW_Flow	An intraflow is a type of flow within a single
	Role:	Role:	feature, e.g. flow in a unit.

7.6.25 GW Licence

Licence relating to the drilling of a well, the extraction of groundwater, etc.

Attribute	Type and Multiplicity	Definition
gwLicenceID	CharacterString	Licence ID, e.g. a number.
gwPurpose	CharacterString	Role of the licence.
gwAssociatedGWV olume	QuantityRange	Fluid volume associated with the licence.
gwTimePeriod	TimeRange	The period of time for which the licence is valid.

7.6.26 GW ManagementArea

The GW_ManagementArea represents an area of ground identified for management purposes. The area can be delineated by human factors such as policy or regulation concerns, as well as by domain concerns (in this case hydrogeological or hydrological). The spatial boundaries of a management area do not necessarily align exactly with

associated hydrogeological feature boundaries. GW_ManagementArea has the potential to provide a pattern for a more generic OGC 'trans-domain' feature management class. GW_ManagementArea is equivalent to InspireAM:ManagementRestrictionOrRegulationZone.

Attribute	Type and Multiplicity	Definition
gwAreaName	char [1*]	Name of the management area.
gwAreaDescriptio n	char	General description of the management area.
gwAreaFeature	Feature [1*]	Other features that are associated with the management area (watershed, ecological zones, etc) that are not hydrogeological units.
gwAreaWaterBudg et	GW_WaterBudget [1*]	Water budget associated with the management area.
gwAreaYield	GW_Yield	Yield associated with the management area.
gwAreaShape	Geometry	Geometric shape and position of management area.
gwAreaType	ManagementAreaType	General classification of the management area (e.g. restricted use zone, irrigation area, consumption area, etc.)
gwAreaSpecialised AreaType	SpecialisedZoneAreaTyp eTerm	Additional classification value which further specialises the gwAreaType.
gwAreaEnvironme ntalDomain	EnvironmentalDomainT ypeTerm	Classification of the environment domain(s) for which, through the establishment of the management area, certain environmental objectives are to be reached.
gwAreaCompetent Authority	CI_ResponsibleParty [0*]	Description of the organization(s) responsible for managing, restricting or regulating measures or activities within the management area.
gwAreaDesignatio nPeriod	TM_Period	Time period specifying when the management area was legally designated or became effective in the real world

Relation	Source	Target	Description

Relation	Source	Target	Description
Association	Entity: GW_ManagementArea Role:	Entity: DocumentCitation Role: documentation	Relates legislative and reference documentation to a management area.
Association	Entity: GW_ManagementArea Role:	Entity: GW_FluidBody Role: gwAreaBody	Relates a management area to the fluid bodies contained within the area. As with units, the spatial boundaries of management areas do not necessarily coincide with the spatial boundaries of fluid bodies.
Association	Entity: GW_ManagementArea Role:	Entity: GW_ManagementArea Role: relatedManagementAre a	Relates a management area part to a management area whole.
Association	Entity: GW_ManagementArea Role: gwManagementArea	Entity: GW_HydrogeoUnit Role: gwManagedUnit	Relates a management area to the hydrogeological units contained within it. Because the spatial boundaries of management areas can be determined by human concerns, e.g. regulatory, these boundaries do not necessarily align with the spatial boundaries of units, which are determined by physical criteria.

7.6.27 GW_MaterialConstituent

Suspended or colloidal material in a fluid body, e.g., sediment.

Attribute	Type and Multiplicity	Definition
gwMaterial	MaterialType	Name of the suspended or colloid material in the fluid body, e.g. a lithology or mineral name.

Relation	Source	Target	Description
Generalization	Entity: GW_MaterialConstituen t Role:	Entity: GW_Constituent Role:	A material constituent is a type of fluid body constituent. There are 3 types of fluid body constituents: chemical (e.g. arsenic), biologic (e.g. organisms), and material (e.g. sediment).

7.6.28 GW_Mixture

The nature of the inclusion of the constituent in the fluid body, e.g. suspension, emulsion, etc.

Attribute	Type and Multiplicity	Definition
gwMixture	MixtureType	The manner in which a constituent is within a fluid body, e.g. solution, suspension, emulsion, precipitate, colloidal.

7.6.29 GW_MonitoringSite

Site of observation related to groundwater.

Attribute	Type and Multiplicity	Definition
gwSiteName	char [0*]	Name (or identifier) of the monitoring site.
gwSiteLocation	Geometry	Spatial location of the site.
gwSiteReferenceEl evation	Elevation [1*]	Reference elevation for all observations at the site, e.g. ground elevation, casing elevation. This can differ from the host feature elevation, or be more specific.

Attribute	Type and Multiplicity	Definition
gwSiteType	SiteType	Type of monitoring site, e.g. well, gauging station, etc.
gwMonitoringHost	Feature	The feature hosting the site, e.g. a well, spring, lake or stream.

7.6.30 GW_Porosity

Measure of the proportion of the volume occupied by specific voids over the total volume of material including the voids. Voids are differentiated from 'porosity' in that porosity is a proportion, while voids are the spaces themselves. Types of porosity include: primary, secondary, dual, specific, effective, granular, fractured, karstic, etc.

Attribute	Type and Multiplicity	Definition
gwPorosityType	PorosityType	Type of porosity (primary, secondary, dual, specific, effective, granular, fractured, karstic, etc.)
gwPorosity	Measurement	Measure of the proportion of the volume occupied by specific voids over the total volume of material including the voids.

Relation	Source	Target	Description
Association	Entity: GW_UnitVoidProperty Role:	Entity: GW_Porosity Role: gwPorosity	Relates possibly many types of porosity values to a unit and related void combination.

7.6.31 GW_Recharge

Fluid added to an aquifer by various means such as precipitation, injection, etc.

Relation	Source	Target	Description
Generalization	Entity: GW_Recharge	_	Recharge is a type of interflow in which fluid
	Role:	Role:	enters a feature.

7.6.32 GW_Spring

Any natural feature where groundwater flows to the surface of the earth.

Attribute	Type and Multiplicity	Definition	
gwSpringName	CharacterString [0*]	Name or ID of the spring.	
gwSpringLocation	Geometry	Geometry / position of the spring.	
gwSpringReferenc eElevation	Elevation [1*]	Reference elevation for all observations at the site, e.g. ground elevation, casing elevation.	
gwSpringType	SpringType	Type of spring e.g. mineral, thermal, saline, etc.	
gwSpringCauseTy pe	SpringCauseType	The cause of the spring e.g. artesian, geyser, perched, etc.	
gwSpringPersisten ce	SpringPersistenceType	The periodicity of the spring e.g. ephemeral, perennial, intermittent, seasonal, etc.	
gwSpringGeology	GL_Feature [0*]	Related geology features.	
gwSpringUnit	GW_HydrogeoUnit [1*]	The hydrogeological unit(s) hosting the spring.	
gwSpringBody	GW_FluidBody [0*]	The fluid body being depleted by the spring.	
gwSpringConstruc tion	SpringConstruction [01]	Spring construction details, if any.	
gwSpringLicence	GW_Licence [0*]	Any licence relating to the spring.	

7.6.33 GW_UnitFluidProperty

A measured or calculated physical or hydraulic property that can be inherent in either an aquifer or its material, and some fluid body, e.g. hydraulic conductivity, transmissivity, storativity, permeability, porosity.

Attribute	Type and Multiplicity	Definition
gwHydraulicCond uctivity	Measurement [1*]	Hydraulic conductivity measures how easily a fluid can move through the voids in a material.
gwTransmissivity	Measurement [1*]	The rate of groundwater flow laterally through an aquifer, determined by hydraulic conductivity and container thickness.

Attribute	Type and Multiplicity	Definition
gwStorativity	Measurement [1*]	Storativity is the volume of water released from storage per unit decline in hydraulic head in the aquifer, per unit area of the aquifer.

Relation	Source	Target	Description
Association	Entity: GW_UnitFluidProperty Role:	Entity: GW_Yield Role: gwYield	Relates possibly many types of yield values to a unit and fluid body combination.

7.6.34 GW_UnitProperties

Additional properties of an aquifer not included in the model.

Attribute	Type and Multiplicity	Definition
gwUnitProperty	gwUnitPropertyType	The type of hydrogeological unit property, e.g. average well depth.
gwUnitPropertyVa lue	Any	The value of the hydrogeological unit property.

Relation	Source	Target	Description
Association	Entity: GW_HydrogeoUnit Role:	Entity: GW_UnitProperties Role: gwUnitProperty	Relates a hydrogeological unit to possibly many additional properties.

7.6.35 GW_UnitVoidProperty

Properties inherent in the relation between a hydrogeological unit and a void: includes the proportion of voids to the unit (porosity) or to the connectivity / size of void openings (intrinsic permeability).

Attribute	Type and Multiplicity	Definition
gwPermeability	Measurement [1*]	Refers to intrinsic permeability: a measure of a material's ability to allow fluid flow that is independent of fluid properties, and based on connectivity of pores and size of their openings. This is not hydraulic conductivity.

Relation	Source	Target	Description
Association	Entity: GW_UnitVoidProperty Role:	Entity: GW_Porosity Role: gwPorosity	Relates possibly many types of porosity values to a unit and related void combination.

7.6.36 GW_Vulnerability

The susceptibility of a feature to specific threats such as various physical events (earthquakes), human processes (depletion), etc.

Attribute	Type and Multiplicity	Definition
gwVulnerabilityTy pe	VulnerabilityType	The type of vulnerability.
gwVulnerability	Measurement	A quantitative estimate of the susceptibility to contamination, e.g. a DRASTIC value. Should be accompanied by metadata about the method of calculation.

7.6.37 GW_WaterBudget

An accounting of the water input and output of a hydrogeological unit, at a particular point in time, with a description of inflows and outflows.

Attribute	Type and Multiplicity	Definition
gwBudgetAmount	Measurement	Final quantity (sum) of the budget. If recharge = discharge, the sum is 0.
gwBudgetValidTim e	TemporalType	Valid time of this budget (e.g., 2010).

Attribute	Type and Multiplicity	Definition
gwBudgetRecharg e	GW_Recharge [1*]	Recharge (inflows) considered by the budget.
gwBudgetDischarg e	GW_Discharge [1*]	Discharge (outflows) considered in the budget.

7.6.38 **GW_Well**

A shaft or hole sunk, dug or drilled into the Earth to observe, extract or inject water (after IGH1397).

Attribute	Type and Multiplicity	Definition		
gwWellName	char [0*]	Name or ID of the well.		
gwWellLocation	Geometry	Surface location of the well.		
gwWellReferenceE levation	Elevation [1*]	Reference elevation for all observations at the site, e.g. ground elevation, casing elevation.		
gwWellContributio nZone	Geometry	The area or volume surrounding a pumping we or other discharge site that encompasses all are and features that supply groundwater to the we or discharge site.		
gwWellGeology	GeologyLog [0*]	Related borehole, including lithology log.		
gwWellUnit	GW_HydrogeoUnit [1*]	The aquifers or confining beds intersecting the well.		
gwWellBody	GW_FluidBody [0*]	The fluid body occupying the well.		
gwWellPurpose	WellPurposeType [1*]	Purpose of well, e.g. extraction, injection, observation, dewatering, cathodic protection, decontamination, disposal, FlowingShot, Geotechnical, Mineral, MonitoringlevelHead, MonitoringQuality, Oil, OilExploratory, Seismic, WaterExploratory, etc.		
gwWellStatus	WellStatusType	Status of the well, Can be new, unfinished, reconditioned, deepened, not in use, standby, unknown, abandoned dry, abandoned insufficient, abandoned quality. (gwml1)		
gwWellWaterUse	WellWaterUseType	E.g. Agricultural, Domestic, Industrial,		

Attribute	Type and Multiplicity	Definition
	[1*]	Recreation.
gwWellTotalLengt h	Measurement	Total length of the well from reference elevation.
gwWellConstructe dDepth	Measurement [01]	Constructed depth of the well.
gwWellStaticWater Depth	Measurement	Depth of the fluid body (e.g. piezometric level).
gwWellYield	GW_Yield	Estimated or calculated yield from a well.
gwWellConstructio n	WellConstruction	Construction details for a well.
gwWellLicence	GW_Licence [0*]	Licence relating to the drilling of the well or to the extraction of groundwater.

7.6.39 **GW_Yield**

Yield is the rate of fluid withdrawal associated with a unit, well, etc., expressed as m³. There are several types of yield, that can be considered: specific yield, sustainable yield, safe yield, aquifer yield, etc.

Attribute	Type and Multiplicity	Definition
gwYieldType	YieldType	Type of aquifer yields: e.g. specific yield, safe yield, etc.
gwYield	Measurement	Measurement of the yield in units of volume per unit of time.

Relation	Source	Target	Description
Association	Entity: GW_UnitFluidProperty Role:	Entity: GW_Yield Role: gwYield	Relates possibly many types of yield values to a unit and fluid body combination.

8. Logical Model

The logical model differs from the conceptual model through the introduction of technology-specific artifacts from the OGC General Reference Model and derived schemas. These include additions such as classes, relations, properties, constraints, and usage principles. Another difference is the incorporation of the well construction package from GWML1.

The logical model is not a syntactical encoding, but is an OGC-compliant schema that is syntax-neutral. Syntactical encodings are derived from the logical model, such as the reference GML encoding described herein.

The addition of OGC constructs to the conceptual model amounts to the integration of several OGC-compliant GML schemas, primarily GeoSciML 3.2 and Observations & Measurements, but also MD_Metadata and others. These are adapted using the following strategies.

- (1) HydrogeologicalUnit in GWML2 specializes GeologicUnit from GeoSciML, recognizing that in its most basic sense a hydrogeological unit is a body of rock (a geological unit) exhibiting some hydrogeological properties including possibly fluid storage and transfer.
- (2) Water wells and boreholes specialize O&M:SF_SamplingCurve, which allows them to have a shape described by 3D points at the start and end of each segment along the well or borehole. Wells and boreholes differ by purpose and use: boreholes are physical engineering artifacts consisting of a hole and potentially materials fitted inside the hole for some human use, and wells are constructions for the extraction or injection of water from/into the ground, and have specific hydrogeological properties such as water yield and intended use. As a consequence, well and associated borehole lengths can differ for the same well. A well can be seen as a specific role played by a borehole.
- (3) Property values are assigned datatypes from O&M: numeric properties are assigned the OM_Measurement datatype, and properties that can be either numeric or categorical are assigned the Observation datatype. Two factors compel these choices: method metadata can be added to each value to describe determination of the value, and each property can be further soft-typed for greater precision. An example of the latter is the porosity property, which in practical situations could refer to any of a wide range of porosity types such as effective porosity, primary porosity, or secondary porosity.
- (4) Fluid body constituent values are modeled as observations: for example, a chemical analysis of a groundwater sample might be represented in the following way:

Each measured value is the result of an observation.							
The observedProperty would be e.g. "As_Concentration"							
The	featureOfInterest	would	be	an	instance	of	e.g
GW_0	ChemicalConstituent	with Chen	nicalTy	peTer	m = "As" an	d gwS	tate =
"solid	??						

This approach is quite flexible: it allows for different mixture types (e.g. suspension, solution, emulsion), states (i.e. liquid, solid, gas), and measurement types (e.g. concentration) for a constituent type (e.g. "As").

- (5) Aquifer Tests are completely modelled using O&M, except for the single signature class GW_AquiferTest. This class is a property-less extension of O&M Sampling Feature. The logical model for Aquifer Test is thus the O&M logical model, as illustrated further in Figure 16. Time series generated by aquifer tests are represented using WaterML 2.0 (OGC 10-125r4).
- (6) DocumentCitation is replaced by Any type (i.e. the 'documentation' role is assigned a datatype of Any), in order to satisfy the original intention of the DocumentCitation class of enabling re-use of relevant classes from other schemas. This allows, for example, use of classes such as GW_Licence, MD_Metadata, INSPIRE's DocumentCitation or LegislativeReferences for documentation.

The logical model is organized into six application schema packages, as mentioned in Section 1:

- (1) GWML2-Main: core items, e.g. aquifers, their pores, fluid bodies, management areas.
- (2) GWML2-Constituent: the biologic, chemical, and material elements of a fluid body.
- (3) GWML2-Flow: fluid flow within and between containers, and water budgets.
- (4) GWML2-Well: water wells, springs, and monitoring sites.
- (5) GWML2-WellConstruction: the components used to construct a borehole or well.
- (6) GWML2-AquiferTest: aspects associated with an aquifer test.

Because most of the differences between the logical and conceptual models can be inferred directly from the logical model UML diagrams, all diagrams are included below. Complete class descriptions are subsequently included only for additions to the conceptual model, mainly borehole construction elements and geology logs.

8.1 Logical Model Specification

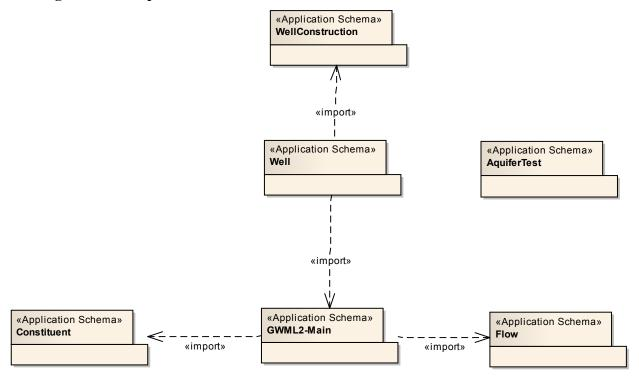


Figure 7: GWML2 LM - Package Dependencies (Internal).

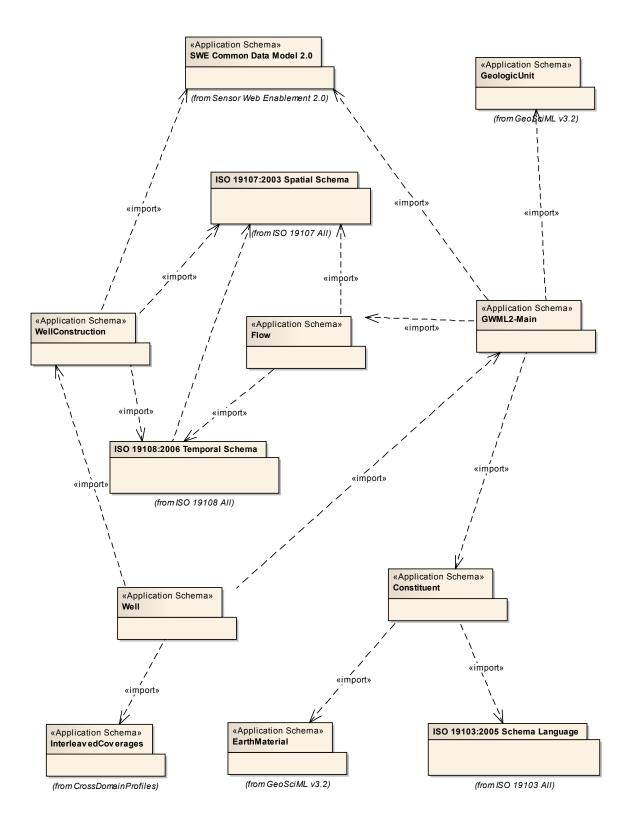


Figure 8: GWML2 LM - Package Dependencies (External -- indirect dependencies not shown).

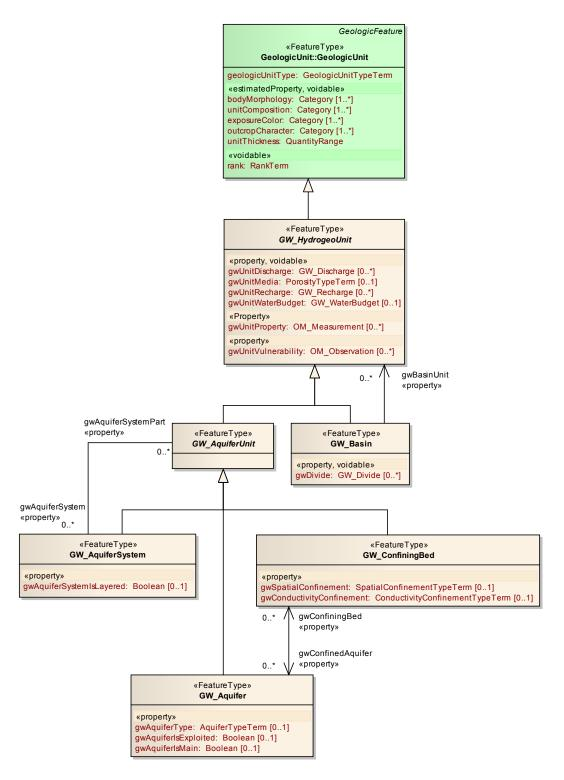


Figure 9: GWML2 LM - Hydrogeological Unit.

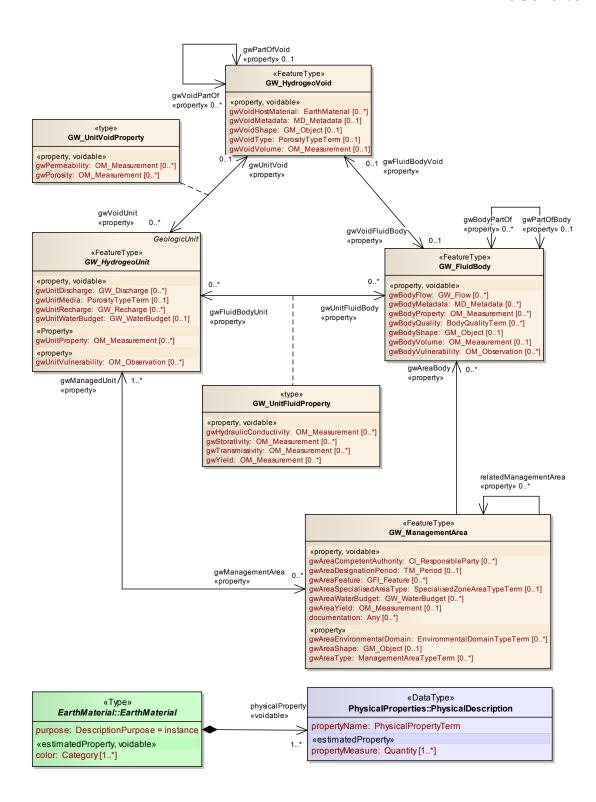


Figure 10: GWML2 LM - Groundwater Properties.

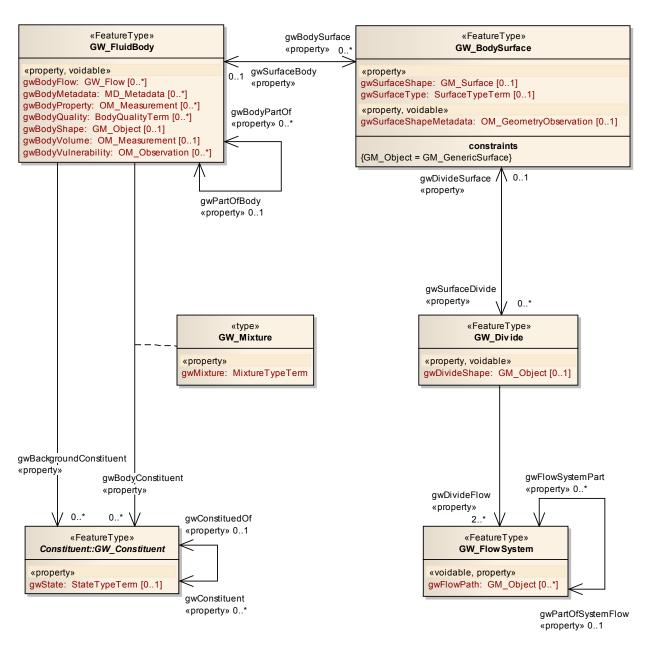


Figure 11: GWML2 LM - Fluid Body.

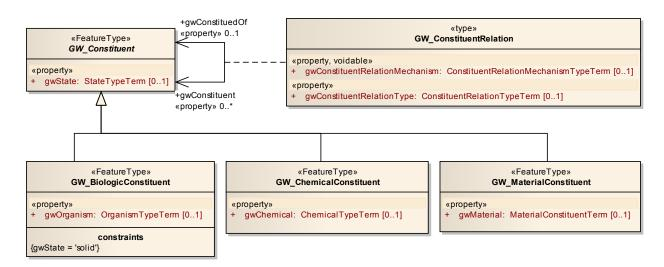


Figure 12: GWML2 LM - GroundWaterML2-Constituent.

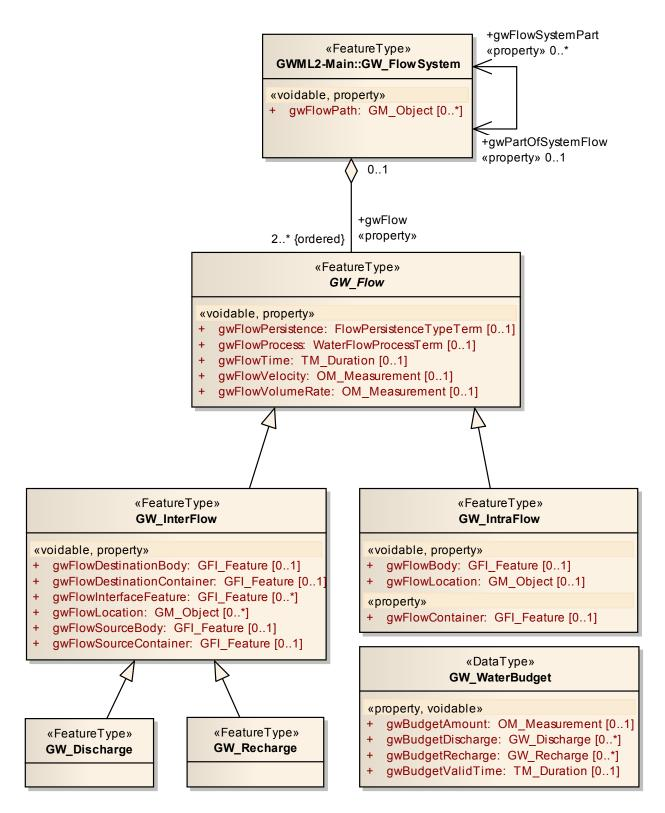


Figure 13: GWML2 LM - Groundwater Flow.

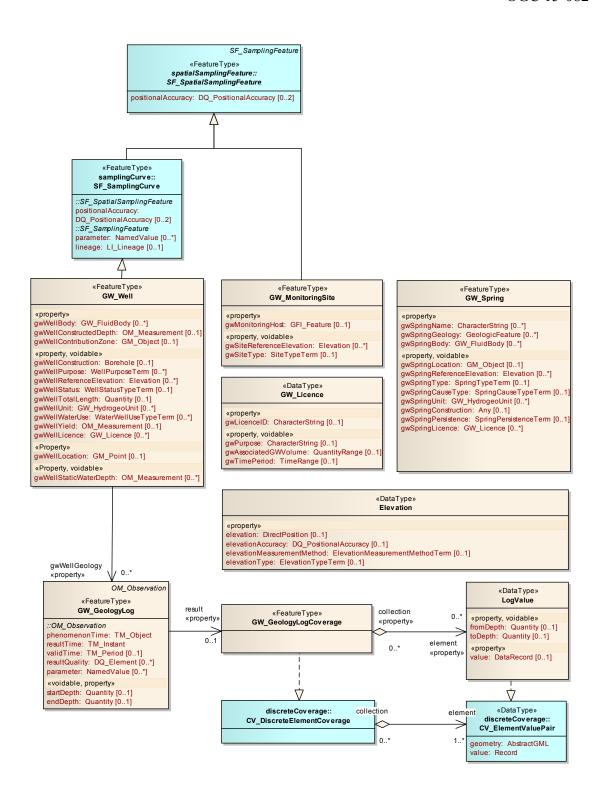


Figure 14: GWML2 LM - Well.

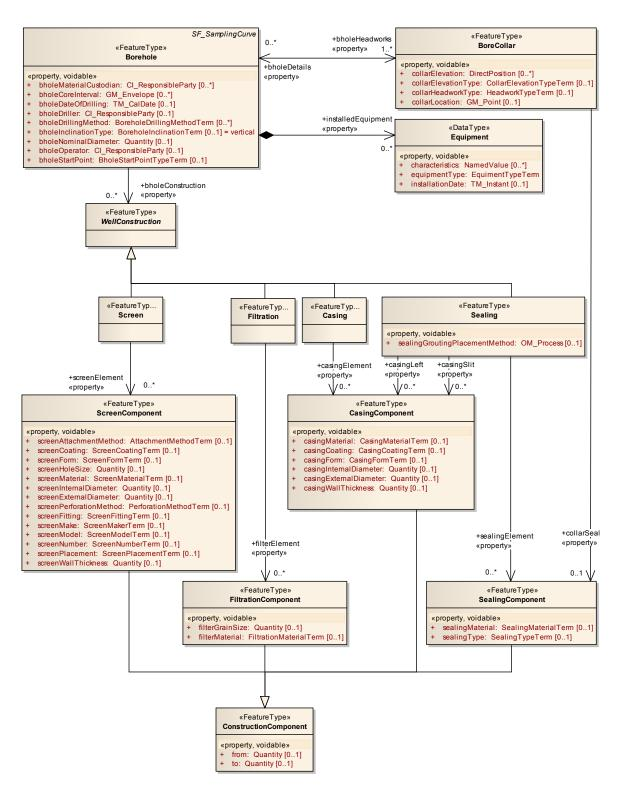


Figure 15: GWML2 LM - WellConstruction.

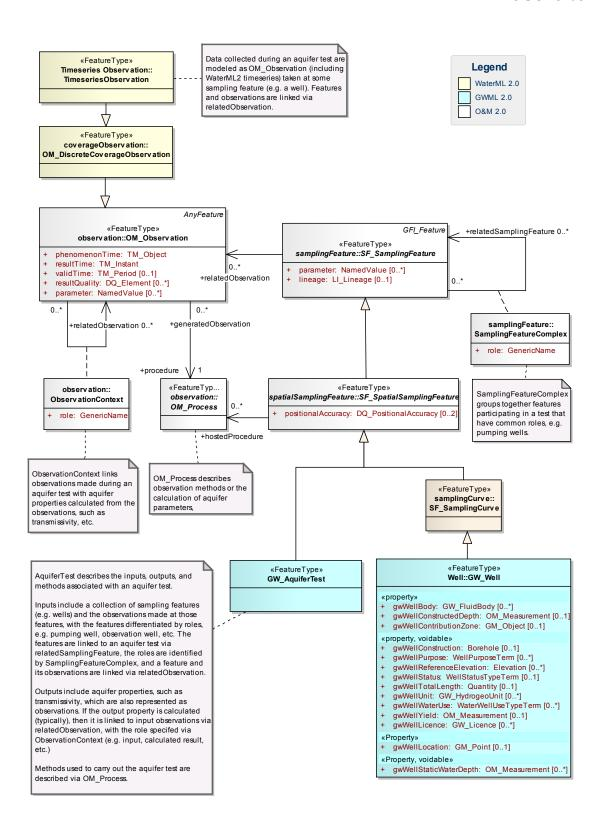


Figure 16: GWML2 LM - Aquifer Test.

8.1.1 BoreCollar

Topmost component of a borehole construction.

Attribute	Type and Multiplicity	Definition
collarElevation	DirectPosition [0*]	The elevation of the bore collar with CRS and UOM.
collarElevationTyp e	CollarElevationTypeTer m [01]	Type of reference elevation, defined as a feature, e.g. Top of Casing, Ground, etc.
collarHeadworkTy pe	HeadworkTypeTerm [01]	Type of assembly bolted to the production casing to control the well, and to provide access and protection (e.g. from flooding, vandalism). Example: raised tube, covers, manhole, 'Gattick Cover' flush, concrete ring, etc. (after Fretwell, et al., 2006).
collarLocation	GM_Point [01]	The geographical location of the collar.

Relation	Source	Target	Description
Association	Entity: Borehole Role: bholeDetails	Entity: BoreCollar Role: bholeHeadworks	Relation between a borehole and its collar, which represents the top construction component of the borehole.
Association	Entity: BoreCollar Role:	Entity: SealingComponent Role: collarSeal	Relation between a bore collar and its sealing parts.

8.1.2 Borehole

General term for a hole drilled in the ground for various purposes such extraction of a core, release of fluid, etc.

Attribute	Type and Multiplicity	Definition
bholeMaterialCust odian	CI_ResponsibleParty [0*]	The custodian of the drill core or samples recovered from the borehole.

Attribute	Type and Multiplicity	Definition	
bholeCoreInterval	GM_Envelope [0*]	The geometries for the intervals from which core is extracted along the borehole.	
bholeDateOfDrilli ng	TM_CalDate [01]	Date of drilling.	
bholeDriller	CI_ResponsibleParty [01]	The organisation responsible for drilling the borehole (as opposed to commissioning the borehole).	
bholeDrillingMeth od	BoreholeDrillingMethod Term [0*]	Method of drilling.	
bholeInclinationTy pe	BoreholeInclinationTer m [01] vertical	Type of borehole inclination, e.g. vertical or horizontal.	
bholeNominalDia meter	Quantity [01]	Diameter of the borehole.	
bholeOperator	CI_ResponsibleParty [01]	Organisation responsible for commissioning the borehole (as opposed to drilling the borehole).	
bholeStartPoint	BholeStartPointTypeTer m [01]	Describes the location of the start of the borehole, e.g. ground surface.	

Relation	Source	Target	Description
Association	Entity: Borehole Role:	Entity: Equipment Role: installedEquipment	Relation designating the equipment installed in a borehole.
Association	Entity: Borehole Role:	Entity: WellConstruction Role: bholeConstruction	Relation between a borehole and its construction components.
Association	Entity: Borehole	Entity: BoreCollar	Relation between a borehole and its collar, which represents the

Relation	Source	Target	Description
	Role: bholeDetails	Role: bholeHeadworks	top construction component of the borehole.
Generalization	Entity: Borehole Role:	Entity: SF_SamplingCurve Role:	A borehole is a type of Sampling Curve.

8.1.3 Casing

Collection of linings of the borehole.

Relation	Source	Target	Description
Generalization	Entity: Casing Role:	Entity: WellConstruction Role:	A casing is a type of well construction entity.
Association	Entity: Casing Role:	Entity: CasingComponent Role: casingElement	Relation between a casing and its parts.

8.1.4 CasingComponent

A single part of a borehole casing.

Attribute	Type and Multiplicity	Definition
casingMaterial	CasingMaterialTerm [01]	Material in which the casing is made. E.g. metal, steel, iron, concrete, wood, brick, plastic, teflon, PVC, ABS, fibreglass, etc.
casingCoating	CasingCoatingTerm [01]	Coating applied to the casing. E.g. galvanized, stainless, mild, low carbon, copper bearing, black, etc.
casingForm	CasingFormTerm [01]	Form of material used in the casing. E.g.

Attribute	Type and Multiplicity	Definition
		curbing, cribbing, corrugated, culvert, hose, etc.
casingInternalDia meter	Quantity [01]	Internal diameter of the casing.
casingExternalDia meter	Quantity [01]	External diameter of the casing.
casingWallThickne ss	Quantity [01]	Thickness of the wall of the casing.

Relation	Source	Target	Description
Generalization	Entity: CasingComponent Role:	Entity: ConstructionComponen t Role:	A casing part is a type of construction component.
Association	Entity: Sealing Role:	Entity: CasingComponent Role: casingSlit	Casing slit opposing water bearing zones before plugging.
Association	Entity: Casing Role:	Entity: CasingComponent Role: casingElement	Relation between a casing and its parts.
Association	Entity: Sealing Role:	Entity: CasingComponent Role: casingLeft	Casing left after plugging.

8.1.5 ConstructionComponent

Elements used in borehole construction.

Attribute	Type and Multiplicity	Definition
from	Quantity [01]	Position of the top (nearest to the borehole start) of the component.
to	Quantity [01]	Position of the bottom (farthest to the borehole start) of the component.

Relation	Source	Target	Description
Generalization	Entity: CasingComponent Role:	Entity: ConstructionComponen t Role:	A casing part is a type of construction component.
Generalization	Entity: ScreenComponent Role:	Entity: ConstructionComponen t Role:	A screen part is a type of construction component.
Generalization	Entity: FiltrationComponent Role:	Entity: ConstructionComponen t Role:	A filtration part is a type of construction component.
Generalization	Entity: SealingComponent Role:	Entity: ConstructionComponen t Role:	A seal part is a type of construction component.

8.1.6 Equipment

Equipment installed in a borehole (like a pump or any other device).

Attribute	Type and Multiplicity	Definition

Attribute	Type and Multiplicity	Definition
1	N 11/ 1 FO 47	
characteristics	NamedValue [0*]	General characteristics of the equipment.
equipmentType	EquimentTypeTerm	Type of equipment.
ечигртени туре	Equimentlypererm	Type of equipment.
installationDate	TM Instant [01]	Date of installation of the equipment.
		1 1

Relation	Source	Target	Description
Association	Entity: Borehole	Entity: Equipment	Relation designating the equipment installed
	Role:	Role: installedEquipment	in a borehole.

8.1.7 Filtration

Collection of filtration components used to filter a fluid body in a well.

Relation	Source	Target	Description
Association	Entity: Filtration Role:	Entity: FiltrationComponent Role: filterElement	Relation between a filtration device and its parts.
Generalization	Entity: Filtration Role:	Entity: WellConstruction Role:	A filtration device is a type of well construction entity.

8.1.8 FiltrationComponent

Material used to filter the fluid in a borehole or well.

Attribute	Type and Multiplicity	Definition
filterGrainSize	Quantity [01]	Size of the particles of the filtration material.
filterMaterial	FiltrationMaterialTerm [01]	Material used in the filtration device. E.g. gravel, pit run, silica sand, washed sand, crushed rock,

Attribute	Type and Multiplicity	Definition
		etc.

Relation	Source	Target	Description
Association	Entity: Filtration Role:	Entity: FiltrationComponent Role: filterElement	Relation between a filtration device and its parts.
Generalization	Entity: FiltrationComponent Role:	Entity: ConstructionComponen t Role:	A filtration part is a type of construction component.

8.1.9 GW_GeologyLog

Specialization of the OM_Observation containing the log start and end depth for coverages.

For Stratigraphic logs the observedProperty will be a GeoSciML:GeologicUnit/name.

For Lithologic logs the observedProperty will be a GeoSciML:GeologicUnit/composition/CompositionPart/material.

Attribute	Type and Multiplicity	Definition
startDepth	Quantity [01]	The start of the log measured as a depth from the reference elevation.
endDepth	Quantity [01]	The end of the log measured as a depth from the reference elevation.

Relation	Source	Target	Description
Generalization	Entity: GW_GeologyLog Role:	-	A geology log is a type of observation.

Relation	Source	Target	Description
		Role:	
Association	Entity: GW_GeologyLog Role:	Entity: GW_GeologyLogCover age Role: result	Relates a geology log with a particular collection of values (the result) that represent the group of measurements taken in intervals along the length of the log.
Association	Entity: GW_Well Role:	Entity: GW_GeologyLog Role: gwWellGeology	Relates a GeologyLog with a well.

8.1.10 GW_GeologyLogCoverage

A particular collection of values that represent the group of measurements taken in intervals along the length of the log. Overrides DiscreteElementCoverage to enable LogValues to be elements of the collection (GeologyLogCoverage).

Relation	Source	Target	Description
Realization	Entity: GW_GeologyLogCovera ge Role:	Entity: CV_DiscreteElementCo verage Role:	A GeologyLogCoverage is a realization of a DiscreteElementCovera ge.
Association	Entity: GW_GeologyLogCovera ge Role: collection	Entity: LogValue Role: element	Relates a collection with the values that are part of the collection and that represent the measurements taken in intervals along the length of the log.
Association	Entity: GW_GeologyLog	Entity: GW_GeologyLogCover	Relates a geology log with a particular collection of values

Relation	Source	Target	Description
	Role:	age	(the result) that represent the group of
		Role: result	measurements taken in intervals along the length of the log.

8.1.11 LogValue

The value of the log property at a depth interval along the log.

Attribute	Type and Multiplicity	Definition
fromDepth	Quantity [01]	Start depth of the interval along a log.
toDepth	Quantity [01]	End depth of the interval along a log.
value	DataRecord [01]	Value of the log property.

Relation	Source	Target	Description
Association	Entity: GW_GeologyLogCovera ge Role: collection	Entity: LogValue Role: element	Relates a collection with the values that are part of the collection and that represent the measurements taken in intervals along the length of the log.
Realization	Entity: LogValue Role:	Entity: CV_ElementValuePair Role:	A LogValue is a realization of a CV_ElementValuePair from O&M.

8.1.12 Screen

Collection of components of the water pump screen.

Relation	Source	Target	Description
Generalization	Entity: Screen Role:	Entity: WellConstruction	A screen is a type of well construction

Relation	Source	Target	Description
		Role:	entity.
Association	Entity: Screen Role:	Entity: ScreenComponent Role: screenElement	Relation between a screen and its parts.

8.1.13 ScreenComponent

Component of the well lining where water enters the well.

Attribute	Type and Multiplicity	Definition
screenAttachment Method	AttachmentMethodTerm [01]	Screen attachment method. E.g. telescoped, on casing, on riser pipe, neoprene (K) packer, Lead packer, etc.
screenCoating	ScreenCoatingTerm [01]	Thin outer layer applied to the screen. E.g. galvanized, stainless, copper bearing, low carbon, black, porous, etc.
screenForm	ScreenFormTerm [01]	Form of the screen. E.g. slotted casing, perforated casing, bridge slot casing, wire wrap or continuous slot, wire mesh, shutter or louvered, well point, tube, etc.
screenHoleSize	Quantity [01]	Size of the slots or perforations of the screen.
screenMaterial	ScreenMaterialTerm [01]	Material that makes up the screen. E.g. metal, steel, iron, copper, brass, bronze, everdur, Armco metal, veriperm, stone, plastic, PVC, ABS, Fibreglass, etc.
screenInternalDia meter	Quantity [01]	Internal screen diameter.
screenExternalDia meter	Quantity [01]	External screen diameter.
screenPerforation Method	PerforationMethodTerm [01]	Method used for perforating the screen. E.g. drill, grinder, axe / chisel, machine, saw, torch, other, etc.

Attribute	Type and Multiplicity	Definition
screenFitting	ScreenFittingTerm [01]	The screen fitting (from the bottom). E.g. bail, open, plug, tail pipe, washdown, etc.
screenMake	ScreenMakerTerm [01]	Make of the screen.
screenModel	ScreenModelTerm [01]	Model of the screen
screenNumber	ScreenNumberTerm [01]	Screen number corresponds to hole size and is given in 0.001 inch. The value is expressed as an alphanumeric code.
screenPlacement	ScreenPlacementTerm [01]	Screen placement method. E.g. bail down, pull back, jetted, washed down, etc.
screenWallThickne ss	Quantity [01]	Thickness of the screen wall.

Relation	Source	Target	Description
Generalization	Entity: ScreenComponent Role:	Entity: ConstructionComponen t Role:	A screen part is a type of construction component.
Association	Entity: Screen Role:	Entity: ScreenComponent Role: screenElement	Relation between a screen and its parts.

8.1.14 Sealing

Collection of materials that prevent undesirable elements from entering the borehole.

Attribute	Type and Multiplicity	Definition
sealingGroutingPl acementMethod	OM_Process [01]	Method of placing the sealing grouting.

Relation	Source	Target	Description
Association	Entity: Sealing Role:	Entity: CasingComponent Role: casingSlit	Casing slit opposing water bearing zones before plugging.
Generalization	Entity: Sealing Role:	Entity: WellConstruction Role:	A sealing is a type of well construction entity.
Association	Entity: Sealing Role:	Entity: CasingComponent Role: casingLeft	Casing left after plugging.
Association	Entity: Sealing Role:	Entity: SealingComponent Role: sealingElement	Relation between a seal and its parts.

8.1.15 SealingComponent

A material used for sealing the construction of a borehole or well.

Attribute	Type and Multiplicity	Definition
sealingMaterial	SealingMaterialTerm [01]	Material used in the sealing component of a water well. E.g. formation packer, welded ring, shale trap, drive shoe, driven casing, etc.
sealingType	SealingTypeTerm [01]	Type of sealing. E.g. annular sealing, plugging, etc.

Relation	Source	Target	Description

Relation	Source	Target	Description
Generalization	Entity: SealingComponent Role:	Entity: ConstructionComponen t Role:	A seal part is a type of construction component.
Association	Entity: BoreCollar Role:	Entity: SealingComponent Role: collarSeal	Relation between a bore collar and its sealing parts.
Association	Entity: Sealing Role:	Entity: SealingComponent Role: sealingElement	Relation between a seal and its parts.

8.1.16 WellConstruction

Construction components of the well. These are particularly important when assessing results of pump tests.

Relation	Source	Target	Description
Generalization	Entity: Casing Role:	Entity: WellConstruction Role:	A casing is a type of well construction entity.
Association	Entity: Borehole Role:	Entity: WellConstruction Role: bholeConstruction	Relation between a borehole and its construction components.
Generalization	Entity: Screen Role:	Entity: WellConstruction	A screen is a type of well construction entity.

Relation	Source	Target	Description
		Role:	
Generalization	Entity: Filtration Role:	Entity: WellConstruction Role:	A filtration device is a type of well construction entity.
Generalization	Entity: Sealing Role:	Entity: WellConstruction Role:	A sealing is a type of well construction entity.

9. Requirements Classes (normative)

This section describes requirement classes for any target implementation conforming to GWML2. Target implementations must meet related conformance class tests for at least one **concrete** requirements class (in Sections 9.2 and greater). The core requirement class (Section 9.1) is **abstract**, therefore solely meeting the core requirements is insufficient to claim compliance with GWML2. Note, this section documents only those requirements that cannot be read directly from the UML logical model—the logical model denotes the first suite of canonical requirements, which are supplemented by those below.

9.1 Abstract requirements classes: GWML2 core logical model

This core requirement class describes requirements that must be met by all target implementations that claim compliance with GWML2 (this specification). It also sets common requirements for all extensions of this specification. Since this requirement class is abstract, a conformant target implementation SHALL also implement at least one concrete requirements class from Sections 9.2 and greater.

Requirements class	/req/gwml2-core
Target type	Encoding of logical models
Name	GWML2 core logical model
Dependency	urn:iso:dis:iso:19156:clause:6.2.2
Dependency	urn:iso:dis:iso:19156:clause:7
Dependency	http://www.opengis.net/doc/IS/GML/3.2/clause/2.4

Dependency	O&M Abstract model, OGC 10-004r3, clause D.3.4
Dependency	http://www.opengis.net/spec/SWE/2.0/req/core/core-concepts-used
Requirement	/req/gwml2-core/encoding
Requirement	/req/gwml2-core/quantities-uom
Recommendation	/req/gwml2-core/codelist
Requirement	/req/gwml2-core/codelistURI
Requirement	/req/gwml2-core/identifier
Requirement	/req/gwml2-core/feature

The properties, constraints, cardinalities and associations documented in the UML will be honored by all the target implementations.

/req/gwml2-core/encoding	All target implementations SHALL conform to the appropriate GroundWaterML2 Logical Model UML as defined at http://www.opengis.net/def/groundwaterml/2.1/ftc and
	represented in Section 8.

9.1.1 Quantities

The Quantities and Measurements units of measure shall be taken from a standard vocabulary governed by an appropriate community.

/req/gwml2-core/quantities-uom	Quantities and measurements SHALL have explicit units of measure specified using the URI for an
	individual from a class governed as an external ontology.

9.1.2 Code lists

All properties that require formal vocabularies are modelled in UML as classes having the stereotype <<CodeList>>. The list of valid terms should be taken from a standard vocabulary governed by an appropriate community.

/req/gwml2-core/codelist	Classes of stereotype < <codelist>> SHOULD be specified using the URI for an individual from a class</codelist>
	governed as an external ontology

9.1.3 Code lists URI

The URI used to identify vocabulary terms SHALL be resolvable using Linked Open Data Principles, where a URI identifier can resolve to multiple representations (or formats) for the term using HTTP content, MIME-type and language negotiation mechanisms.

/req/gwml2-core/codelistURI	URI used for vocabulary terms SHALL be resolvable
	using Linked Open Data principles.

9.1.4 Identifier

Features that use an HTTP URI as their identifier SHALL be resolvable following Linked Open Data principles.

/req/gwml2-core/identifier	HTTP URI used as identifiers SHALL be resolvable following Linked Open
	Data principles.

9.1.5 Feature

A valid instance document SHALL contain at least one valid GWML 2.1 feature

/req/gwml2-core/feature	A valid GWML 2.1 document SHALL contain at least one valid GWML 2.1
	feature.

9.2 Requirement class: GWML2-Main

Requirements class	/req/gwml2-main-uml
Target type	Encoding of logical model
Name	Main logical model
Dependency	/req/gwml2-core
Dependency	ISO-19115
Dependency	GeoSciML GeologicUnit 3.2
Dependency	GeoSciML EarthMaterial 3.2
Dependency	/req/gwml2-flow-uml
Dependency	/req/gwml2-constituent-uml
Requirement	/req/gwml2-main/observed-unit-fluid-property-foi
Requirement	/req/gwml2-main/observed-unit-void-property-foi
Requirement	/req/gwml2-main/managementArea

9.2.1 Feature of interest for Association classes

OM_Observation is extensively used to represent property values wherever metadata supporting the result is deemed useful. As stated in ISO19156/OGC 10-004r3, the OM_Observation's feature of interest should be the bearer of the observed property (10-004r3, clause 7.2.2.7). All properties in GWML 2.1 that use OM_Observation in the model are carried by Features; the relationship between the observation and the bearer of properties is obvious, except for two cases: **GW_UnitFluidProperty** (Figure 17) and **GW_UnitVoidProperty** (Figure 18).

GW_FluidProperty is an association class linking a GW_HydroGeoUnit and a GW_FluidBody and carries properties that are inherently related to the association of a geological unit and the fluid occupying its voids. Not being a feature, this class cannot be the feature of interest of the properties it bears.

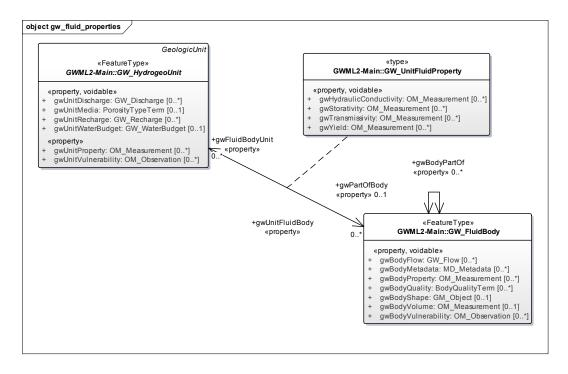


Figure 17: Observation as property values of GW UnitFluidProperties.

Traditionally, those properties (gwHydraulicConductivity, gwStorativity, gwTransmissivity and gwYield) are assigned by convenience to the hydrogeological unit (GW_HydrogeoUnit) because the fluid as a body of groundwater that is rarely identified. It is therefore proposed that the feature of interest of all the values of GW_UnitFluidProperty SHALL be the instance at the gwFluidBodyUnit end of the association.

/req/gwml2-main/observed- unit-fluid-property-foi	The feature of interest of OM_Measurement values for GW_UnitFluidProperty properties (gwHydraulicConductivity, gwStorativity, gwTransmissivity and gwYield) SHALL be the GW_HydrogeoUnit instance at the gwFluidBodyUnit end of the
	GW_UnitFluidProperty association.

GW_UnitVoidProperty is an association class linking a GW_HydroGeoUnit and a GW_HydrogeoVoid that carries properties that are inherently related to the association of a geological unit and the voids (Figure 18).

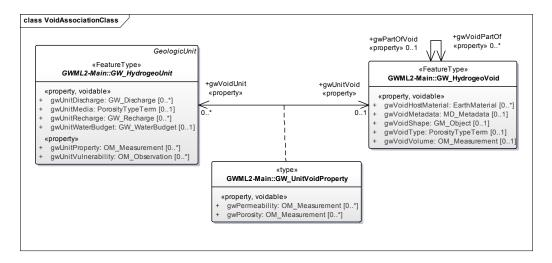


Figure 18: Association class between a GW_HydrogeoUnit and GW_HydrogeoVoid.

Void properties are traditionally assigned to the hydrogeologic unit, while they are in reality a measurement of the relation between a unit and its voids. For convenience, the feature of interest of the OM_Measurement values of the properties SHALL link to the feature at the gwVoidUnit end of the association.

/req/gwml2-main/observed-unit-void-property- foi	The feature of interest of OM_Measurement values for GW_UnitVoidProperty properties (gwPermeability and gwPorosity) SHALL be the GW_HydrogeoUnit instance at the gwVoidUnit end of the
	GW_UnitVoidProperty association.

/req/gwml2-main/managementArea	GW_Management's gwAreaFeature SHALL not be one of the subtypes of 'GW_HydrogeoUnit'

9.3 Requirement class: GWML2-Constituent

Requirements class	/req/gwml2-constituent	
Target type	Encoding of logical model	
Name	Constituent logical model	
Dependency	dency /req/gwml2-core	
Dependency ISO-19115		
Recommendation /req/gwml2-constituent/sampled-fluid-body		

Analytical results are modelled as OM_Observation having GW_Constituent as features of interest (see Figure 19). A typical analytical procedure involves a sampling feature (such as a SF_Specimen) and a series of OM_Observations reporting on some properties of the feature of interest.

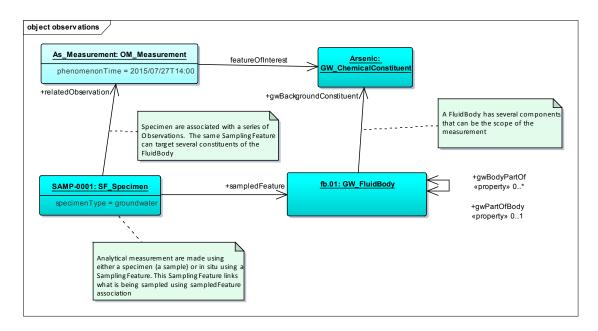


Figure 19: The pattern for analytical results.

By referring to the real world identifiable feature using the sampleFeature property and using the observation featureOfInterest to constituent of the fluid body, this pattern permits a detailed description of composition of various part of the fluid body.

/req/gwml2-constituent/sampled-fluid-body	Sampling feature SHOULD reference a real world
	identifiable feature through sampledFeature while individual observations should refer to the constituent that has been measured.

9.4 Requirement class: GWML2-Flow

Requirements class	/req/gwml2-flow	
Target type	arget type Encoding of logical model	
Name	Flow logical model	
Dependency	Dependency /req/gwml2-core	
Dependency /req/gwml2-constituent		

9.5 Requirement class: GWML2-Well

This clause describes groundwater abstraction and monitoring through artificial (water wells, monitoring stations) and natural (springs) features. Artificial features are modelled as O&M sampling features (by ISO-19156 definition) as they are used as support for observations.

9.5.1 Water wells

Requirements class /req/gwml2-well	
Target type Encoding of logical model	
Name Water well logical model	

Dependency	/req/gwml2-main
Dependency	/req/gwml2-construction
Requirement	/req/gwml2-well/waterwell-elevationCRS
Requirement	/req/gwml2-well/waterwell-shape
Requirement	/req/gwml2-well/waterwell-observation-spatial-reference
Requirement	/req/gwml2-well/waterwell-observation-fromparam
Requirement	/req/gwml2-well/waterwell-observation-toparam
Requirement	/req/gwml2-well/waterwell-sf-spatial-reference
Requirement	/req/gwml2-well/waterwell-sf-fromparam
Requirement	/req/gwml2-well/waterwell-sf-toparam
Requirement	/req/gwml2-well/well-geology
Requirement	/req/gwml2-well/log-coverage
Requirement	/req/gwml2-well/log-geometry-origin
Requirement	/req/gwml2-well/log-depth
Requirement	/req/gwml2-well/log-depth-order
Requirement	/req/gwml2-well/monitoring-elevationCRS

The shape of the well is a 3D curve, in absolute coordinates, that represents the path of the hole in the ground. However, it is common practice to position observations, construction artefacts, and properties of the surrounding materials along this 3D path using a 1D coordinate system relative to the beginning of the hole. Although most wells are often assumed to be straight vertical bores, this standard allows for the generic case, where the well path is not a straight line, and therefore any such property or element needs to refer to the well path to calculate its absolute position.

This standard also provides alternative representations for commonly used origin elevations, such as the location of the well on the surface of the earth, the location and elevation of the well collar, the reference elevation for down hole properties, etc. Note that the reference elevation and the well path are distinct reference elements but it is best practice to ensure that the reference elevation point intersect the path. Because of the variety of practices and because the reference elevation can actually change over time (replaced headwork, subsidence, etc.) it is not always possible to have a definitive reference elevation.

Several GW Well features need to be located relative to the well path:

GW_GeologyLog LogValue
Construction elements
Any related Observation
Any related SamplingFeature

The following set of requirements defines how to report these values.

The elevation CRS must be a relevant EPSG vertical (1 dimension) CRS. Example: EPSG:5100 (Mean Sea Level: http://epsg.io/5100-datum).

/req/gwml2-well/waterwell- elevationCRS	GW_Well:gwWellReferenceElevation/Elevation:elevation CRS SHALL have a vertical datum.
--	---

9.5.2 Well shape

/req/gwml2-well/waterwell- shape	GW_Well:shape SHALL be a 3D geometry that represents the complete well that includes any elements above the ground

9.5.3 Relative position

The relative positions of all elements positioned relative to the 3D shape shall be calculated from the origin point of that shape, which is the first vertex of the shape.

The relative position is the linear distance along the bore path, expressed as a positive value, using the uom inferred from the CRS of the shape z axis (metres or feet in the vast majority of cases). Different GW_Well elements may have different ways to encode the relative positions.

9.5.3.1 Observations

Any Observation that needs to be positioned along the well path must provide a reference geometry (a GM_Curve) and a position along that curve. In a case where the path is the path of the well or a borehole, the reference geometry is expected to be the shape of the well or the borehole, but it is not required. For instance, the relative location can be a "virtual path" somewhat related to a well or a group of wells.

/req/gwml2-well/waterwell- observation-spatial-reference	The reference geometry of an Observation SHALL be encoded in a om:NamedValue with the name http://www.opengis.net/req/ gwml2-well/waterwell-observation-spatial-reference and a value of type GM_Curve.
---	---

The relative position shall be encoded in a specially named NamedValue.

/req/gwmi2-well/waterwell- observation-fromparam	The boundary of the interval closest to the well path origin, the "from" distance, SHALL be encoded in a om:NamedValue with the name-http://www.opengis.net/req/gwml2-well/waterwell-observation-fromparam and a value of type swe:Quantity
/req/gwml2-well/waterwell- observation-toparam	The boundary of the interval farthest from the well path origin, the "to" distance, SHALL be encoded in a om:NamedValue with the name http://www.opengis.net/req/gwml2-well/waterwell-observation-toparam and a value of type swe:Quantity

9.5.3.2 Related SamplingFeature

Any sampling feature that must be positioned along the linear path shall encode the reference GM Curve and the relative position using sams:parameter

/req/gwml2-well/waterwell-sf-	The reference geometry of an Observation SHALL be encoded in a

spatial-reference	sams:NamedValue with the name http://www.opengis.net/req/gwml2-
	well/waterwell-sf-spatial-reference and a value of type GM_Curve.

The relative position shall be encoded in specially labelled NamedValue.

/req/gwml2-well/waterwell-sf- fromparam	The boundary of the interval, closest to the well path origin, the "from" distance, SHALL be encoded in a om:NamedValue with the name http://www.opengis.net/req/gwml2-well/waterwell-sf-fromparam and a value of type swe:Quantity
/req/gwml2-well/waterwell-sf- toparam	The boundary of the interval farthest from the well path origin, the "to" distance, SHALL be encoded in a om:NamedValue with the name-http://www.opengis.net/req/gwml2-well/waterwell-sf-toparam and a value of type swe:Quantity

9.5.4 Geology Log

GW_GeologyLog is an OM_Observation, with a start and end depth, that shall capture downhole geological observations (including geophysical and geochemical) using the gwml:gwWellGeology property rather than other OM_Observation properties.

eq/gwml2-well/well-geology	gwWellGeology SHALL associate GW_Well and any GW_GeologyLog
----------------------------	---

The geologic log is encoded as a GW GeologyLogCoverage.

/req/gwml2-well/log-coverage	The value of om:result of GW_GeologyLog SHALL be a GW_GeologyLogCoverage
	211_235.0gy_23g0516.tdg0

The GW_GeologyLogCoverage/LogValue is positioned at the origin of the support feature, which is a SF_SamplingCurve.

Depth shall be expressed as linear distance from the first vertex of the GM_Curve. When the featureOfInterest is a GW_Well, the origin is implicitly gwWellLocation + Elevation.

/req/gwml2-well/log-depth	The fromDepth and toDepth of a LogValue SHALL be the linear distance along the path from featureOfInterest's linear geometry
	distance along the path from leatureOfficerest's linear geometry

The fromDepth must be nearest the reference elevation.

/req/gwml2-well/log-depth-order	The fromDepth of a LogValue SHALL be the closest along the path
	to gw_WellReferenceElevation while the toDepth shall be the

farthest.

9.5.5 Monitoring Sites

Elevation CRS must be a relevant EPSG vertical (1 dimension) CRS. Example EPSG:5100 (Mean Sea Level: http://epsg.io/5100-datum).

nl2-well/monitoring- nCRS The elevation CRS SHALL be an appropriate vertical datum.
--

9.6 Requirement class: GWML2-WellConstruction

Requirements class	/req/gwml2-construction
Target type	Encoding of logical model
Name	Construction logical model
Dependency	/req/gwml2-core
Requirement	/req/gwml2-construction/collar-elevationCRS
Requirement	/req/gwml2-construction/construction-origin-elevation
Requirement	/req/gwml2-construction/borehole-shape
Requirement	/req/gwml2-construction/log-depth
Requirement	/req/gwml2-construction/log-depth-order

9.6.1 Borehole

BoreCollar:collarElevation CRS must be a relevant vertical (1 dimension) CRS. Example EPSG:5100 (Mean Sea Level: http://epsg.io/5100-datum).

/req/gwml2-construction/collar-	Borehole:bholeHeadworks/BoreCollar:collarElevation CRS SHALL be a
elevationCRS	relevant vertical datum.

9.6.2 Construction

Borehole must identify a BoreCollar that must be used as the reference location. The reference BoreCollar shall have a collarElevationType equal to http://www.opengis.net/reg/gwml2-construction/construction-origin-elevation.

Note that this BoreCollar need not be a physical feature, but would normally coincide with one. In a typical instance, we would find 2 or more collars, one or more real physical features, and another one as the reference collar that might or might not match one of the physical collars.

/req/gwml2- construction/construction- origin-elevation	Each Borehole SHALL have one bholeHeadworks/BoreCollar:collarElevationType @xlink:href = "http://www.opengis.net/req/gwml2-construction/construction-origin-elevation
---	---

The Borehole shape SHALL be a 3D geometry that represents the complete well that includes any construction elements above the ground.

/req/gwml2- construction/borehole-shape Borehole:shape SHALL be a 3D geometry that represents the complete borehole that includes any Construction Component above the ground.

Depth shall be expressed as linear distance from the Borehole shape's first vertex.

-I 4I-	The "from" and "to" of a Construction Component SHALL be the linear distance along the shape of the borehole.

The 'from' value must be closer to the Borehole origin than the 'to' value.

/req/gwml2-construction/log-depth-order The 'from' value of a Construction Component SHALL be the closest along the path to first vertex of the Borehole shape while the 'to' value SHALL be the farthest.

9.7 Requirement class: Vertical Well (profile)

Requirements class	/req/gwml2-vertical-well	
Target type	Model encoding	
Name	Vertical well logical model	
Dependency	/req/gwml2-well	
Requirement	/req/gwml2-vertical-well/waterwell-shape	
Requirement	/req/gwml2-vertical-well/end-vertex	

A vertical well is a special case where the shape of the well is a straight vertical line. The rationale to create a special profile is to inform the data consumer that calculation of relative position into absolute position can be greatly simplified. Vertical wells are very common and several groundwater applications expect them to be vertical. GW Well:shape shall have only 2 vertices.

/req/gwml2-vertical- well/waterwell-shape	GW_Well:shape SHALL have only 2 vertices

The second vertex shall have the same x and y as the first vertex.

 The planar position (x,y) of the second vertex SHALL be the same as the first vertex

9.8 Requirement Class: GeologyLog (profile)

This requirement class describes the recommended pattern to encode a GeologyLog.

	/req/gwml2-well-log
Requirements class	

Target type	Encoding of logical model	
Name	Geologic Unit logs	
Dependency	/req/gwml2-well	
Dependency	http://www.opengis.net/spec/SWE/2.0/req/uml-record-components	
Recommendation	/req/gwml2-well-geologicLog/log-definition	

Geological logs are modelled as GML discrete coverages

(CV_DiscreteElementCoverage) of elements of type LogValue. Each Log Value is composed of a pair of properties to locate the element along the Well path (fromDepth and toDepth) and a **SWE DataRecord** that contains an arbitrary set of fields to report properties of interest along the path (see Figure 20).

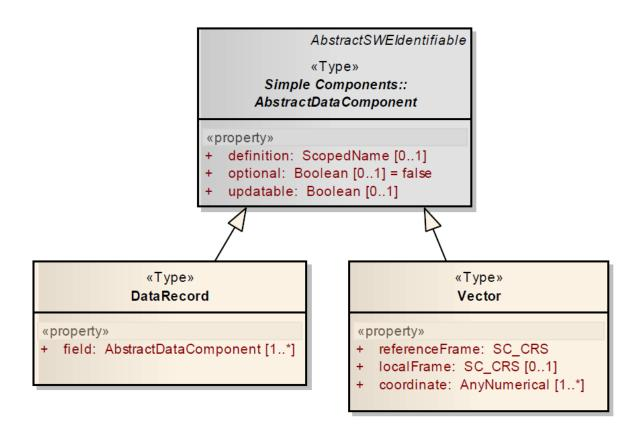


Figure 20: SWE Data Record.

SWE (Clause 7.3 of OGC 08-094r1) describes the requirements to encode a DataRecord. A community that defined a common Geologic Log encoding should agree on a definition and scoped name for the DataRecord, and definitions of the individual fields composing the record.

For example, a community that wants to use GeoSciML vocabulary to encode a geology log can agree on a field type (eg: SWE Category) and a definition (a URI) to flag that field in the DataRecord as having controlled content. Another community might chose to constrain the complete DataRecord by agreeing on the scoped name of the DataRecord itself.

/req/gwml2-well-geologicLog/log-definition	The Log Value of a Geologic Log SHOULD use a
	community controlled definition for the DataRecord and / or the fields that compose it.
	or the helps that compose it.

9.9 Requirement class: Aquifer test (profile)

Requirements class	/req/gwml2-aquifer-test
Target type	Encoding of logical model
Name	Aquifer test
Dependency	/req/gwml2-core
Dependency	Observations and Measurements
Dependency	http://www.opengis.net/spec/waterml/2.0/req/uml-timeseries-observation
Dependency	http://www.opengis.net/spec/SWE/2.0/req/uml-record-components
Requirement	/req/gwml2-aquifer-test/sampledfeature
Requirement	/req/gwml2-aquifer-test/testfeature
Requirement	/req/gwml2-aquifer-test/observationfeature
Recommendation	/req/gwml2-aquifer-test/testparameter
Recommendation	/req/gwml2-aquifer-test/observation
Requirement	/req/gwml2-aquifer-test/observation-role
Recommendation	/req/gwml2-aquifer-test/observedProperty
Requirement	/req/gwml2-aquifer-test/timeseries
Requirement	/req/gwml2-aquifer-test/timeseries-datarecord

Aquifer hydraulic parameters are routinely evaluated by a series of tests that involves pumping or injecting water at known rates and by observing the changes in the water table. Other tests might involve injecting a tracer (radio element or dye) at some location and follow its progression at observation points. From these observations, various methods have been developed to compute aquifer properties. To adequately report an aquifer test, the data about initial conditions, test parameters, sampling features, measured and calculated observation must be packaged and put into context.

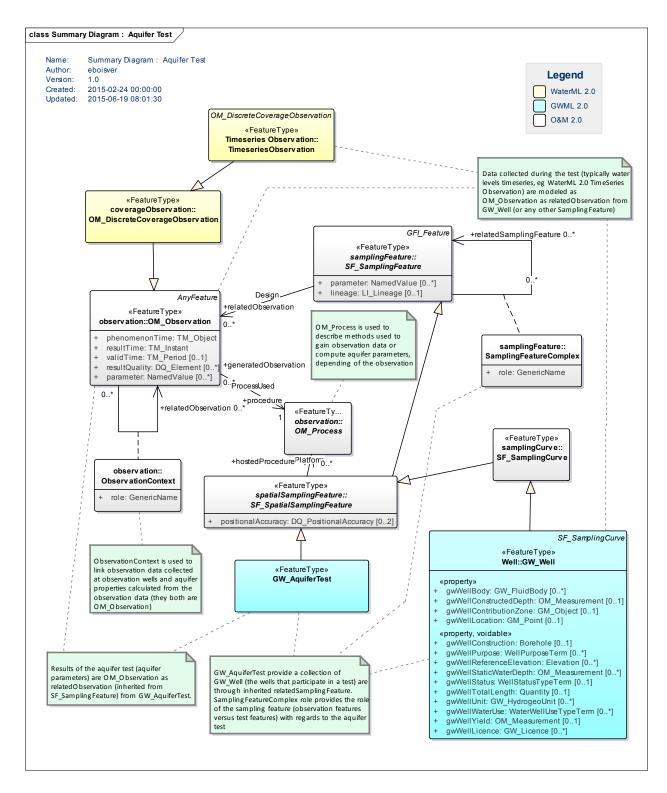


Figure 21: Summary diagram for aquifer tests, a profile of Observations and Measurements.

Figure 21 shows the elements required to encode an aquifer test. An AquiferTest assesses an Aquifer using a method (e.g., Packer test) that is encoded as an OM_Process. The test

is performed at a test site (the GW_AquiferTest defines a geometry corresponding to the test location) and consists of sampling features (usually the GW_Well) that are associated to the GW_AquiferTest through relatedSamplingFeature. Each sampling feature has a role in the test (observation or test features). Some sampling features are sites where test activities are performed (referred to as "test feature"), such as pumping water out of a bore. Other features are sites where more passive observations are made, such as measuring the impact of pumping made at the test sampling feature on the water table. From this activity, a series of observation are made, typically time series along the timespan of the test. Then from these observations, a method is used to infer some aquifer properties (such as transmissivity, storativity or yield). The findings are then documented in a report that can be attached to GW_AquiferTest using generic metadata properties.

A typical AquiferTest might be sketched as follows in Figure 22:

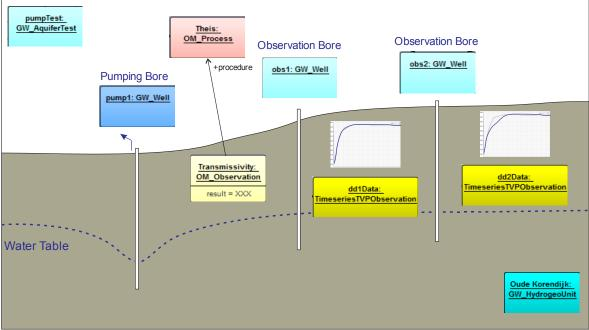


Figure 22: Typical setup of a pumping test.

9.9.1 Aquifer Test O&M mapping

Observation and Measurement (O&M 2.0: OGC 10-004r3), along with its GWML extensions, contains all the elements needed to model an aquifer test. Indeed, a complete aquifer test can be built around SF_SamplingFeature and OM_Observation, with one addition: GW_AquiferTest, a subtype SF_SpatialSamplingFeature (Figure 23), acts to distinguish aquifer tests from other sampling features and to package observations and sampling features.

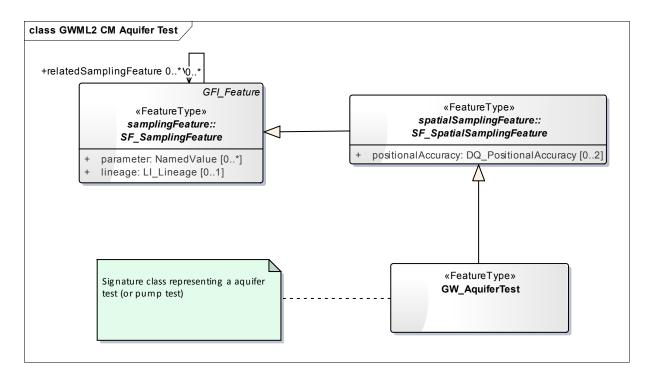


Figure 23: GW_AquiferTest model.

9.9.2 GW AquiferTest

GW_AquiferTest is a: "Signature class" representing an aquifer test (or pump test). GW_AquiferTest properties are inherited from SF_SpatialSamplingFeature and its parent classes.

9.9.3 SF SamplingFeature properties

9.9.3.1 sampledFeature

Links to the real world feature being assessed by the aquifer test (generally a **GW_AquiferUnit**,). O&M does not constrain **SF_SamplingFeature** to any particular feature type, but this specification requires that the **sampledFeature** shall be a subtype of a **GW HydrogeoUnit**.

/req/gwml2-aquifer-test/sampledfeature	The sampledFeature of a GW_AquiferTest SHALL be
	an instance of a subtype of GW_HydrogeoUnit.

9.9.3.2 relatedSamplingFeature

The related sampling feature property identifies all the sampling features participating in the aquifer test. The role of each feature is assigned by the

SF_SamplingFeatureComplex:role property. The role of the sampling feature is scoped by the test. Therefore, the same sampling feature can have different roles in different tests, but also within the same test (by having multiple **SF_SamplingFeatureComplex** referring to the same **SF_SamplingFeature**). Single bore tests are examples where the

observation bore and the test bore are the same feature. This specification proposes a list of core roles to identify the observation features and test features.

The test feature is the "active" sampling feature where the test is performed (e.g. the well that is pumped or injected).

/req/gwml2-aquifer-test/testfeature	SF_SamplingFeatureComplex:role for the sampling feature where the test is performed SHALL have the
	value http://resource.gwml.org/def/role/testFeature

The observation feature is the "passive" feature where observations are made. It is the feature at which the effects of the test are measured.

/req/gwml2-aquifer-test/observationfeature	SF_SampleFeatureComplex:role for the sampling feature where the observations are made SHALL have
	the value http://resource.gwml.org/def/role/observationFeature

A single sampling feature can be the target of several SF_SamplingFeatureComplex. A data provider can add more than one SF_SamplingFeatureComplex to accommodate other roles (see Figure 24).

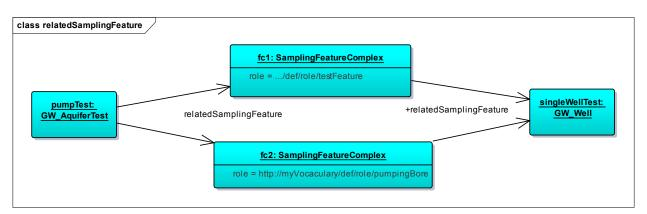


Figure 24: Multiple roles for the same well using two SF SamplingFeatureComplexes.

9.9.3.3 parameter

Test parameters, such as pumping rates during the test are not considered as being an observation, but as test <u>parameters</u>. To document test parameters, there are two options:

- □ Using **SF_SpatialSamplingFeature:hostedProcedure** of type OM_Process that can encode all possible details of a test using SensorML (OGC 12-000), MD_Metadata (ISO-19115) or any other suitable model or
- ☐ Use **parameter** of type **SF_SamplingFeature:parameter:NamedValue** using agreed value types for well-known test parameters.

Altough the formal mechanism to report test parameters is through **OM_Process**, this specification recommends reporting community defined values in simple parameter key-value pairs (KVP) using **sf:NamedValue**.

/req/gwml2-aquifer-test/testparameter	When present SF_SamplingFeature:parameter:NamedValue SHALL
	be encoded using community defined values

9.9.3.4 relatedObservation

All related observations, including the observations made at the test feature sites and observation derived from those observations should be available as related observations (sf:relatedObservation).

/req/gwml2-aquifer-test/observation	All observations relevant to an aquifer test SHOULD be available as relatedObservation

From the raw observations measured during a test, new observations can be inferred or calculated. The raw observations (related from the observation Features) and the derived observations (the result of the test) SHALL be related to each other using om:ObservationContext. The role of the observation context defines which observation derives or supports the other one. 'supportObservation' and 'derivedObservation' roles can be considered complementary: if A is supportObservation of B, then B is the derivedObservation of A.

/req/gwml2-aquifer-test/observation-role	Raw observations from the observation sampling feature SHALL be link to the test result observations
	using the roles defined in Table 1

URI

Table 1: ObservationContext roles.

Role

Support observation	http://resource.gwml.org /def/role/supportObservation	Observation linking to other observation used to calculate, derive or infer a new values
Dorived	http://resource.gwml.org	Observation linking to another

Derived observationobservation

Observation linking to another observation that has calculated, inferred or derived values

9.9.3.5 hostedProcedure

A hostedProcedure is used to document such things as methods to identify or localise the sampling feature, but its use is not constrained to anything specific. The hostedProcedure property, of type OM_Process, may be used to accommodate detailed aquifer test parameters if needed by the data provider.

Direction

The O&M specification does not prescribe any model to encode OM_Process, but suggests:

ISO 19115-2 provides MI_Instrument, LE_Processing and LE_Algorithm, which could all be modelled as specializations of OM_Process. OGC SensorML [16] provides a model which is suitable for many observation procedures

OGC 10-0043 / ISO-19156, clause 7.2.3, p. 14

For instance, a pump (used to pump water from the borehole) can be modelled as a SensorML sml:PhysicalSystem.

9.9.3.6 shape

SF_SpatialSamplingFeature does not constrain the geometry type (Point, Curve, Polygon, etc), therefore any geometry can represent a test. In most situations, the geometry of the test is the test area, the zone of influence around the pumping test or even the volume of rock affected or in scope for the test.

This standard also does not constrain the geometry type. Communities that wish to constrain the geometry type should create a profile of this standard.

9.9.4 OM Observation

OM_Observations are used to represent values of properties observed or computed in the context of this test. There are at least two categories of observations generated through an aquifer test:

Raw observations, normally taken at the observationFeatures,
Derived observations, calculated from the raw observations.

These two kinds of observations differ by their respective feature of interest. For the former (raw data) the feature of interest is the sampling feature from which observations are made (e.g. observation bore). In the latter case, the feature of interest is the GW_AquiferTest itself. Observations can be linked together using related observations (om:relatedObservation/om:ObservationContext), which provide a role (om:ObservationContext/om:role) for the targeted observation. Figure 25 shows an example of "raw" observations (Drawdown1 and Drawdown2) measured at two observation wells (obs1 and obs2). The same figure also shows a derived observation (transmissivity) having the aquifer test itself as its feature of interest. The derived observation provides a link back to supporting observation used to compute the derived values.

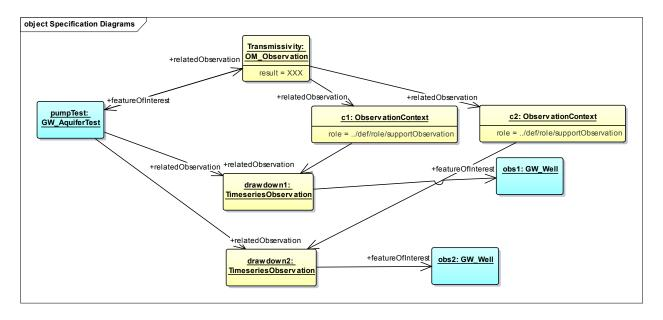


Figure 25: Relationships between observations and features of interest.

Observations made during the test and computed observations are modelled as OM_Observations.

9.9.4.1 phenomenonTime, resultTime and validTime

As specified in Observation and Measurement; **phenomenonTime** reflects the time that the result applies to the property; the **resultTime** is the time at which the value has been obtained or became available and **validTime** is the time during which the value is usable. Depending on the type of observation (raw or computed), those time might be different (see Table 2).

Type of phenomenonTime resultTime validTime **Observation** Duration of the test End of the test Period during which the Raw condition are the same, so the same test would produce the same values Duration of the test When calculation are Depends on the parameters or **Derived** done (publication) test

Table 2: Types of observations and times.

9.9.4.2 observedProperty

This property describes the phenomenon being observed (e.g., groundwater level). The observed property is normally a reference to a property inherent in the feature of interest ("the real word feature is the subject of the observation and carries the observed property, OGC-10-004r3, clause 7.2.2.7). But because of subtle variations in the

semantics of such properties (such as specific Yield versus maximum Yield versus sustainable Yield, etc.), the **observedProperty** meaning should be formally defined by a community. The value of **observedProperty** becomes a reference to that definition (expressed in SWE, SKOS or OWL for example).

ObservedProperty can also be a compound property (a collection of **observedProperty**). Again, because of the close tie to use cases, compound properties should be defined by a community.

/req/gwml2-aquifer-test/observedProperty	The observedProperty SHOULD be a reference to a
	community managed vocabulary.

9.9.4.3 result

The result property reports the product of the observation process. In many cases, the aquifer test will produce a time series, such as drawdown data over time. When the result is a time series, it shall be modelled as a TimeSeriesML 1.0 (OGC 10-042r1).

/req/gwml2-aquifer-test/timeseries	Observation producing time series SHALL be modelled
	as WaterML 2.0 Time Series (OGC 10-126)

Derived (or computed) observations will often produce compound values. It is possible to report each result component as distinct observations, but GWML2 shall use the more efficient alternative of wrapping compound results into **swe:DataRecord.**

/req/gwml2-aquifer-test/timeseries-datarecord	Derived or computed observations SHALL be encoded as swe:DataRecord
	do owe.Batartecora

9.9.5 Aquifer test overview

Figure 26 provides an example of the mapping of AquiferTest to O&M.

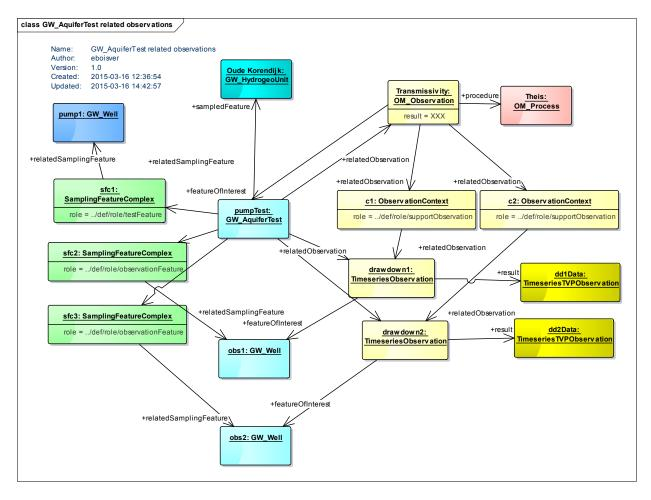


Figure 26: Typical pump test instance: 1 sampling feature and 2 observation features.

10. XML Implementation (normative)

10.1 GWML2-XSD

Groundwater features and their properties will be encoded in XML using standard GML encoding rules (Annex E of OGC Geography Markup Language v3.2 (ISO 19136:2007).

In examples, HTTP URIs that are used as resolvable resources (e.g. for vocabularies) are encoded using the DTD entity resource.gwml.org to avoid binding the examples to a specific URI. Full instance documents will have an entity declaration in the xml header in the form.

XML snippets will use the following prefixes:

|--|--|

gwml2c	<pre>http://www.opengis.net/gwml-constituent/2.1</pre>
gwml2f	http://www.opengis.net/gwml-flow/2.1
gwml2w	http://www.opengis.net/gwml-well/2.1
gwml2at	http://www.opengis.net/gwml-aquifertest/2.1
gwml2wc	http://www.opengis.net/gwml-wellconstruction/2.1
gml	http://www.opengis.net/gml/3.2
CV	http://www.opengis.net/cv/0.2/gml32
om	http://www.opengis.net/om/2.0
sam	http://www.opengis.net/sampling/2.0
sams	http://www.opengis.net/samplingSpatial/2.0
spec	http://www.opengis.net/samplingSpecimen/2.0
swe	http://www.opengis.net/swe/2.0
gco	http://www.isotc211.org/2005/gco
gmd	http://www.isotc211.org/2005/gmd
gsmlgu	http://xmlns.geosciml.org/GeologicUnit/3.2
gsmlem	http://xmlns.geosciml.org/EarthMaterial/3.2
gsmlpp	http://xmlns.geosciml.org/PhysicalProperties/3.2
xlink	http://www.w3.org/1999/xlink
wfs	http://www.opengis.net/wfs/2.0

Requirements class	/req/xsd-xml-rules
Target type	XML data document
Name	GML/XML encoding
Dependency	ISO-19118

Dependency	ISO/IEC 19757-3:2006 (Schematron)
Dependency	http://www.w3.org/TR/xmlschema-2
Dependency	http://www.opengis.net/doc/IS/GML/3.2/clause/2.4
Dependency	http://www.opengis.net/spec/SWE/2.0/req/xsd-simple-components
Dependency	urn:iso:dis:iso:8601:2004:clause:4
Dependency	req/gwml2-core
Dependency	http://www.ietf.org/rfc/rfc2616
Dependency	http://www.opengis.net/spec/GML/3.3/req/definitions
Requirement	/req/xsd-xml-rules/W3C_XSD
Requirement	/req/xsd-xml-rules/ISO-schematron
Requirement	/req/xsd-xml-rules/iso8601-time
Requirement	/req/xsd-xml-rules/time-zone
Requirement	/req/xsd-xml-rules/swe-types
Requirement	/req/xsd-xml-rules/identifier
Recommendation	/req/xsd-xml-rules/byrefproperty
Recommendation	/req/xsd-xml-rules/xlink-title
Recommendation	/req/xsd-xml-rules/vocabulary-reference

ISO-19136_2007 provides a mapping between UML classifiers and XSD entities. All XSD types and elements must be created following those mapping rules. This specification considers the XSD files (the schema files) to be normative (they contain the official interpretation of 19136 conversion of the UML classifiers into XML).

/req/xsd-xml-rules/W3C_XSD	All elements and attributes in a namespace SHALL validate according to
	W3C XSD rules encoded in the xsd file associated with this namespace
	and its dependencies.

Other rules, that can't be expressed in XSD, are provided as schematron rules. As the XSD files, schematron rules files are considered normative.

/req/xsd-xml-rules/ISO- schematron	All elements and attributes covered by this specification SHALL pass schematron validation rules in http://schemas.opengis.net/gwml/2.0/xml-
	rules.sch

The date-time formats will conform to ISO standards. Although this is already a GML 3.2 encoding rule (clause 14.2.2.7), this format shall also be used in any string that does not attempt to validate the date time structure.

/req/xsd-xml-rules/iso8601-	All date-time elements SHALL be encoded using ISO8601 extended time
time	format

Note that this precludes the use of time-coordinate systems such as UNIX time. This is specified in order to be maximally consistent with WML2 requirements. The time zone will be included in the time element.

/req/xsd-xml-rules/time-zone	The value of each time element SHALL include a time zone definition
	using a signed 4-digit character or a 'Z' to represent Zulu or Greenwich
	Mean Time (GMT). This is defined by the following regular expression:
	(Z [+-]HH:MM)

Greenwich Mean Time (GMT or Zulu)

Some SWE Common types are restricted to avoid ambiguity.

/req/xsd-xml-rules/swe- types	When using the SWE Common types, the following elements SHALL not be used: swe:quality (AbstractSimpleComponentType), swe:nilValues
	(AbstractSimpleComponentType), swe:constraint (QuantityType, QuantityRangeType, CategoryType). The attributes 'optional' and 'updatable' from the base type 'AbstractDataComponent' SHALL also not be used.

10.1.1 Identifier

A feature that can be accessed through Linked Data using a resolvable HTTP URI must use this HTTP URI as its global unique identifier. In GML, this shall be encoded using gml:identifier and code space = "http://www.ietf.org/rfc/rfc2616". In other words, the gml:identifier shall point to a representation of itself.

/req/xsd-xml-rules/identifier	A resolvable resource SHALL expose its resolvable HTTP URI as a gml:identifier AND use http://www.ietf.org/rfc/rfc2616 for the codeSpace
	value.

Example of a feature that exposes its resolvable HTTP URI as a globally unique identifier.

10.1.2 By-Reference properties

Properties can be constrained to be by-reference only, or either inline or by-reference. For a by-reference property that refers to an external feature, the reference shall be resolvable over the web. The reference shall be either a resolvable HTTP URI that might also match the feature's globally unique identifier (see /req/gwml2-core/identifier) or an HTTP request (for instance, a WFS GetFeature with the stored query "urn:ogc:def:query:OGC-WFS::GetFeatureById") to the a representation of the feature in GML.

```
/req/xsd-xml-rules/byrefproperty A reference to an external feature SHOULD be resolvable to a GML representation of the feature
```

```
(...)
<gwml2:gwAquiferSystemPart
xlink:href="http://environment.data.gov.au/groundwater/feature/hydrogeologicalu
nit/hgu.nsw.5" xlink:title="Stuarts Point - Lower Quaternary Sands"/>
(...)
```

Note that elements under GWML2 namespaces can be mixed with other namespaces. For example, this specification does not have a dependency to WFS, but GWML can be serialised in a WFS document, along with features from other domains. Failure to validate such a document does not necessarily mean that the GWML XML requirements are not met, as other external indirect instances might fail. Therefore, this requirement class only addresses instances of GWML in an XML document.

All property by reference using xlink:href should provide a human readable label in xlink:title.

/req/xsd-xml-rules/xlink-title	If an xlink:href is used to reference a controlled vocabulary item, the
	xlink:title attribute SHOULD encode a text label of the referenced item.

Example of a casing material showing the use of xlink:href (/req/xsd-xml-rules/vocabulary-references) and xlink:title (/req/xsd-xml-rules/xlink-title):

```
<gwml2wc:casingMaterial
xlink:href="http://www.sandre.eaufrance.fr/?urn=urn:sandre:donnees:154::CdElement:5:::r
eferentiel:3.1:xml" xlink:title="PVC"/>
```

Vocabulary references for all classes of stereotype «CodeList» are implemented as gml:Reference using xlink:href and ought to be a resolvable URI in the form of an HTTP URL.

/req/xsd-xml-	A resolvable HTTP URL SHOULD be used in an xlink:href when specifying
rules/vocabulary-reference	references to vocabulary (CodeList) items.

10.2 Requirement class: GWML2-Main XML encoding

Requirements class	/req/gwml2-main-xsd
Target type	XML data document
Name	Main xml encoding
Dependency	/req/xsd-xml-rules
Dependency	GeoSciML/GeologicUnit
Dependency	ISO-19115
Dependency	/req/gwml2-main-uml
Requirement	/req/gwml2-main-xsd/xsd
Requirement	/req/gwml2-main-xsd/observed-unit-fluid-property-foi
Requirement	/req/gwml2-main-xsd/observed-unit-void-property-foi
Requirement	/req/gwml2-main-xsd/managementArea

All xml elements under namespace http://www.opengis.net/gwml-main/2.1 must validate against the schema located at http://schemas.opengis.net/gwml/2.1/gwml2-main.xsd.

/req/gwml2-main-xsd/xsd	All the elements and types under namespace "http://www.opengis.net/gwml-main/2.1" SHALL validate with schema located at
	http://schemas.opengis.net/gwml/2.1/gwml2-main.xsd

OM_Measure values, used as property values in GW_UnitFluidProperty must identify the instance of GW_HydrogeoUnit at the gwFluidBodyUnit end of the association between this feature and the GW_FluidProperty.

/req/gwml2-main- xsd/observed-unit-fluid- property-foi	All OM_Measurement:featureOfInterest for OM_Measurement properties of one coherent GW_UnitFluidProperty instance SHALL reference the same feature as GW_UnitFluidProperty/gwFluidBodyUnit.
--	--

```
<?xml version="1.0" encoding="UTF-8"?>
<gwml2:GW Aquifer gml:id="aq.1">
```

```
<gsmlgu:geologicUnitType</pre>
xlink:href="http://www.opengis.net/def/gwml/2.0/geologicunitype/aquifer_unit"
xlink:title="Aquifer" xsi:type="gwml2:AquiferPropertyType"/>
       <!-- (...) -->
       <gwml2:gwUnitFluidBody>
               <gwml2:GW UnitFluidProperty>
                      <gwm12:gwYield>
                              <om:OM Observation gml:id="aq.1.fp.1">
                                      <om:phenomenonTime>
                                             <gml:TimeInstant gml:id="aq.1.fp.1.ti.1">
       <gml:timePosition>2015/7/28T12:00:00Z/gml:timePosition>
                                             </gml:TimeInstant>
                                      </om:phenomenonTime>
                              <!-- (...) -->
                                      <om:featureOfInterest xlink:href="#aq.1"</pre>
xlink:title="aquifer 1"/>
                              <!-- (...) -->
                              </om:OM Observation>
                      </gwml2:gwYield>
                      <gwml2:gwUnitFluidBody xlink:href="http://resource.org/id/fluid-</pre>
body/fb1" xlink:title="fluid body f1"/>
                      <gwml2:gwFluidBodyUnit xlink:href="#aq.1" xlink:title="aquifer</pre>
1"/>
               </gwml2:GW UnitFluidProperty>
       </gwml2:gwUnitFluidBody>
</gwml2:GW Aquifer>
```

OM_Measure values, used as property values in GW_UnitVoidProperty must identify the instance of GW_HydrogeoUnit at the gwVoidUnit end of the association between this feature and the GW_VoidProperty.

/req/gwml2-mainxsd/observed-unit-voidproperty-foi All OM_Measurement:featureOfInterest for OM_Measurement properties of one coherent GW_UnitVoidProperty instance SHALL reference the same feature as GW_UnitVoidProperty/gwVoidUnit.

```
<?xml version="1.0" encoding="UTF-8"?>
<gwml2:GW_AquiferSystem gml:id="as.1">
       <!-- (...) -->
       <gwml2:gwUnitVoid>
               <gwml2:GW_UnitVoidProperty gml:id="v1">
                      <gwml2:gwPorosity>
                              <om:OM_Observation gml:id="aq.1.fp.1">
                                     <om:phenomenonTime>
                                             <gml:TimeInstant gml:id="aq.1.fp.1.ti.1">
       <gml:timePosition>2015/7/28T12:00:00Z/gml:timePosition>
                                             </gml:TimeInstant>
                                     </om:phenomenonTime>
                                     <!-- (...) -->
                                     <om:featureOfInterest xlink:href="#as.1"</pre>
xlink:title="Aquifer System 1"/>
                                     <!-- (...) -->
```

10.3 Requirement class: GWML2-Constituent XML encoding

Requirements class	/req/gwml2-constituent-xsd
Target type	XML data document
Name	Constituent xml encoding
Dependency	/req/xsd-xml-rules
Dependency	/req/gwml2-constituent
Requirement	/req/gwml2-constituent-xsd /xsd

All xml elements under namespace http://www.opengis.net/gwml-constituent/2.1 must validate with the schema located at http://schemas.opengis.net/gwml/2.1/gwml2-constituent.xsd.

/req/gwml2-constituent-	All the elements and types under namespace "http://www.opengis.net/gwml-
xsd /xsd	constituent/2.1" SHALL validate with schema located at
	http://schemas.opengis.net/gwml/2.1/gwml2-constituent.xsd

10.4 Requirement class: GWML2-Flow XML encoding

Requirements class	/req/gwml2flow-xsd
Target type	XML data document
Dependency	/req/xsd-xml-rules
Dependency	/req/gwml2-flow
Requirement	/req/gwml2flow-xsd /xsd

All xml elements under namespace http://www.opengis.net/gwml-flow/2.1 must validate with the schema located at http://schemas.opengis.net/gwml/2.1/gwml2-flow.xsd.

/req/gwml2-flow-xsd /xsd	All the elements and types under namespace "http://www.opengis.net/gwml-
	flow/2.1" SHALL validate with schema located at
	http://schemas.opengis.net/gwml/2.1/gwml2-flow.xsd

10.5 Requirement class: GWML2-Well XML encoding

Requirements class	/req/gwml2-well-xsd
Target type	XML data document
Dependency	/req/xsd-xml-rules
Dependency	/req/gwml2-construction-xsd
Dependency	/req/gwml2-well
Requirement	req/gwml2-well-xsd-/xsd
Requirement	/req/gwml2-well-xsd/origin-elevation
Requirement	/req/gwml2-well-xsd/waterwell-elevationCRS
Requirement	/req/gwml2-well-xsd/waterwell-CRS-uom
Requirement	/req/gwml2-well-xsd/waterwell-shapeCRS
Requirement	/req/gwml2-well-xsd/obs-relative-pos-spatial-reference
Requirement	/req/gwml2-well-xsd/waterwell-observation-fromparam
Requirement	/req/gwml2-well-xsd/waterwell-observation-toparam
Requirement	/req/gwml2-well-xsd/waterwell-sf-spatial-reference
Requirement	/req/gwml2-well-xsd/waterwell-sf-fromparam
Requirement	/req/gwml2-well-xsd/waterwell-sf-toparam
Requirement	/req/gwml2-well-xsd/well-geology
Requirement	/req/gwml2-well-xsd/log-coverage
Requirement	/req/gwml2-well-xsd/log-depth-order
Requirement	/req/gwml2-well-xsd/monitoring-elevationCRS
Requirement	/req/gwml2-well-xsd/monitoring-elevation-uom

All xml elements under namespace http://www.opengis.net/gwml-well/2.1 must validate with the schema located at http://schemas.opengis.net/gwml/2.1/gwml2-well.xsd.

/req/gwml2-well-xsd/xsd	All the elements and types under namespace "http://www.opengis.net/gwml-well/2.1" SHALL validate with schema located at http://schemas.opengis.net/gwml/2.1/gwml2-well.xsd

Well must provide an origin elevation as a reference for relative positions along the borehole path.

/req/gwml2-well-xsd/origin- elevation	There SHALL be a gwWellReferenceElevation: Elevation:elevationType with a xlink;href equal to "http://www.opengis.net/reg/gwml2-
	well/origin_elevation"

Elevation geometries must have a relevant vertical 1D srsName.

/req/gwml2-well- xsd/waterwell-elevationCRS gwWellReferenceElevation:Elevation:elevation @srsName SHALL conta a 1D vertical SRS	in
---	----

```
/req/gwml2-well-xsd/waterwell-CRS-uom

gwWellReferenceElevation:Elevation:elevation @srsName datum units and coordinate reference system SHALL be the same as the /req/xsd-gwml-well/waterwell-shapeCRS units and coordinate reference system of the vertical axis
```

Examples of reference elevations (measured using different methods); note, one of them is designated as the origin ('reference') elevation for relative positions:

```
<gwml2w:gwWellReferenceElevation>
       <gwml2w:Elevation>
               <gwml2w:elevation srsDimension="1"</pre>
srsName="http://www.opengis.net/def/crs/EPSG/0/5711" uomLabels="m
AHD">139.06</gwml2w:elevation>
               <gwml2w:elevationAccuracy</pre>
xlink:href="http://www.opengis.net/def/nil/OGC/0/unknown" xlink:title="unknown"/>
               <gwml2w:elevationType</pre>
xlink:href="http://www.bom.gov.au/water/groundwater/ngis/elevation-type/natural-ground-
surface" xlink:title="natural ground surface"/>
               <gwml2w:elevationMeasurementMethod</pre>
xlink:href="http://www.bom.gov.au/water/groundwater/ngis/elevation-method/dem"
xlink:title="Digital Elevation Model"/>
       </gwml2w:Elevation>
</gwml2w:gwWellReferenceElevation>
<gwml2w:gwWellReferenceElevation>
       <gwml2w:Elevation>
               <gwml2w:elevation srsDimension="1"</pre>
srsName="http://www.opengis.net/def/crs/EPSG/0/5711" uomLabels="m
AHD">139.06</gwml2w:elevation>
               <gwml2w:elevationAccuracy</pre>
xlink:href="http://www.opengis.net/def/nil/OGC/0/unknown" xlink:title="unknown"/>
               <gwml2w:elevationType</pre>
xlink:href="http://www.bom.gov.au/water/groundwater/ngis/elevation-type/reference-
elevation" xlink:title="reference elevation"/>
               <gwml2w:elevationMeasurementMethod</pre>
xlink:href="http://www.bom.gov.au/water/groundwater/ngis/elevation-method/dem"
xlink:title="Digital Elevation Model"/>
       </gwml2w:Elevation>
</gwml2w:gwWellReferenceElevation>
```

10.5.1 Well shape

The CRS of the shape must be a 3D CRS that is coherent with the planar CRS of gwWellLocation and the elevation CRS of origin Elevation.

```
/req/gwml2-well-
xsd/waterwell-shapeCRS

GW_Well:shape @srsName SHALL contain a 3D SRS.
```

Example of a well shape represented as a vertical line, using a relevant srsName:

10.5.1.1 Observations

Any observation that is positioned relative to a geometry, such as well or borehole path, SHALL identify the geometry as a spatial reference.

/req/gwml2-well-xsd/obs-relative- pos-spatial-reference	Any OM_Observation that is positioned relative to a GM_Curve SHALL provide this geometry using a om:NamedValue with the name
	http://www.opengis.net/req/gwml2-well/waterwell-observation- spatial-refenrece and a value of type gml:GM_Curve

The relative position of the observation must be encoded in the om:parameter using a specific encoding.

/req/gwml2-well-xsd/waterwell- observation-fromparam	The closest boundary of the interval, the "from" distance, SHALL be encoded in a om:NamedValue with the name http://www.opengis.net/req/gwml2-well/waterwell-observation-fromParam and a value of type swe:Quantity
/req/gwml2-well-xsd/waterwell- observation-toparam	The farthest boundary of the interval, the "to" distance, SHALL be encoded in a om:NamedValue with the name http://www.opengis.net/req/gwml2-well/waterwell-observation-toParam and a value of type swe:Quantity

Example of Observation positioned along the path of a bore:

```
<om:OM_Observation gml:id="feduni.borehole.observation.51409.44574.32328">
       <gml:identifier</pre>
codeSpace="http://www.ietf.org/rfc/rfc2616">http://groundwater.victoria.com.au/feature/
observation/feduni.borehole.observation.51409.44574.32328</gml:identifier>
       <om:phenomenonTime>
               <gml:TimeInstant gml:id="feduni.borehole.observation.time.51409.44574">
                      <gml:timePosition>1997-07-14+12:00:00/gml:timePosition>
               </gml:TimeInstant>
       </om:phenomenonTime>
       <om:resultTime xlink:href="#feduni.borehole.observation.time.51409.44574"/>
       <om:procedure xlink:title="PUM"/>
       <om:parameter>
               <om:NamedValue>
                      <om:name xlink:href="http://www.opengis.net/req/gwml2-well/waterwell-</pre>
observation-fromParam " xlink:title="from"/>
                      <om:value xsi:type="swe:QuantityPropertyType">
                              <swe:Quantity>
```

```
<swe:uom
xlink:href="http://qudt.org/vocab/unit#Meter" xlink:title="metre"/>
                                      <swe:value>10.5</swe:value>
                              </swe:Quantity>
                       </om:value>
               </om:NamedValue>
       </om:parameter>
       <om:parameter>
               <om:NamedValue>
                      <om:name xlink:href="http://www.opengis.net/reg/gwml2-well/waterwell-</pre>
observation-toParam" xlink:title="to"/>
                      <om:value xsi:type="swe:QuantityPropertyType">
                              <swe:Quantity>
                                      <swe:uom
xlink:href="http://qudt.org/vocab/unit#Meter" xlink:title="metre"/>
                                      <swe:value>10.6</swe:value>
                              </swe:Quantity>
                       </om:value>
               </om:NamedValue>
       </om:parameter>
<om:parameter>
                              <om:NamedValue>
                                      <om:name
xlink:href="http://www.opengis.net/req/gw_well/waterwell-observation-spatial-reference"
xlink:title="geometry"/>
                                      <om:value xsi:type="gml:GeometryPropertyType"</pre>
xlink:href="# feduni.borehole.51409.shape.1"/>
                              </om:NamedValue>
                       </om:parameter>
       <om:observedProperty</pre>
xlink:href="http://environment.data.gov.au/def/property/pH_water" xlink:title="pH"/>
       <om:featureOfInterest xlink:href="#feduni.borehole.51409"/>
       (...)
</om:OM Observation>
```

10.5.1.2 Related Sampling Feature positioned along well path

Any sampling feature that is positioned along the well path shall encode a relative position in sams:parameters.

/req/gwml2-well-xsd/waterwell-sf- spatial-reference	A SF_SamplingFeature that is positioned relative to a psth SHALL provide the geometry in a om:NamedValue with the name
	http://www.opengis.net/req/gwml2-well-xsdl/waterwell_sf_soatial-reference and a value of type gml:GM_Curve

If included, the relative positions along the GW_Well shall be encoded using NamedValue.

/req/gwml2-well-xsd/waterwell-sf- fromparam	The closest boundary of the interval , the "from" distance, SHALL be encoded in a om:NamedValue with the name http://www.opengis.net/req/gwml2-well-xsd/waterwell-sf-fromParam and a value of type swe:Quantity
/req/gwml2-well-xsd/waterwell-sf-	The farthest boundary of the interval , the "to" distance, SHALL be

toparam	encoded in a om:NamedValue with the name
	http://www.opengis.net/req/gwml2-well-xsd/waterwell-sf-toParam and
	a value of type swe:Quantity

Example of a related sampling feature (the parent feature is a GW Well):

```
<sam:relatedSamplingFeature>
       <sam:SamplingFeatureComplex>
               <sam:role xlink:href="http://www.opengis.net/def/gwml/role/waterSample"</pre>
xlink:title="Water sample"/>
               <sam:relatedSamplingFeature>
                      <spec:SF_Specimen gml:id="spc.1">
                              (...)
                              <sam:parameter>
                                     <om:NamedValue>
                                             <om:name
xlink:href="http://www.opengis.net/req/gwml2-well-xsd /waterwell-sf-fromParam"
xlink:title="from"/>
                                             <om:value
xsi:type="swe:QuantityPropertyType">
                                                     <swe:Quantity>
                                                            <swe:uom
xlink:href="http://www.opengis.net/def/uom/UCUM/0/m" xlink:title="metre" code="m"/>
                                                            <swe:value>8.12</swe:value>
                                                     </swe:Quantity>
                                             </om:value>
                                     </om:NamedValue>
                              </sam:parameter>
                              <sam:parameter>
                                     <om:NamedValue>
                                             <om:name
xlink:href="http://www.opengis.net/req/gwm12-well-xsd/waterwell-sf-toParam"
xlink:title="to"/>
                                             <om:value
xsi:type="swe:QuantityPropertyType">
                                                    <swe:Quantity>
                                                            < swe:uom
xlink:href="http://www.opengis.net/def/uom/UCUM/0/m" xlink:title="metre" code="m"/>
                                                            <swe:value>8.4</swe:value>
                                                     </swe:Quantity>
                                             </om:value>
                                     </om:NamedValue>
                              </sam:parameter>
<sam:parameter>
                                     <om:NamedValue>
                                             <om:name
xlink:href="http://www.opengis.net/req/gwm12-well--xsd/waterwell-sf-spatial-reference"
xlink:title="to"/>
                                             <om:value
xsi:type="gml:GeometryPropertyType" xlink:href="#well.path.1" />
                                     </om:NamedValue>
                              </sam:parameter>
       (...)
                      </spec:SF Specimen>
               </sam:relatedSamplingFeature>
       </sam:SamplingFeatureComplex>
</sam:relatedSamplingFeature>
```

10.5.1.3 Geology Log

This specification forbids the use of relatedObservation to link a GW_Well to a GW GeologyLog, the property gwWellGeology must be used.

/req/gwml2-well-xsd/well-geology	GW_Well SHALL not be associated with GW_GeologyLog using
	om:relatedObservation

The geologic log is encoded as a GW GeologyLogCoverage.

/req/gwml2-well-xsd/log-coverage	The XML element om:result of GW_GeologyLog SHALL have a data type GW_GeologyLogCoverage
	data type GW_GeologyLogCoverage

The from Depth value must be less than or equal to the to Depth value.

/req/gwml2-well-xsd/log-depth- order	For any given value where both fromDepth and toDepth are non- null, the value of gww:fromDepth/swe:Quantity/swe:Value SHALL be less than or equal to gww:toDepth/swe:Quantity/swe:Value	
	be less than or equal to gww.toDepth/swe.Qualitity/swe.value	l
		order null, the value of gww:fromDepth/swe:Value SHALL

```
<gwm12w:GW GeologyLogCoverage</pre>
gml:id="borehole.INDIANA.USGS.403836085374401.lithology.coverage">
       <gwml2w:element>
               <gwm12w:LogValue>
                      <gwm12w:fromDepth>
                              <swe:Quantity>
                                     <swe:uom
xlink:href="http://qudt.org/vocab/unit#Foot" xlink:title="foot" code="ft"/>
                                     <swe:value>0</swe:value>
                              </swe:Quantity>
                      </gwml2w:fromDepth>
                      <gwml2w:toDepth>
                              <swe:Quantity>
                                     <swe:uom
xlink:href="http://qudt.org/vocab/unit#Foot" xlink:title="foot" code="ft"/>
                                     <swe:value>9</swe:value>
                              </swe:Quantity>
                      </gwml2w:toDepth>
                      <gwml2w:value>
                              <swe:DataRecord</pre>
definition="http://www.opengis.net/def/gwml/2.1/datarecord/earthMaterial">
                                     <swe:field name="major_lithology">
                                             <swe:Category
definition="http://www.opengis.net/def/gwml/2.0/observedProperty/earthMaterial">
       <swe:identifier>http://cida.usgs.gov/groundwater/def/lithology/CLAY</swe:identif</pre>
ier>
                                                     <swe:value>CLAY</swe:value>
                                             </swe:Category>
                                     </swe:field>
```

10.5.2 Monitoring Sites

Monitoring site elevation geometry must have a relevant vertical 1D srsName.

/req/gwml2-well-xsd/monitoring- elevationCRS	GW_MonitoringSite:gwSiteReferenceElevation/Elevation:elevation@srsName SHALL contain a vertical SRS.
---	--

/req/gwml2-well-xsd/monitoring- elevation-uom	GW_MonitoringSite:gwSiteReferenceElevation/Elevation:elevation @srsName datum units and coordinate system SHALL be the same as the /req/gwml2-well-xsd/monitoring-elevationCRS units and coordinate system vertical axis
--	---

10.6 Requirement class: GWML2-WellConstruction XML encoding

Requirements class	/req/gwml2-construction-xsd
Target type	XML data document
Dependency	/req/xsd-xml-rules
Dependency	/req/gwml2-construction
Requirement	/req/gwml2-construction-xsd/xsd
Requirement	/req/gwml2-construction-xsd/collar-elevationCRS
Requirement	/req/gwml2-construction-xsd/depth-order

All xml elements under namespace http://www.opengis.net/gwml-construction/2.1 must validate with the schema located at http://schemas.opengis.net/gwml/2.1/gwml2-wellconstruction.xsd.

/req/gwml2-construction-xsd/xsd	All the elements and types under namespace "http://www.opengis.net/gwml-construction/2.1" SHALL validate with
	the schema located at http://schemas.opengis.net/gwml/2.1/gwml2-wellconstruction.xsd

BoreCollar:collarElevation must have a relevant vertical 1D srsName.

/req/gwml2-construction-xsd/xsd	BoreCollar:collarElevations SHALL had a relevant vertical srsName

/req/gwml2-construction- xsd/depth-order	Each Borehole SHALL have one bholeHeadworks/BoreCollar:collarElevationType @xlink:href = "http://www.opengis.net/req/gwml2-construction/construction origin elevation
	ochowa data i woon ou doubli_ong.ii_orovation

Example Borehole BoreCollar and collarElevationType encodings:

```
</gwml2wc:Borehole>
       <gwml2wc:bholeHeadworks>
      <gwml2wc:BoreCollar gml:id="borehole.construction.nsw.10019168.collar">
                      <gwml2wc:collarElevation axisLabels="m AHD" srsDimension="1"</pre>
srsName="http://www.opengis.net/def/crs/EPSG/0/5711"
uomLabels="metre">139.06/gwml2wc:collarElevation>
               <gwml2wc:collarElevationType</pre>
xlink:href="http://www.opengis.net/req/gwml2-
construction/construction origin elevation"/>
                      <gwml2wc:collarHeadworkType</pre>
xlink:href="http://www.opengis.net/def/nil/OGC/0/missing" xlink:title="missing"/>
                      <gwml2wc:collarLocation>
                              <pml:Point</pre>
gml:id="borehole.construction.nsw.10019168.location" srsDimension="2"
srsName="http://www.opengis.net/def/crs/EPSG/0/4283">
                                      <pml:pos>-35.50485492957156
146.2265360498699</gml:pos>
                              </gml:Point>
                      </gwml2wc:collarLocation>
                      <gwml2wc:bholeDetails</pre>
xlink:href="http://environment.data.gov.au/groundwater/feature/borehole/nsw.10019168"/>
      </gwml2wc:BoreCollar>
       </gwml2wc:bholeHeadworks>
</gwml2wc:Borehole>
```

Construction element "from" value must be less than or equal to the "to" value.

	y given value where both "from" and "to" are non-null, the value com/swe:Quantity/swe:Value SHALL be less or equal to
--	---

	bh:to/swe:Quantity/swe:Value
--	------------------------------

10.7 Requirement class: GWML2-Well-Vertical XML encoding (profile)

Requirements class	/req/gwml2-vertical-well-xsd	
Target type	XML data document	
Dependency	/req/gwml2well-xsd	
Dependency	/req/gwml2-vertical-well	
Requirement	/req/gwml2-vertical-well-xsd/waterwell-shape	
Requirement	/req/gwml2-vertical-well-xsd/endvertex	

Vertical wells are represented as simple gml:Curve, made of a single Segment having only 2 coordinates.

/req/gwml2-vertical-well-xsd/waterwell-shape The sams:shape value of a vertical GW_Well SHALL be of type gm consisting of a single segment of type LineStringSegment, containing vertices
--

Example of a 3D vertical curve:

The first vertex (v0) of the LineStringSegment must have the same planar coordinate as the last vertex (v1).

/req/gwml2-vertical-well-xsd/endvertex	The first vertex of the LineStringSegment SHALL have the same
	planar (x,y) coordinate as the last vertex.

10.8 Requirement class: GeologicLog XML encoding

This requirement class specifies the requirements for encoding Geologic Logs

Requirements class	/req/gwml2-well-log-xsd	
Target type	XML data document	
Dependency	/req/gwml2-well-log-xsd	
Dependency	http://www.opengis.net/spec/SWE/2.0/req/xsd-record-components	
Recommendation	/req/xsd-gwml-well-log/log-definition	

Log values are encoded as swe:DataRecord, which is an encoding of ISO 11404 Record. It is a composite datatype made of 1 to many fields that are defined along with the instance (not by the XSD). DataRecord allows any collection of fields of any SWE AbstractDataComponent.

The DataRecord definition URI defines the structure of the data record and the semantics of the fields. This specification recommends that the definition be controlled by a community with specific use cases to address.

/req/xsd-gwml-well-log/log- definition	The definition of a DataRecord and the fields that compose it SHOULD have a defining URI governed by an appropriate community

Example of a complete gwWellGeology/GW_GeologyLog for geologic units illustrating how swe:DataRecord/definition specifies the field and DataRecord content for the log.

```
<gwm12w:gwWellGeology>
       <gwml2w:GW_GeologyLog gml:id="borehole.qld.14483A.1.1.stratigraphy">
               <gml:identifier</pre>
codeSpace="http://www.ietf.org/rfc/rfc2616">http://environment.data.gov.au/groundwater/
feature/stratigraphy-log.qld.14483A.1.1</gml:identifier>
               <om:phenomenonTime</pre>
xlink:href="http://www.opengis.net/def/nil/OGC/0/unknown" xlink:title="unknown"/>
               <om:resultTime xlink:href="http://www.opengis.net/def/nil/OGC/0/unknown"</pre>
xlink:title="unknown"/>
               <om:procedure xlink:href="http://www.opengis.net/def/nil/OGC/0/unknown"</pre>
xlink:title="unknown"/>
               <om:observedProperty xlink:href="http://</pre>
resource.gwml.org/def/gwml/2.0/observedProperty/hydrostratigraphy"
xlink:title="hydrostratigraphy"/>
               <om:featureOfInterest</pre>
xlink:href="http://environment.data.gov.au/groundwater/feature/borehole/qld.14483A"/>
               <om:result>
                       <gwml2w:GW GeologyLogCoverage</pre>
gml:id="borehole.qld.14483A.1.1.stratigraphy.coverage">
                              <gwml2w:element>
                                      <gwml2w:LogValue>
                                              <gwml2w:fromDepth>
                                                     <swe:Quantity>
                                                             <swe:uom
xlink:href="http://qudt.org/vocab/unit#Meter" xlink:title="metre" code="m"/>
                                                             <swe:value>0.00</swe:value>
                                                     </swe:Quantity>
                                              </gwml2w:fromDepth>
                                              <gwml2w:toDepth>
                                                     <swe:Quantity>
                                                             <swe:uom
xlink:href="http://qudt.org/vocab/unit#Meter" xlink:title="metre" code="m"/>
                                                             <swe:value>14.02</swe:value>
                                                      </swe:Quantity>
                                              </gwml2w:toDepth>
                                              <gwml2w:value>
                                                      <swe:DataRecord</pre>
definition="http://resource.gwml.org/def/gwml/2.0/datarecord/geologicUnit">
```

```
<swe:field name="geologic"</pre>
unit">
                                                                    <swe:Category
definition="http://resource.gwml.org/def/gwml/2.0/observedProperty/hydrostratigraphy">
       <swe:identifier>http://environment.data.gov.au/groundwater/feature/hydrogeologic
unit/hgu.1079</swe:identifier>
       <swe:description>Lockyer Creek alluvium</swe:description>
                                                                           <swe:codeSpace
xlink:href="http://www.bom.gov.au/water/groundwater/hydrogeologicunit"/>
       <swe:value>Lockyer Creek alluvium</swe:value>
                                                                    </swe:Category>
                                                            </swe:field>
                                                     </swe:DataRecord>
                                             </gwml2w:value>
                                     </gwml2w:LogValue>
                              </gwml2w:element>
            <gwml2w:element>{more gwml2w:elements here}/gwml2w:element>
                      </gwml2w:GW GeologyLogCoverage>
               </om:result>
               <gwml2w:startDepth>
                      <swe:Quantity>
                              <swe:uom xlink:href="http://qudt.org/vocab/unit#Meter"</pre>
xlink:title="metre" code="m"/>
                              <swe:value>0</swe:value>
                      </swe:Quantity>
               </gwml2w:startDepth>
               <gwm12w:endDepth>
                      <swe:Quantity>
                              <swe:uom xlink:href="http://qudt.org/vocab/unit#Meter"</pre>
xlink:title="metre" code="m"/>
                              <swe:value>57</swe:value>
                      </swe:Ouantity>
               </gwml2w:endDepth>
       </gwml2w:GW GeologyLog>
</gwml2w:gwWellGeology>
```

10.9 Requirement class: Aquifer test XML encoding

Requirements class	req/gwml2-aquifer-test-xsd	
Target type	XML data document	
Dependency	/req/xsd-xml-rules	
Dependency	/req/gwml-aquifer-test	
Dependency	http://www.opengis.net/spec/SWE/2.0/req/xsd-record-components	
Requirement	/req/gwml2-aquifer-test/xsd	
Requirement	/req/gwml2-aquifer-test-xsd/sampledfeature	
Requirement	/req/gwml2-aquifer-test-xsd/testfeature	
Requirement	/req/gwml2-aquifer-test-xsd/observationfeature	
Requirement	/req/gwml2-aquifer-test-xsd/observation-role	
Requirement	/req/gwml2-aquifer-test-xsd/timeseries	
Requirement	/req/gwml2-aquifer-test/timeseries-datarecord	

All xml elements under namespace http://www.opengis.net/gwml-aquifertest/2.1 must validate with the schema located at http://schemas.opengis.net/gwml/2.1/gwml2-aquifertest.xsd.

/req/gwml2-aquifer-test/xsd	All the elements and types under namespace "http://www.opengis.net/gwml-aquifertest/2.1" SHALL validate with schema
	located at http://schemas.opengis.net/gwml/2.1/gwml2-aquifertest.xsd

XML encoding conforms to O&M XML encoding (10-025r1), sweCommon (08-094r1) and WaterML 2.0 encoding (10-126 r4). This extension introduces a single new class with no new property or association.

Note that, while O&M (OGC 10-004r3) proposes subtypes of (abstract)

- **SF_SpatialSamplingFeature**, based on their geometries (SF_SamplingPoint, SF_SamplingCurve, etc.), the XML encoding does not materialise any classes for these sub types, but maps (OGC 10-025r1) them all to a concrete
- **SF_SpatialSamplingFeature**. The sub types are "soft types" and reported using sam:type property. This property is an XML encoding artefact from 10-025r1 and is not described in the conceptual model (10-004r3).

```
<gwml2at:GW AquiferTest xmlns:gwml2at="http://www.opengis.net/gwml-aquifertest/2.1"</pre>
xmlns:sf="http://www.opengis.net/samplingSpatial/2.0"
xmlns:swe="http://www.opengis.net/swe/2.0" xmlns:om="http://www.opengis.net/om/2.0"
xmlns:gmd="http://www.isotc211.org/2005/gmd" xmlns:gml="http://www.opengis.net/gml/3.2"
xmlns:sam="http://www.opengis.net/sampling/2.0" gml:id="pump.wit.63"
xmlns:xlink="http://www.w3.org/1999/xlink" xmlns:xsi="http://www.w3.org/2001/XMLSchema-
instance"
xsi:schemaLocation="http://www.opengis.net/gwml-aquifertest/2.1 http://ngwd-
bdnes.cits.nrcan.gc.ca/service/gwml/schemas/2.1/gwml2-aquifertest.xsd
http://www.opengis.net/samplingSpatial/2.0
http://schemas.opengis.net/samplingSpatial/2.0/spatialSamplingFeature.xsd">
       <gml:description>Multiple well pumping test using Thiems's method. Data from
The Netherland (from Kruseman & DeRitter, 2000). Pumping test done in Oude
Korendijk documented by Wit (1963).
       <gml:identifier codeSpace="http://www.ietf.org/rfc/rfc2616</pre>
">http://opengis.org/example/pumpingTest/wit63</gml:identifier>
       <gml:name codeSpace="urn:gwml2:example:name">wik63</pml:name>
       <gml:location>
               <gml:LocationString>Oude Korendijk//gml:LocationString>
       </gml:location>
       <sam:type xlink:href="http://www.opengis.net/def/samplingFeatureType/OGC-</pre>
OM/2.0/SF_SamplingSurface"/>
       <sam:sampledFeature</pre>
xlink:href="http://opengis.org/example/aquifer/OudeKorendijk" xlink:title="Oude
Korendijk aquifer"/>
</gwml2at:GW AquiferTest>
```

GW_AquiferTest, as a subtype of **SF_SpatialSamplingFeature**, inherits sam:type property.

The sampled feature of GW_AquiferTest SHALL be a reference to an instance of a GW_HydrogeoUnit

```
/req/gwml2-aquifer-test-xsd/sampledfeature

The sam:sampledFeature SHALL have a xlink:href to an instance of GW_HydrogeoUnit.
```

SF_SamplingFeatures that are test features, as defined in 9.9.3.2, shall be associated with the GW_AquiferTest using a SF_SamplingFeatureComplex, with the role's xlink:href set to http://resource.gwml.org/def/role/testFeature

```
/req/gwml2-aquifer-test-xsd/testfeature

SF_SamplingFeatureComplex roles that associates

GW_AquiferTest with test features SHALL have it's

xlink:href set to

http://resource.gwml.org/def/role/testFeature
```

SF_SamplingFeatures that are observation features, as defined in 9.9.3.2, shall be associated with the GW_AquiferTest using a SF_SamplingFeatureComplex, with the role's xlink:href set to http://resource.gwml.org/def/role/observationFeature

```
      /req/gwml2-aquifer-test-xsd/observationfeature
      SF_SamplingFeatureComplex roles that associates

      GW_AquiferTest with test features SHALL have it's xlink:href set to http://resource.gwml.org/def/role/observationFeature
```

OM_Observations are linked together using ObservationComplex in the specific case when new observations are derived from support observations. This specification imposes URI for those specifics roles.

```
/req/gwml2-aquifer-test-xsd/observation-role

Raw observations from the observation sampling feature SHALL be link to the test result observations using the roles defined in 9.9.3.4
```

```
<sam:relatedObservation>
             <om:OM_Observation gml:id="obs.wik63.1">
                    <om:relatedObservation>
                           <om:ObservationContext>
                                  <om:role</pre>
xlink:href="http://resource.gwml.org/def/role/supportObservation"
xlink:title="supporting Observation"/>
                                  <!--LINK TO TRANSMISSIVITY IN GWML2 -->
                                  <om:relatedObservation</pre>
xlink:href="http://example.gw.com/observations/00001" xlink:title="Accepted
Transmissivity for aquifer"/>
                           </om:ObservationContext>
                    </om:relatedObservation>
                    <om:phenomenonTime>
                           <gml:TimePeriod gml:id="tp.wik63.1">
                                  <gml:beginPosition>1963-07-
01T13:00:00Z</gml:beginPosition>
                                  <gml:endPosition>1963-07-
02T02:50:00Z</gml:endPosition>
                           </gml:TimePeriod>
                    </om:phenomenonTime>
                    <om:resultTime>
                           <gml:TimeInstant gml:id="ti.wik63.1">
                                  <!-- result valid at the end of the test -->
                                  <gml:timePosition>1963-07-
02T02:50:00Z</gml:timePosition>
                           </gml:TimeInstant>
                    </om:resultTime>
                    <om:procedure</pre>
xlink:href="http://resource.gwml.org/def/method/Thiem" xlink:title="Thiem
method"/>
                    <!-- this is one option to pump test related properties,
the other option is to have the procedure above to point to a full SensorML
description of the test -->
                    <!-- links to a combo of typical pumptest results -->
                    <om:observedProperty</pre>
xlink:href="http://resource.gwml.org/def/property/pumpTestProperties"
xlink:title="Pump test results"/>
                    <om:featureOfInterest xlink:href="#pump.wit.63"</pre>
xlink:title="Wit 63 Pump test"/>
                    <om:result>
                           <swe:DataRecord</pre>
definition="http://resource.gwml.org/def/property/pumpTestProperties"
id="le.1">
```

Observation results that are time series must be encoded with WaterML 2.0.

/req/gwml2-aquifer-test-xsd/timeseries	OM_Observation results that are timeseries SHALL be encoded as wml2:MeasurementTimeSeries (OGC 10-
	126)

Derived (or computed) observation results SHALL be encoded using swe:DataRecord XML encoding.

components)	/req/gwml2-aquifer-test/timeseries-datarecord	Derived or computed observations SHALL be encoded as swe:DataRecord as defined in 08-094r1 (http://www.opengis.net/spec/SWE/2.0/req/xsd-record-components)
-------------	---	--

Annex A: Conformance Class Abstract Test Suite (Normative)

A.1 Introduction

This test suite contains 7 conformance classes, including one abstract conformance class. Each test relates to one or more specific requirements, which are explicitly indicated in the description of the test.

A.2 Conformance classes – UML packages

A.2.1 Conformance class: GWML 2.0 core logical model (Abstract)

Conformance Class	/conf/gwml2-core	
Requirements	/req/gwml2-core	
Dependency	Urn:iso:dis:iso:19156:clause:A.1.1	
Test	/conf/gwml2-core/encoding	
	Requirement	/req/gwml2-core/encoding
	Test purpose	Ensure that all mandatory classes and properties are encoded
	Test method	Verify that the target implementation has all mandatory classes and properties implemented. If mandatory class or property are missing, the test fails
	Test type	Capability
Test	/conf/gwml2-core/quantities-uom	
	Requirement	/req/gwml2-core/quantities-uom
	Test purpose	Ensure that all properties of type swe:Quantity or om:OM_Measurement contain an xlink:href with a URI to a valid unit of measurement
	Test method	Visually inspect the target implementation and validate that all properties of type Quantity or Measurement report a unit of measurement
	Test type	Capability
Test	/conf/gwml2-core/codelist	
	Requirement	/req/gwml2-core/codelist
	Test purpose	Ensure that vocabularies used in the target implementation are managed in an external system
	Test method	Visually inspect the target implementation and validate that all properties that are identified as vocabularies use values that are managed in a subsystem independent from the target implementation

	Test type	Capability
		. ,
Test	/conf/gwml2-core/codelistURI	
	Requirement	/req/gwml2-core/codelistURI
	Test purpose	Ensure that URI used as vocabulary terms are resolvable using Linked Open Data principle
	Test method	Use a tool such as cURL to get the resource from the web. The server SHALL return a 303 or a 307 (HTTP 1.1) status response with one or more URL pointing to alternative format/languages.
	Test type	Capability
Test	/conf/gwml2-core/identifier	
	Requirement	/req/gwml2-core/identifier
	Test purpose	Ensure that the HTTP URI used as a globally unique identifier actually resolves to an instance of the feature using Linked Open Data principles
	Test method	For each feature that has a HTTP URI as a globally unique identifier, resolve the URI and inspect the result to see if it matches the same instance. Note, this conformance class does not imply any specific format, nor a single format
	Test type	Capability
Test	/conf/gwml2-core/feature	
	Requirement	/req/gwml2-core/feature
	Test purpose	Ensure that an instance of GWML 2.1 contains at least one valid GWML 2.1 element
	Test method	Inspect the instance and check that a GWML 2.1 element is correctly encoded.
	Test type	Capability

A.2.2 Conformance class: GWML 2.0 main logical model

Conformance Class	/conf/gwml2-main-uml	
Requirements	req/gwml2-main-uml	
Dependency	/conf/gwml2-core	
Dependency	/conf/gwml2-constituent	
Dependency	/conf/gwml2-flow	
Test	/conf/gwml2-main/observed-unit-fluid-property-foi	
	Requirement	/req/gwml2-main/observed-unit-fluid-property-foi
	Test purpose	Ensure that GW_UnitFluidProperty properties have featureOfInterest referring to the GW_HydrogeoUnit that owns the association with GW_FluidBody
	Test method	Check that each OM_Measurement instance that uses a property value for gwHydraulicConductivity, gwStorativity, gwTransmissivity or gwYield has a featureOfInterest that matches the gwFluidBodyUnit property
	Test type	Capability
Test	/conf/gwml2-main/observed-unit-void-property-foi	
	Requirement	/req/gwml2-main/observed-unit-void-property-foi
	Test purpose	Ensure that GW_UnitVoidProperty properties have featureOfInterest referring to the GW_HydrogeoUnit that owns the association with GW_HydrogeoVoid
	Test method	Check that each OM_Measurement instance that uses a property value for gwPermeability or gwPorosity has a featureOfInterest that matches the gwVoidUnit property
	Test type	Capability

A.2.3 Conformance class: GWML 2.0 constituent logical model

Conformance Class	/conf/gwml2-constituent
Requirements	/req/gwml2-constituent
Dependency	/conf/gwml2-core

A.2.4 Conformance class: GWML 2.0 flow logical model

Conformance Class	/conf/gwml2_flow
Requirements	/req/gwml2-flow
Dependency	/conf/gwml2-core

A.2.5 Conformance class: GWML 2.0 Well logical model

Conformance Class	/conf/gwml2-well	
Requirements	/req/ gwml2-well	
Dependency	/conf/gwml2-mail	n-uml
Test	/conf/gwml2-well/waterwell-elevationCRS	
	Requirement	/req/gwml2-well/waterwell-elevationCRS
	Test purpose	Ensure that the all Elevation elevation geometry has a 1D CRS where the units and reference system matches vertical axis of the well shape's CRS
	Test method	Check, for each well, Elevation instance and check the elevation geometry CRS identifier. Check that this identifier is a valid EPSG code in the EPSG database (http://epsg.io)
	Test type	Capability
Test	/conf/gwml2-well/waterwell-shape	
	Requirement	/req/gwml2-well/waterwell-shape
	Test purpose	Ensure that the shape is a 3D GM_Curve
	Test method	Check that the shape geometry has 3 coordinates and that it has a valid 3D CRS
	Test type	Capability
Test	/conf/gwml2-well/waterwell-shapeCRS	
	Requirement	/req/gwml2-well/waterwell-shapeCRS

		·	
	Test purpose	Ensure that the coordinate system of the shape, that is derived from the well position and the origin elevation, is a coherent and accepted CRS	
	Test method	Check in the EPSG database that a CRS made of the planar CRS of the gwWellLocation and the Elevation::elevation CRS, that correspond to /req/gwml2-well/origin_elevation, exists. Check that this is indeed the CRS reported by the geometry	
	Test type	Capability	
Test	/conf/gwml2-we	II/waterwell-observation-spatial-reference	
	Requirement	/req/gwml2-well/waterwell-observation-spatial-reference	
	Test purpose	Ensure that the reference geometry is encoded correctly in the NamedParameter of OM_Observation and is of the correct type	
	Test method	For each Observation that is positioned relative to bore path, check that the value of om:parameter has an instance of om::NamedParameter with two components; the name must be the string "gwml2-well/waterwell-observation-spatial-reference" and the value type is GM_Curve	
	Test type	Capability	
Test	/conf/gwml2-well/waterwell-observation-fromparam		
	Requirement	/req/gwml2-well/waterwell-observation-fromparam	
	Test purpose	Ensure that the "from" distance is encoded correctly in the NamedParameter of OM_Observation	
	Test method	For each Observation that is positioned relative to bore path, check that the value of om:parameter has an instance of om::NamedParameter with two components; the name must be the string "http://www.opengis.net/req/gwml2-well/waterwell-observation-fromparam." and the distance from the origin must be an instance of swe:Quantity, properly encoded according to /conf/gwml2-core/quantities-uom	
	Test type	Capability	
Test	/conf/gwml2-well/waterwell-observation-toparam		
	Requirement	/req/gwml2-well/waterwell-observation-toparam	
	Test purpose	Ensure that the "to" distance is encoded correctly in the NamedParameter of OM_Observation	
	Test method	For each Observation that is positioned relative to bore path, check that the value of om:parameter has an instance of om::NamedParameter with two components. the name must be the string "http://www.opengis.net/req/gwml2-well/waterwell-observation-toparam" and the distance from the origin must a instance of swe:Quantity, properly encoded according to /conf/gwml2-core/quantities-uom	
	Test type	Capability	
Test	/conf/gwml2-we	II/waterwell-sf-spatial-reference	
	Requirement	/req/gwml2-well/waterwell-sf-spatial-reference	

	Tool numass	
	Test purpose	Ensure that the reference geometry is encoded correctly in the NamedParameter of SF_SamplingFeature and is of type GM_Curve
	Test method	For each SamplingFeature that is positioned relative to bore path, check that the value of sams:parameter has an instance of sams::NamedParameter with two components; the name must be the string "http://www.opengis.net/req/gwml2-well/waterwell-sf-spatial-
	Test type	reference" and the value must be a GM_Curve Capability
Test	/conf/gwml2-we	ll/waterwell-sf-fromparam
	Requirement	/req/gwml2-well/waterwell-sf-fromparam
	Test purpose	Ensure that the "from" distance is encoded correctly in the NamedParameter of SF_SamplingFeature
	Test method	For each SamplingFeature that is positioned relative to bore path, check that the value of om:parameter has an instance of sams::NamedParameter with two components; the name must be the
		string "http://www.opengis.net/req/gwml2-well/waterwell-sf-fromparam_" and the distance from the origin must a instance of
		swe:Quantity, properly encoded according to /conf/gwml2-core/quantities-uom
	Test type	Capability
Test	/conf/gwml2-well/waterwell-sf-toparam	
	Requirement	/req/gwml2-well/waterwell-sf-toparam
	Test purpose	Ensure that the "to" distance is encoded correctly in the NamedParameter of SF_SamplingFeature
	Test method	For each sampling feature that is positioned relative to bore path, check that the value of om:parameter has an instance of sams:NamedParameter with two components. the name must be the string " http://www.opengis.net/req/gwml2-well/waterwell-sf-toparam " and the distance from the origin must a instance of swe:Quantity, properly encoded according to /conf/gwml2-core/quantities-uom
	Test type	Capability
Test	/conf/gwml2-well/well-geology	
	Requirement	/req/gwml2-well/well-geology
	Test purpose	Ensure that an association between a GW_Well and a GW_GeologyLog is only made using a gwWellGeology.
	Test method	Check that there are no occurrences of GW_Well/om:relatedObservation/GW_GeologyLog
	Test type	Capability
Test	/conf/gwml2-we	ell/log-coverage
	Requirement	/req/gwml2-well/log-coverage
	Test purpose	Ensure that the om:result of GeologyLog is an instance of GW_GeologyLogCoverage
	1	

	Test method	Check the om:result of GeologyLog and check if it's an instance of GW_GeologyLogCoverage or any of its subtypes.
	Test type	Capability
Test	/conf/gwml2-well/geometry-origin	
	Requirement	/req/gwml2-well/log-geometry-origin
	Test purpose	Ensure the LogValue are positioned relative to the first vertex of the SF_SamplingCurve of the feature identified by the GW_GeologyLog's feature if interest
	Test method	Compare coherence with source data
	Test type	Capability
Test	/conf/gwml2-we	ell/log-depth
	Requirement	/req/gwml2-well/log-depth
	Test purpose	Ensure the LogValue depth (fromDepth or toDepth) is the linear distance from the origin of the GM_Curve
	Test method	Compare with the source data that the distance is correctly calculated
	Test type	Capability
Test	/conf/gwml2-we	ell/log-depth-order
	Requirement	/req/gwml2-well/log-depth-order
	Test purpose	Ensure the fromDepth and toDepth are ordered correctly
	Test method	Check for each LogValue, where both fromDepth and toDepth are not nil, that the fromDepth is less or equal to toDepth.
	Test type	Capability
Test	/conf/gwml2-we	ell/monitoring-elevationCRS
	Requirement	/req/gwml2-well/monitoring-elevationCRS
	Test purpose	Ensure the reference elevation geometries have a 1D CRS and its units and CRS match the vertical axis of the shape of the site
	Test method	Check in the EPSG database that CRS of Elevation::elevation exists and is an elevation CRS.
	Test type	Capability
		I .

A.2.6 Conformance class GWML 2.0 Construction logical model

Conformance Class	/conf/gwml2-construction
- 1010 0	

Requirements	/req/gwml2-construction	
Test	/conf/gwml2-construction/collar-elevationCRS	
	Requirement	/req/gwml2-construction/collar-elevationCRS
	Test purpose	Ensure that the collar elevation geometry has a 1D CRS and its units and reference system matches the vertical axis of the borehole shape's CRS.
	Test method	Check in the EPSG database that CRS of collarElevation exists and is an elevation CRS.
	Test type	Capability
Test	/conf/gwml2-construction/borehole-shape	
	Requirement	/req/gwml2-construction/borehole-shape
	Test purpose	Ensure that the geometry that describes the borehole path represents the complete length of the bore in such as way that all construction elements (above in below the ground) can be located along the path.
	Test method	Check that the starting point is prior or at the location of the topmost element and the end point is beyond or at the location of the bottommost element.
	Test type	Capability
Test /conf/gwml2-construction/log-depth		nstruction/log-depth
	Requirement	/req/gwml2-construction/log-depth
	Test purpose	Ensure that construction component are positioned linearly from the first vertex of the bore shape, along its path
	Test method	Check that each construction components has a "from" and "to" value is between 0 (zero) and the length of Borehole::shape. If a value is unknown, a "nil" value can be used
	Test type	Capability
Test	/conf/gwml2-co	nstruction/log-depth-order
	Requirement	/req/gwml2-well/log-depth-order
	Test purpose	Ensure that ConstructionComponent's "from" value is always less (closer to origin) than "to" value
	Test method	When both "from" and "to" are non nil, check that "from" is less than or equal to "to" value
	Test type	Capability

A.2.7 Conformance class: GWML 2.0 Vertical Well logical model

Conformance Class	/conf/gwml2-vertical-well	
Requirements	/req/gwml2-vertical-well	

Dependency	/conf/gwml2-well		
Test	/conf/gwml2-vertical-well/waterwell-shape		
	Requirement	/req/gwml2-vertical-well/waterwell-shape	
	Test purpose	Ensure that the shape of a vertical well is made of only one segment (two vertices)	
	Test method	Check that GW_Well::shape geometry has 6 and only 6 coordinates	
	Test type	Capability	
Test	/conf/gwml2-vertical-well/endvertex		
	Requirement	/req/gwml2-vertical-well/end-vertex	
	Test purpose	Ensure that the shape of the GW_Well is vertical	
	Test method	Considering that the GW_Well:shape is composed of two 3D points, $[x0,y0,z0]$ and $[x1,y1,z1]$. Check coordinates $x1 == x0$ and $y1 == y0$	
	Test type	Capability	

A.2.8 Conformance class: GWML 2.0 Geologic logs

Conformance Class	/conf/gwml2-well-gu
Requirements	/req/gwml2-well-log
Dependency	/conf/gwml2-well

A.2.9 Conformance class : GWML 2.1 Aquifer Test

Conformance Class	/conf/gwml2-aquifer-test		
Requirements	/req/gwml2-aquif	/req/gwml2-aquifer-test	
Dependency	/conf/gwml2-core		
Dependency	http://www.opengis.net/spec/waterml/2.0/conf/uml-timeseries-observation		
Dependency	http://www.opengis.net/spec/SWE/2.0/conf/uml-record-components		
Test	/conf/gwml2-aquifer-test/sampledfeature		
	Requirement	/req/gwml2-aquifer-test/sampledfeature	
	Test purpose	Ensure that aquifer tests are about hydrogeological units	

	Test method	Check that the sampledFeaure of the test refers to an instance of	
		GW_HydrogeoUnit.	
	Test type	Capability	
Test	/conf/gwml2-aquifer-test/testfeature		
	Requirement	/req/gwml2-aquifer-test/testfeature	
	Test purpose	Ensure that the sampling features use to perform the test itself are correctly identified	
	Test method	Check that the role of the SF_SamplingFeatureComplex is "http://resource.gwml.org/def/role/testFeature"	
	Test type	Capability	
Test	/conf/gwml2-aq	uifer-test/observationfeature	
	Requirement	/req/gwml2-aquifer-test/observationfeature	
	Test purpose	Ensure that the sampling features use to monitor the test itself are correctly identified	
	Test method	Check that the role of the SF_SamplingFeatureComplex is "http://resource.gwml.org/def/role/observationFeature"	
	Test type	Capability	
Test	/conf/gwml2-aq	uifer-test/observation-role	
	Requirement	/req/gwml2-aquifer-test/observation-role	
	Test purpose	Ensure that observations gained from observation features are linked to derived observations	
	Test method	Check that the value type use the correct URI when any of the roles are listed in 9.9.3.3	
	Test type	Capability	
Test	/conf/gwml2-aq	uifer-test/testparameter	
	Requirement	/req/gwml2-aquifer-test/testparameter	
	Test purpose	Ensure that the well know procedures listed in clause 9.9.3.3 are are unambiguously encoded as NamedValue by using the URI defined in this section	
	Test method	Check that the value type use the correct URI when any of the procedures listed in 9.9.3.3	
	Test type	Capability	
Test	/conf/gwml2-aq	uifer-test/timeseries	
	Requirement	/req/gwml2-aquifer-test/timeseries	
	Test purpose	Ensure that results that represent values taken over time are encoded using WaterML 2.0 (OGC 10-126)	

	Test method	Check the encoding of the result and check it fits conformance classes of WaterML 2.0	
	Test type	Capability	
Test	/conf/gwml2-aquifer-test/timeseries-datarecord		
	Requirement	/req/gwml2-aquifer-test/timeseries-daterecord	
	Test purpose	Ensure that derived observation results are encoded using a swe:DataRecord	
	Test method	Check the encoding of derived observation and check they comply to swe:DataRecord	
	Test type	Capability	

A.3 Conformance classes – XML encoding

A.3.1 Conformance classes: xml-rules

Conformance Class	/conf/xsd-xml-rules		
Requirements	/req/xsd-xml-rule	s	
Dependency	08-131r3 Req 39		
Dependency	08-131r3 Req 40		
Dependency	http://www.openg	gis.net/spec/SWE/2.0/conf/xsd-simple-components	
Dependency	1.1.1 http://www.w3.org/TR/xmlschema-2		
Dependency	1.1.2 http://www.opengis.net/doc/IS/GML/3.2/clause/2.4		
Dependency	1.1.3 urn:iso:dis:iso:8601:2004:clause:4		
Test	/conf/xsd-xml-rules/W3C_XSD		
	Requirement	/req/xsd-xml-rules/W3C_XSD	
	Test purpose	Ensure that the xml element are valid with XSD	
	Test method	Use a XSD validation tool and check that validation does not return any error	
	Test type	Capability	
Test	/conf/xsd-xml-rul	/conf/xsd-xml-rules/W3C_XSD	
	Requirement	/req/xsd-xml-rules/ISO-schematron	
	Requirement	/req/xsd-xml-rules/unit-of-measure	
	Requirement	/req/xsd-xml-rules/swe-types	

	Requirement	/req/xsd-xml-rules/xlink-title
	Test purpose	Validate the XML document using the schematron document http://schemas.opengis.net/gwml/2.1/xml-rules.sch . Passes if no errors are reported for 'unit-of-measure' test. Fails otherwise.
	Test method	Use a schematron validation tool and check that validation does not return any error
	Test type	Capability
Test	/conf/xsd-xml-rul	es/iso8601-time
	Requirement	/req/xsd-xml-rules/iso8601-time
	Test purpose	Ensure that all instance of date time, even in free text string, use the iso8601 encoding
	Test method	Inspect instance where date-time instance appears and check if they are encoded as iso8601
	Test type	Capability
Test	/conf/xsd-xml-rul	es/time-zone
	Requirement	/req/xsd-xml-rules/time-zone
	Test purpose	Ensure that all time are flagged with time zone
	Test method	Inspect occurrence of date-time and check if it has a 4 digit character or a Z (Zulu). If absent, test fails
	Test type	Capability
Test	/conf/xsd-xml-rules/identifier	
	Requirement	/req/xsd-xml-rules/identifier
	Test purpose	Ensure that gml:identifiers with codeSpace == http://www.ietf.org/rfc/rfc2616 have a http URI that resolves
	Test method	Check that HTTP URI, when invoked returns an HTTP code between 200 and 203, or 300 and 305
	Test type	Capability
Test	/conf/xsd-xml-rules/byrefproperty	
	Requirement	/req/xsd-xml-rules/byrefproperty
	Test purpose	Ensure that a xlink:href to an external resource can resolve (as one of the processable format)
	Test method	Check that HTTP URI, when invoked returns an HTTP code between 200 and 203, or 300 and 305
	Test type	Capability

A.3.2 Conformance classes : GWML2-Main xml encoding

Conformance Class	/conf/xsd-main		
Requirements	/req/gwml2-main-xsd		
Dependency	/conf/gwml2-flow	y-xsd	
Dependency	/conf/gwml2-con	stituent-xsd	
Dependency	1.1.4 http://ww	vw.opengis.net/spec/OMXML/2.0/conf/observation	
Dependency	1.1.5 http://www.opengis.net/spec/OMXML/2.0/conf/sampling		
Test	/conf/gwml2-main-xsd/xsd		
	Requirement	/req/gwml2-main-xsd/xsd	
	Test purpose	Ensure that all elements under the namespace http://www.opengis.net/gwml-main/2.1 validate with the schema located at http://schemas.opengis.net/gwml/2.1/gwml2-main.xsd	
	Test method	Use an XSD validator to validate the XML instance against the schema located at http://schemas.opengis.net/gwml/2.1/gwml2-main.xsd and check that no errors are generated for elements under the namespace http://www.opengis.net/gwml-main/2.1 or its dependencies. Pass if no errors reported. Fail otherwise	
	Test type	Capability	
Test	/conf/gwml2-ma	/conf/gwml2-main-xsd/sch	
	Requirement	/req/gwml2-main-xsd	
	Test purpose	Ensure that instance document validate agains schematron rules	
	Test method	Use a schematron validator and test the instance document against http://schemas.opengis.net/gwml/2.1/gwml2-main.sch . The test fails if any schematron rules are broken	
	Test type	Capability	

A.3.3 Conformance classes : GWML2-Constituent xml encoding

Conformance Class	/conf/xsd-constituent		
Dependency	/conf/xsd-xml-rule		
Requirements	/req/gwml2-constituent-xsd		
Test	/conf/gwml2-constituent-xsd		
	Requirement	/req/gwml2-constituent-xsd/xsd	
	Test purpose	Ensure that all element under the namespace http://www.opengis.net/gwml-constituent/2.1 validates with schema located at http://schemas.opengis.net/gwml/2.1/gwml2-constituent.xsd	

Test method	Use a XSD validator to validate the XML instance against schema located at http://schemas.opengis.net/gwml/2.1/gwml2-constituent.xsd and check that no error are generate for elements under namespace http://www.opengis.net/gwml-constituent/2.1 or its dependencies. Pass if no errors reported. Fail otherwise
Test type	Capability

A.3.4 Conformance classes : GWML2-flow xml encoding

Conformance Class	/conf/xsd-flow	
Dependency	/conf/xsd-xml-rul	e
Requirements	/req/gwml2-flow	/-xsd
Test	/conf/gwml2-flow-xsd/xsd	
	Requirement	/req/gwml2-flow-xsd/xsd
	Test purpose	Ensure that all element under the namespace http://www.opengis.net/gwml-flow/2.1 validates with schema located at http://schemas.opengis.net/gwml/2.1/gwml2-flow.xsd
	Test method	Use a XSD validator to validate the XML instance against schema located at http://schemas.opengis.net/gwml/2.1/gwml2-flow.xsd and check that no error are generate for elements under namespace http://www.opengis.net/gwml-flow/2.1 or its dependencies. Pass if no errors reported. Fail otherwise
	Test type	Capability

A.3.5 Conformance classes: GWML2-well xml encoding

Conformance Class	/conf/xsd-well	
Dependency	/conf/xsd-xml-rul	е
Dependency	/conf/gwml2-co	nstruction-xsd
Requirements	/req/gwml2-wel	l-xsd
Test	/conf/gwml2-well-xsd/xsd/	
	Requirement	/req/gwml2-well-xsd/xsd
	Test purpose	Ensure that the GW_Well instances conform to the rules expressed in the schema
	Test method	Use a XSD validator to validate instances. If the validator reports an error on a GWML 2.1 element, then the test fails
	Test type	Capability
Test	/conf/gwml2-well-xsd/sch/	
	Requirement	/req/gwml2-well-xsd

	Test purpose	Ensure that instance document validates agains schematron rules
	Test method	Use a schematron validator and test the instance document against http://schemas.opengis.net/gwml/2.1/gwml2-well.sch . The test fails if any schematron rules are broken
	Test type	Capability
Test	/conf/gwml2-wel	l-xsd/waterwell-elevationCRS
	Requirement	/req/gwml2-well-xsd/waterwell-elevationCRS
	Test purpose	Ensure that all Elevations have a relevant 1D vertical srsName
	Test method	Check the value of :GW_Well/sam:gwWellReferenceElevation/Elevation/elevation/@srsNa me against the EPSG database or CRS specification to ensure it represents a 1D vertical SRS
	Test type	Capability
Test	/conf/xsd-gwml-v	vell/waterwell-elevationCRS-uom
	Requirement	/req/xsd-gwml-well/waterwell-shape-CRS-uom
	Test purpose	Ensure that the elevation is expressed using the same units of measure and coordinate system as the geometry
	Test method	Check the CRS of the elevation and compare the uom and coordinate systems. If they are not compatible, the test fails.
	Test type	Capability
Test	/conf/gwml2-wel	l-xsd/waterwell-elevationCRS
	Requirement	/req/gwml2-well-xsd/waterwell-shape-CRS
	Test purpose	Ensure that the shape's coordinate system is sharing the same elevation CRS than the than the original Elevation
	Test method	Check the value of GW_Well/sam:shape/*/@srsName against EPSG database or CRS specification to Ensure that it's elevation reference system (z) matches the CRS used in the Elevations used in Elevation
	Test type	Capability
Test	/req/gwml2-wel	I-xsd /monitoring-elevationCRS
	Requirement	/req/xsd-gwml-well/ monitoring-elevationCRS
	Test purpose	Ensure that the monitoring site elevation has relevant 1D vertical CRS
	Test method	Check the value of GW_Well/gwSiteReferenceElevation/Elevation/elevation/@srsName against EPSG database or CRS specification to Ensure it represents a 1D vertical SRS
	Test type	Capability

A.3.6 Conformance classes : GWML2-construction xml encoding

Conformance Class	/conf/gwml2-construction-xsd		
Requirements	/req/gwml2-construction-xsd		
Dependency	/conf/xsd-xml-rul	е	
Test	/conf/gwml2-cor	/conf/gwml2-construction-xsd /xsd	
	Requirement	/req/xsd-gwml-construction-xsd	
	Test purpose	Ensure that all elements under the namespace http://www.opengis.net/gwml-construction/2.1 validate with the schema located at http://schemas.opengis.net/gwml/2.1/gwml2-wellconstruction.xsd	
	Test method	Use an XSD validator to validate the XML instance against the schema located at http://schemas.opengis.net/gwml/2.1/gwml2-well.xsd and check that no errors are generated for elements under the namespace http://www.opengis.net/gwml-construction/2.1 or its dependencies.	
	Test type	Pass if no errors reported. Fail otherwise. Capability	
	, , , , , , , , , , , , , , , , , , ,	Capability	
Test	/conf/gwml2-construction-xsd /sch		
	Requirement	/req/xsd-gwml-construction-sch	
	Test purpose	Ensure that instance document validate agains schematron rules	
	Test method	Use a schematron validator and test the instance document against http://schemas.opengis.net/gwml/2.1/gwml2-construction.sch . The test fails if any schematron rules are broken	
	Test type	Capability	
Test	/conf/gwml2-construction-xsschematron		
	Requirement	/req/xsd-gwml-construction/depth-order	
	Test purpose	Ensure that instance document validates with rules expressed in schematron file.	
	Test method	Validate the XML document using the Schematron document http://schema.opengis.net/gwml/2.1/gwml/2-construction.sch. Conformance passes if no error, fails otherwise.	
	Test type	Capability	
Test	/conf/gwml2-construction-xs/collar-elevationCRS		
	Requirement	/req/xsd-gwml-construction/collar-elevationCRS	

Test purpose	Ensure that collar elevation uses a relevant 1D vertical CRS
Test method	Check the values of BoreCollar/collarElevation/@srsName against EPSG database or CRS specification to Ensure it represents a 1D vertical SRS
Test type	Capability

A.3.7 Conformance classes: GWML2-vertical well xml encoding

Conformance Class	/conf/xsd-gwml-vertical-well		
Requirements	/req/ gwml2-ver	tical-well-xsd	
Dependency	/conf/xsd-xml-rul	е	
Dependency	/conf/gwml2-well	/conf/gwml2-well-xsdl	
Test	/conf/gwml2-vertical-well-xsd l/waterwell-shape		
	Requirement	/req/xsd-gwml-vertical-well/waterwell-shape	
	Requirement	/req/ gwml2-vertical-well-xsd /endvertex	
	Requirement	/req/ gwml2-vertical-well-xsd /depth-order	
	Test purpose	Ensure that instance document validate with rules expressed in schematron file.	
	Test method	Validate the XML document using the Schematron document http://schema.opengis.net/gwml/2.0/gwml2-well-vertical.sch . Conformance passes if no error, fails otherwise.	
	Test type	Capability	

A.3.8 Conformance classes : GWML2-Aquifertest xml encoding

Conformance Class	/conf/xsd-aquifertest	
Dependency	/conf/xsd-xml-rul	e
Requirements	/req/gwml2-aquifer-test-xsd	
Test	/conf/gwml2-aquifer-test-xsd /xsd	
	Requirement	/req/gwml2-aquifer-test-xsd /xsd
	Test purpose	Ensure that all elements under the namespace http://www.opengis.net/gwml-aquifertestt/2.1 validate with the schema located at http://schemas.opengis.net/gwml/2.1/gwml/2-aquifertest.xsd
	Test method	Use an XSD validator to validate the XML instance against the schema located at http://schemas.opengis.net/gwml/2.1/gwml2-aquifertest.xsd and check that no errors are generated for elements under the namespace http://www.opengis.net/gwml-aquifertest/2.1 or its dependencies.

		Pass if no errors reported. Fail otherwise
	Test type	Capability
Test	/conf/gwml2-aqu	ıifer-test-xsd/sch
	Requirement	/req/gwml2-aquifer-test-xsd
	Test purpose	Ensure the instance document validates agains the schematron rules
	Test method	Use a schematron validator and test the instance document against http://schemas.opengis.net/gwml/2.1/gwml2-aquifertest.sch . The test fails if any schematron rules are broken
	Test type	Capability
Test	/conf/gwml2-aq	uifer-test-xsd/testfeature
	Requirement	/req/gwml2-aquifer-test-xsd/testfeature
	Test purpose	Ensure that test features are associated with the aquifer test using the correct role
	Test method	For all sampling features that are test features, check that the SF_SamplingFeatureComplex::role is set to http://resource.gwml.org/def/role/testFeature
	Test type	Capability
Test	/conf/gwml2-aquifer-test-xsd/observationfeature	
	Requirement	/req/gwml2-aquifer-test-xsd/observationfeature
	Test purpose	Ensure that observation features are associated with the aquifer test using the correct role
	Test method	For all sampling features that are observation features, check that the SF_SamplingFeatureComplex role is set to http://resource.gwml.org/def/role/observationFeature
	Test type	Capability
Test	/conf/gwml2-aquifer-test-xsd/observation-role	
	Requirement	/req/gwml2-aquifer-test-xsd/observation-role
	Test purpose	Ensure that the observations that are part of a chain, or support and derived observations, are linked together with OM_ObservationContext using the proper role
	Test method	For all observations that are part of a chain of transformation, check that the OM_ObservationContext has it's role xlink:href set to one of the values defined in 9.9.3.4
	Test type	Capability
Test	/conf/gwml2-aquifer-test-xsd/timeseries	
	Requirement	/req/gwml2-aquifer-test-xsd/timeseries

	Test purpose	Ensure that Observation results that are time series are encoded in WaterML 2.0
	Test method	Inspect instance documents and verify that any time series results are encoded in valid WaterML 2.0 (OGC 10-126)
	Test type	Capability
Test	/conf/gwml2-aquifer-test/timeseries-datarecord	
	Requirement	/req/gwml2-aquifer-test/timeseries-datarecord
	Requirement Test purpose	/req/gwml2-aquifer-test/timeseries-datarecord Ensure that the final aquifer test result, encoded as OM_Observation, delivers the result using a swe:DataRecord
	Test	Ensure that the final aquifer test result, encoded as OM_Observation,

Annex B: Use-Cases and Implementation Results (informative)

Five use-cases were developed by the GW2IE to determine GWML2 requirements and to test implementation results. While the use-cases describe a variety of actions to be taken, this interoperability experiment focusses on delivering the data that would enable such actions. XML instance documents referred to in the results can be found at: https://xp-dev.com/svn/gwml2/Documents/instance/.

C	The commencial commission along the te
Summary	The commercial scenario involves serving data to allow water wells and springs to be found on a map, identified, and related information used to estimate the cost to complete a water supply well. For example, a consultant or water well driller could use a web client to investigate the local geology and inspect wells located near the target area. By investigating the rock materials and water levels at each well in the web client, the consultant could infer the distance and materials to the water table, as well as the expected yield, and the driller could estimate the cost of drilling. The public is also impacted in this scenario, as they are able to assess online water well records and make independent estimates. This not only informs them about drilling potential, but it might also influence property purchases. Objective: serving water well and aquifer data so it can be used for commercial purposes such as to
	inform drilling.
Users/actors	Public, Consultants, Drillers
Information types	 water wells: general: id, source, location, elevation, length, water level, well purpose logs: depth interval, lithologies, porosity, hydraulic conductivity
	□ springs, etc.
	□ aquifers:

	 general: name, area, geology: formations, lithologies properties: confinement, media, water storage, sediment thickness, aquifer thickness, porosity, conductivity water balance: aquifer recharge, aquifer discharge water use: yield, usage type, quality risk: physical vulnerability, threats
Actions	 A member of the public finds wells near their home. A consultant examines the well-logs and aquifer info and determines there is groundwater potential. A driller uses the well-logs and aquifer info to estimate depth to water for price estimate.

Seven organizations served primarily Hydrogeological Units and Wells via WFS, complemented by some related WMS (see Table 3). The bulk of the core data held by the participants was adequately mapped to GWML2 and streamed via the web services, thus meeting the basic requirements of this use-case. The source data varied widely in terms of the breadth of information available for a feature, particularly for aquifer properties and water well construction details. Several issues and proposed solutions are noted in Table 4.

Table 3: Use-Case 1 contributions.

Participan t	Web Service s	Features	Technologies	Example XML Instances (File Name)
NRCan	WMS, WFS	GW_HydrogeoUnit , GW_Well	Custom WFS, MapServer WMS	GW_Aquifer_GSC_uc1.xml GW_Well_GSC_uc1.xml
BRGM	WMS, WFS	GW_HydrogeoUnit, GW_Well	Constellation WFS	GW_Aquifer_BRGM-uc1.xml GW_AquiferSystem_BRGM- uc1.xml

				GW_Well_BRGM-uc1.xml
CSIRO-	WFS	GW_AquiferSyste	Geoserver 2.5	GW_AquiferSystem_BoM_uc1.x
BOM		m,	PostGIS 9.3	ml
		GW_Well,		GW_Well_BoM_uc1_qld-
		GW_Aquifer,		40217816.xml
		Borehole		GW_Well_BoM_uc1_nsw-
				10042141.xml
				GW_Well_BoM_uc1_nsw-
				10019168.xml
				GW_Aquifer_BoM_uc1_hgu-act-
				100000.xml
				Borehole_BoM_uc1_nsw-
				10019460.xml
FedUni	WFS	GW_Aquifer,	MySQL 5.6,	GW_Aquifer_FedUni-uc1.xml
		GW_FluidBody,	PostGIS 9.3,	GW_FluidBody_FedUni-uc3.xml
	WMS	GW_Spring,	Geoserver 2.5,	GW_Spring_FedUni_uc1.xml
		GW_Discharge,	Mapserver 6.x	GW_Discharge_FedUni_uc1.xml
		GW_Recharge,		GW_Recharge
		OM_Observation,		OM_Observation_FedUni_uc1.x
		GW_Well		ml
		Borehole		GW_Well_FedUni_uc1.xml
				Borehole_FedUni-uc1.xml
GNS / UZ	WFS,	GW_Well,	Geoserver	GW_Well_GNS_uc1.xml,
	WMS	GW_Spring,	2.7+app-	GW_Spring_GNS_uc1.xml,
		GW_MonitoringSit	schema,	GW_MonitoringSite_GNS_uc1.x
		e	Tomcat	ml
			7, <u>PostgreSQL</u> 9.	
			x / shape-files	
			and property	
			files	
USGS	WMS,	GW_HydrogeoUnit, GW Well	GeoServer	GW_Well_USGS_uc4-
	WFS	, 5 ,, 5	WMS, Custom	mapping.xml,
			WFS	GW_AquiferSystem_USGS_uc4-
				mapping.xml

Table 4: Use-Case 1 issues.

	Issue #	Participant	Issue Summary	Proposed Solution	Timeline	
--	---------	-------------	---------------	-------------------	----------	--

1.1	GSC	for GW_Flow,	Change all	Later version
	BoM	gwFlowVolumeRate is	OM_Measurements in the	
		OM_Measurement:	model, to	
		that constrains the	OM_Observations	
		result to be a		
		gml:Measurement, so		
		a single value with a		
		uom. We have ranges		
		in the database		
1.2	BoM	OM_Observation	Modify O&M to have	OGC SWG
		featureOfInterest can	ultimate featureOfInterest	
		be the	(0n) and samplingStrategy	
		samplingFeature	(0n) for intermediate	
		(GW_Well) or the	sampling features.	
		sampledFeature		
		(GW_Aquifer). For		
		some observed		
		properties (e.g. pH)		
		the former doesn't		
		make sense, so need to		
		be able to distinguish		
		the two.		
1.3	USGS	Screen hole size only	Expand to two fields:	
		has one dimension and	screenHoleLength,	
		does not account for	screenHoleWidth	
		non-circular holes, i.e.		
		slits		

2. Policy Use Case The Water Framework Directive 20000/60/EC (WFD) requires all EU member states to achieve and preserve good status for all European waters, including groundwater. The process to achieve WFD requirements includes definition and delineation of water bodies within management units, environmental monitoring, status assessment and finally developing river basin management plans.

This use case describes the steps and interactions necessary for delivering data required to assess groundwater bodies and thus meet the related EU reporting obligation. The activity includes: collection and evaluation of the geological and hydrogeological characteristics, as well as quantitative and qualitative monitoring of defined chemical and physical indicators and finally overall status assessment of a groundwater body.

Delineation of WFD groundwater bodies, in many cases, is not done accordingly to their natural boundaries but usually follows administrative units.

In order to better demonstrate interoperability the use case description should cover a cross border scenario, to show synchronization of the collected information by two different member water authorities. This integrating approach facilitates a coordinated assessment and planning of potential future measures.

Objective: The provision of WFD required data and information on the trans-boundary groundwater body.

Users/actors

Member state water authorities.

Information types

WFD River Basin District:

- general: id, national code, parent river basin districts, name and area measurement
- WFD Ground Water Body (GWB)
 - o general: id (RBC-code), national code, name, location, protected area association
 - o pressures: pressure types
 - o impacts: impact types
 - other impact: further pressure description, other impact description
 - o trend reversal: reversal trend, free text
 - o trend upward: upward trend, free text
 - hydrogeological characteristics: GW layer, area, depth, thickness, depth range, geological formation, capacity, link surface water, link eco system
 - quantitative status: quantitative status value, comment

	 chemical status (qualitative): chemical status value, comment protected area status (optional): protected area code (unique), type of protection, Type of association, status value.
Actions	 Step 1: Discovering and collecting initial information on hydrogeological, geological, chemical and physical data about each groundwater body. Step 2: Preprocessing, syntactical and semantically transformation of the input information. Step 3: Assessment of required output. Step 4: Delivering of groundwater module for WFD reports.

This use-case was scaled back during implementation. The main result is the inclusion of GW_ManagementArea in GWML2. The use case was originally designed with a European focus on WFD (as above), but was subsequently tested by BoM and GNSS to ensure it met more generic groundwater management area requirements (Table 5). In general, a management area feature was required in GWML2 because that the spatial boundaries of managed areas do not necessarily align exactly with associated hydrogeological unit boundaries, as they can be delineated by human factors such as policy or regulatory concerns.

In INSPIRE, managed areas are supported by the 'Area management/restriction/regulation zones and reporting units' theme. Consequently, the INSPIRE 'Geology' theme, in its 'Hydrogeology' package, proposes that 'WFDGroundWaterBody'serve as a hydrogeologically managed area by specializing 'ManagementRestrictionOrRegulationZone'. These considerations served as inputs to the design of GW ManagementArea.

Documentation instituting or enforcing the management area is represented by DocumentCitation in the conceptual model, and implemented in the logical model and XML schema as Any type, enabling any class such as MD_Metadata, GW_Licence etc., to be used.

Regarding alignment of WFD reporting and GWML2:

- ☐ A first action was development of GW_ManagementArea.
- A second action was to map the pre-INSPIRE data reporting structure onto the INSPIRE themes ('Area management/restriction/regulation zones and reporting units', 'Environmental Monitoring Facilities', ...). This was done at the EU level (JRC, EEA).
- □ A third action is to specialize GW_ManagementArea specifically to support WFD reporting. To achieve this, an INSPIRExWFD pilot is being discussed with JRC (Table 6).

Table 5: Use-Case 2 contributions.

Participa	Web	Features	Technologi	Example XML Instances
nt	Service		es	(File Name)
	S			
CSIRO-	NA	GW_ManagementAr		GW_ManagementArea_BoM_uc2.
BOM		ea		xml
GNS / UZ	WFS	GW_ManagementAr	Geoserver	GW_ManagementArea_GNS_uc2.
		ea	2.7+app-	xml including a water budget
			schema	

Table 6: Use-Case 2 issues.

Issu	Participan	Issue Summary	Proposed Solution	Timeline
e #	t			
2.1	JRC /	Needs a dedicated action to involve	INSPIRExWFD pilot	Later
	BRGM -	relevant EU parties		version
	GSG			
2.2	BRGM -	Pointing to documentation is really	A 'Recommendation'	Later
	CSIRO –	open in the current model	example could be	version
	GSC		provided based on the	
			EU experience	
2.3	BoM-	<gwml2:gwareayield></gwml2:gwareayield>	Change cardinality to	Cardinalit
	CSIRO	Documentation has "Type of yields (of	(0n), data type. Use	y changed
		the aquifer or management area): e.g.	O&M:observedPropert	26/8/2015
		specific yield, safe yield, license yield	y to specify the yield	
		etc. but excludes well yield. TBD"	type.	
		The cardinality (01) and data type		
		(OM_Measurement) appear to		
		contradict this. What is		
		gwml2:gwAreaYield used for and how		

		do we distinguish the various yield types?	
2.4	BoM- CSIRO	Relationship between <gwml2:gwareawaterbudget> and <gwml2:gwareayield> is unclear. Need to be able to populate values of 'unallocated groundwater' (% and/or ML), 'current entitlement' (% and/or ML), 'entitlement limit' (ML).</gwml2:gwareayield></gwml2:gwareawaterbudget>	Further testing is required to ensure appropriate properties can be captured.

3. Environmental Use Case

Summary

The role of groundwater in sustaining environmental values is of growing importance, particularly in arid countries such as Australia. Groundwater dependent ecosystems (GDE) include rivers, lakes, wetlands, estuaries, seeps, springs, phreatophytic vegetation, cavernicolous ecology and stygofauna. The key parameters are the depth to water table, consistency of groundwater levels, groundwater fluxes to surface water, groundwater chemistry and groundwater biology.

In many parts of Australia, it is recognized that GDEs are vulnerable to the pressures on groundwater resources from activities such as mining, agriculture, urban and commercial developments. Within the Great Artesian Basin, the potential impacts of coal-seam gas extraction on groundwater and GDEs is of particular concern.

An initial attempt at creating a national inventory of GDEs has recently been published as an interactive GDE Atlas on the Australian Bureau of Meteorology website http://www.bom.gov.au/water/groundwater/gde/map.shtml.

In some states, such as Victoria, proposed changes to legislation will provide a risk management framework to provide:

Protection of high-value GDEs when setting or adjusting permissible consumptive volumes,
 The highest level of protection will be given to GDEs

	with high environmental values and a high risk of being affected by changes in groundwater levels, GDEs with high environmental values that rely on regional and intermediate scale groundwater flow systems will be considered in groundwater management planning, and GDEs with high environmental values that rely on the surface expression of local scale groundwater flow systems will be assessed on a site-by-site basis in the licensing regime.
	Objective: Serving the appropriate groundwater information to allow environmental managers, water managers and legislators to assess the risks to GDEs.
User communities/actors	Water authorities, government departments, research organizations.
Information types	 □ Groundwater discharge feature: point discharge (springs), line discharge (stream baseflow), areal discharge (seep, wetland, diffuse, biological) □ general: id, type, name, location, length, area □ environmental value: status □ Groundwater levels (phreatic and potentiometric) □ Groundwater chemistry: sample ID, date, method, field analyses (pH, EC, DO, etc.), laboratory analyses (major ions, minor ions, elements, etc.), isotopes, tracers. □ Groundwater biology: microbiology, stygofauna
Actions	 A water authority assessing a groundwater license application finds the nearest GDEs to investigate their types and environmental values. A government department assesses the history of groundwater fluctuations around a GDE with high environmental values. A research organization investigates the groundwater heads, gradients and chemistry to determine the groundwater capture zone around a GDE at two points in time

Two organizations served a number of components via WFS, complemented by some related WMS and SOS (see Table 7). FedUni was able to map the bulk of the required data for this use case using core data held in their Visualizing Victoria's Groundwater (VVG) database. This included observation (OM_Observation), specimen (SF_Specimen), constituent (GW_Constituent), well (GW_Well) and aquifer (GW_Aquifer) data. The GW_Discharge, GW_Recharge and GW_Interflow features were tested using a single case study, since the data were not captured in the VVG database. GNS / UZ was able to map groundwater chemistry data from the New Zealand National Groundwater Monitoring Programme (NGMP), linked to from the sampling features / monitoring sites of NGMP. While OM_Observations are served via a SOS 2.0 implementation, the linkage from the WFS Complex Features' related observations to the SOS was envisioned via om:Parameter and NamedValue.

Data was streamed via the web services, thus meeting the basic requirements of this use-case. Neither organization was able to complete the mapping for all the required Actions but between the two all required components were covered. Encountered issues are noted in Table 8.

Table 7: Use-Case 3 contributions.

Participant	Web	Features	Technologies	Example XML Instances (File
	Services			Name)
FedUni	WFS	GW_Aquifer,	MySQL 5.6,	GW_Aquifer_FedUni-uc1.xml
		GW_FluidBody,	PostGIS 9.3,	GW_Spring_FedUni_uc1.xml
	WMS	GW_Spring,	Geoserver 2.5,	GW_Well_FedUni_uc1.xml
		GW_Discharge,	Mapserver 6.x	GW_Constituent-FedUni-uc3.xml
		OM_Observation,		GW_FluidBody_FedUni-uc3.xml
		GW_Well		GW_InterFlow_FedUni_uc3.xml
		GW_Recharge		GW_Discharge_FedUni_uc1.xml
		SF_Specimen		GW_Recharge_FedUni_uc1.xml
		GW_Interflow		OM_Observation_FedUni_uc3.xml
		GW_Constituent		SF_Specimen_FedUni_uc3.xml
GNS / UZ	WFS,	GW_Well,	Geoserver	GW_Well_GNS_uc1.xml,
	SOS	GW_Spring,	2.7+app-	GW_Spring_GNS_uc1.xml,
		GW_MonitoringSite,	schema,	GW_MonitoringSite_GNS_uc1.xml
		OM_Observation	52North	
			SOS 4.0.0,	

Table 8: Us	e-Case 3 issues.			
Issue #	Participant	Issue Summary	Proposed Solution	Timeline
3.1	GNS / UZ	Linking from GWML2 features to the SOS service	Xlink:href GetObservationById, OM:Parameter	Later version
3.2	CSIRO/FedUni	The featureOfInterest for the observations was mapped to the GW_Well (i.e. the samplingFeature), but it should be the ultimate featureOfInterest (e.g. the GW_FluidBody)	both featureOfInterest and	GWML2 SWG

Summary	This use case involves the delivery of information required to help determine the flow of groundwater within a particular terrain, likely for input into a computational flow modeling software, and model results. It involves the delivery of hydrogeologic and geophysical properties associated with hydrogeologic units (such as key aquifer properties), the delivery of observations related to those units, well characteristics (driller's log), information about the related water bodies and in some cases water use information.
	Objective: Delivery of data for use in groundwater flow modeling software (e.g. MODFLOW, FEFLOW of ASPAR) Data necessary for groundwater flow

	models: (May decide to incorporate only some of these data types) • Data to complete Soil-Water Balance Model (hydrology & terrestrial info: precipitation, temperature, land cover, land use, evapotransporation, runoff) • Water body characteristics & observations (stream flow, gw levels, sw levels) • Water use (pumping rates, diversion schedules) • Geophysical analysis (well construction, rock lithology and fractures, permeability and porosity, and water quality) Delivery of groundwater flow model output • Coverage of heads & fluxes • Time series of flow and/or water level at points (wells & springs)	
User communities/actors	□ Groundwater modelers□ Hydrogeologists	
Actions	 Discovering, searching, displaying, analyzing and downloading characteristics for all groundwater bodies in a study area Collecting geological, hydrogeological, physical and use/consumption data about each groundwater body Completing a soil-water balance Completing spatial and temporal analyses Calculating heads & fluxes in space and time Calculating timeseries of flow or water level at points where data was collected (wells & springs) Visualization of gw flow and storage in time and space 	

Two participant organizations successfully mapped well data into GWML2, with a few minor exceptions (see Table 9), and served them via WFS. The USGS found that the hole size of screen openings could not be fully described, as only one dimension is captured in GWML2, whereas the USGS stores two dimensions in order to accommodate a variety of hole shapes. Additionally, the specific capacity of a well is not accommodated in the model. A solution was suggested to address this issue in Table 10. Furthermore, the lack of a common lithological vocabulary is a barrier for interoperable exchange of well geology information. Efforts to ingest GWML2 well data directly into modelling software are ongoing, and preliminary results indicate compatibility.

Table 9: Use-Case 4 contributions.

Participa	Web	Features	Technologi	Example XML
nt	Service		es	Instances (File Name)
	S			
USGS	WMS,	GW_HydrogeoUnit,	GeoServer	GW_Well_USGS_uc4-
	WFS,	GW_Well,GroundWaterLe	WMS	mapping.xml,
	SOS	vel	Custom WFS,	GW_AquiferSystem_USGS_u
			Custom SOS	c4-mapping.xml
GNS/UZ	WFS,	GW_Well,	Geoserver	GW_ManagementArea_GNS_uc2.
	SOS,	GW_MonitoringSite,	2.7+app-	xml includes a water budget
	WPS	GW_ManagementArea	schema,	
			52North SOS	
			4.0.0, 52North	
			WPS	
			3.2.0,Tomcat	
			7	

Table 10: Use-Case 4 issues.

Issue #	Participant	Issue Summary Proposed Solution		Timeline
4.1	USGS	Screen hole size has	Expand to two fields:	
		one dimension and screenHoleLength,		
		does not account for	oes not account for screenHoleWidth.	
		non-circular holes,		
		i.e. slits.		

4.2	GNS /UZ	Mapping GWML2 features and timeseries into domain modelling tools is preliminary	Manual program codes, specific implementations necessary.	
4.3	USGS	Mapping GWML2 Common vocabularies and features and timeseries into domain modelling tools is preliminary		
4.4	USGS	Specific capacity values of wells missing		
4.5	USGS	Common standard vocabulary needed for lithology terms	Develop or nominate a standard geology vocabulary service for use as a best practice for lithology terms	

5. Technologic Use Case

Summary

Due to various technical and jurisdictional requirements, it is not possible, nor sought, to impose a single physical model on agencies managing groundwater related data. Data will instead be likely translated to a common standard (GWML2), developed herein, for data exchange. This requires a translation between data sources and the standard.

The objective of this use case is to document mappings between GWML2 and some pertinent existing models: INSPIRE, GWML1 and HY_FEATURES. Though no formalism to represent the mapping has been chosen at this point, the main deliverable is documentation, either human or machine readable, that could potentially be used in an interoperability project. The mapping should be evaluated with regard to completeness, complexity, etc.

User communities/actors □ Potential schema providers: □ INSPIRE Hydrogeology conceptual model

	in the Geology theme (EU) o GWML1 (NRCan) o HY_Features (WMO)
Information types	 Minimally: Aquifer (including lithologic and hydrogeological properties) Groundwater Body Water Well, including water level
Actions	 Identify a mapping documentation. Identify a mapping evaluation method. Develop mappings to GWML2.

During the scoping and requirements phase of GWML2 development, key elements from existing models were identified for potential inclusion in GWML2. This led to a consolidated entity list, which contains a list of the entities as well as their definitions. A subset of this list was then selected to be the scope for GWML2—thus GWML's scope explicitly includes elements from the other information models. The origin of those elements was retained via the entity list, thus providing an informal start to the mappings between GWML2 and the other information models.

Although a complete mapping to three information models was originally intended, i.e. to GWML1, INSPIRE Hydrogeology, and HY_FEATURES, the work mainly focused on the INSPIRE mapping, with varying progress on the remainder. Mappings were also developed between GWML2 and some entities from the Australian NGIS database (Table 11).

The INSPIRE mapping is expressed in a structured Excel spreadsheet, developed over several revisions, and is available online at the <u>GW2IE twiki – ModelComparison page</u>. See "Comparison_INSPIRE_GWML2" files where CM refers to the GWML2 Conceptual Model and LM to the GWML2 Logical Model. A drawback to this relatively informal mapping is the inability to use it directly in data translation workflows. The NGIS mappings are expressed as GWML2 instances whose elements refer to their NGIS

sources.

The mappings identified equivalences and difference in feature types, their attributes and associations. Key differences with the evolving GWML2 often caused modification of GWML2, in an iterative approach.

This mapping exercise raises the question of how to achieve INSPIRE compatibility. Other schemas, such as GeoSciML V4, are considering refactoring to ensure that core components are compatible with INSPIRE (Table 12). Should GWML2 consider this also?

Table 11: Use-Case 5 contributions.

Participant	Mapping		
NRCan	GWML1 - incomplete		
BRGM - GSG	INSPIRE Hydrogeology		
CSIRO	HY_FEATURES		
CSIRO	NGIS (GW_FluidBody-NGIS_uc5-		
	mapping.xml,		
	GW_HydrogeoUnit_NGIS_uc5-		
	mapping.xml, GW_Well_NGIS_uc5-		
	mapping.xml)		

Table 12: Use-Case 5 issues.

Issue #	Participant	Issue Summary	Proposed Solution	Timeline
5.1	BRGM -	GWML2 –INSPIRE	Open.	
	NRCan	mapping: revisit		
		formalism to be more	Would be easier if we had	
		machine readable.	2 ontologies to map.	
5.2	BRGM -	GWML2 –INSPIRE :	As per GeoSciML4?	SWG?
	NRCan	how to ensure		
		compatibility		
5.3	CSIRO	HY_FEATURES	Mapping to be discussed at	September2015
		mapping incomplete	HydroDWG	

Annex C: Remaining Issues (informative)

Remaining issues listed here include all issues reported in the uses-cases, as well as other general issues encountered during GWML2 development.

Issu	Participant	Issue Summary	Proposed	Timeline
e #	Tarrespant	issue summary	Solution	Timetine
1.1	GSC	for GW Flow, gwFlowVolumeRate	Change all	GWML2
1.1	BoM		OM Measurements	SWG
	DOW	is OM_Measurement: that constrains the result to be a	_	5 W G
			in the model, to	
		gml:Measurement, so a single	OM_Observations	
		value with a uom. We have ranges		
1.2	DaM	in the database	N. 1'C	O & M CWC
1.2	BoM	OM_Observation featureOfInterest	Modify O&M to	O&M SWG
		can be the samplingFeature	have ultimate	No action
		(GW_Well) or the sampledFeature	featureOfInterest	required
		(GW_Aquifer). For some observed	(0n) and	required
		properties (e.g. pH) the former	samplingStrategy	
		doesn't make sense, so need to be	(0n) for	
		able to distinguish the two. See	intermediate	
1.2	Haca	discussion below.	sampling features.	CWAGA
1.3	USGS	Screen hole size only has one	Expand to two	GWML2
		dimension and does not account for	fields:	SWG
		non-circular holes, i.e. slits	screenHoleLength,	
	TD G / DD G) (screenHoleWidth	- .
2.1	JRC / BRGM	Needs a dedicated action to involve	INSPIRExWFD	Later version
	- GSG	relevant EU parties	pilot	
2.2	BRGM -	Pointing to documentation is really	A	Later version
	CSIRO –	open in the current model	'Recommendation'	
	GSC		example could be	
			provided based on	
			the EU experience	
2.3	BoM-CSIRO	<gwml2:gwareayield></gwml2:gwareayield>	Change cardinality	Cardinality
		Documentation has "Type of yields	to (0n), data type.	changed
		(of the aquifer or management	Use	26/8/2015
		area): e.g. specific yield, safe yield,	O&M:observedProp	
		license yield etc. but excludes well	erty to specify the	
		yield. TBD" The cardinality (01)	yield type.	
		and data type (OM_Measurement)		

		appear to contradict this. What is		
		gwml2:gwAreaYield used for and		
		how do we distinguish the various		
		yield types?		
2.4	BoM-CSIRO	Relationship	Further testing is	Further testing
		between <gwml2:gwareawaterbu< th=""><th>required to ensure</th><th>required</th></gwml2:gwareawaterbu<>	required to ensure	required
		<u>dget</u> > and < <u>gwml2:gwAreaYield</u> >	appropriate	
		is unclear. Need to be able to	properties can be	
		populate values of 'unallocated	captured.	
		groundwater' (% and/or ML),		
		'current entitlement' (% and/or ML),		
		'entitlement limit' (ML).		
3.1	GNS / UZ	Linking from GWML2 features to	Xlink:href	Later version
		SOS service where the actual	GetObservationById	
		observations and time-series are	, OM:Parameter	
		store		
3.2	CSIRO/FedU	The featureOfInterest for the	Modify OMXML to	O&M SWG
	ni	observations was mapped to the	have both	
		GW_Well (i.e. the	featureOfInterest and	As above
		samplingFeature), but it should be	sampledFeature	
		the ultimate featureOfInterest (e.g.	properties.	
		the GW_FluidBody)		
4.1	USGS	Screen hole size has one dimension	Expand to two	As above
		and does not account for non-	fields:	
		circular holes, i.e. slits.	screenHoleLength,	
			screenHoleWidth.	
4.2	GNS /UZ	Mapping from GWML2 features	Manual program	Further testing
		and time-series into domain	codes, specific	required
		modelling tools is still in early	implementations	
		stages.	necessary.	
4.3	USGS	Mapping from GWML2 features	Common	Further testing
		and time-series into domain	vocabularies and	required
		modelling tools is still in early	specific	
		stages.	implementations	
			needed.	
4.4	USGS	Specific capacity values of wells	Accommodate in	Check with
		missing	pump test, well or	Eric/Sylvain
		_	aquifer test	-
			packages	
L	1	I	1 1	

4.5	USGS	Common standard vocabulary needed for lithology terms	Develop or nominate a standard lithology	Later version
			vocabulary / service	With
			as a best practice	recommendati
				on in spec to
				use standard
				vocab
5.1	BRGM -	GWML2 –INSPIRE mapping:	Open.	As above
	NRCan	revisit formalism to be more		
		machine readable.	Would be easier if	
			we had 2 ontologies	
			to map.	
5.2	BRGM -	GWML2 -INSPIRE : how to	As per GeoSciML4?	As above
	NRCan	ensure compatibility	_	
5.3	CSIRO	HY_FEATURES mapping	Mapping to be	September2015
		incomplete	discussed at	
			HydroDWG	Resolved in
				Orleans (gw
				removed)

Issue 1.2 Discussion:

The Observations & Measurements specification proposes two patterns for featureOfInterest:

- (1) the feature of interest can either refer to the real world object that is being observed, or
- (2) to a sampling feature (SF_SamplingFeature) that acts as a proxy for the real world feature (which is then accessible through the sampling feature's sampledFeature property).

Because the property featureOfInterest has cardinality 1..1, a data provider must choose one of these approaches. Problems occur when a sampling feature is chosen: while many observations can refer to the same domain feature, it is impossible to navigate back to the sampling feature. Solutions have been proposed using OM_Process to document the relationship between the observation and the sampling feature, but they are cumbersome and require much encoding. Consequently, the JSON (OGC 15-100) and RDF encodings for O&M include an extra samplingRegime property that is absent from the GML encoding. A change request should be issued to correct this in GML. In GWML2, there is no restriction on featureOfInterest—it can refer to a real world feature or a sampling feature.

Annex D: Revision history

Date	Release	Author	Paragraph modified	Description
2014-05-20	0.1.0	Bruce Simons	All	Initial internal version
2014-06-04	0.2.0	Boyan Brodaric	All	More complete internal version
2014-08-04	0.3.0	Sylvain Grellet	All	XML instance examples added
2014-08-11	0.3.1	Boyan Brodaric	All	Minor wording changes
2014-08-26	0.3.2	Eric Boisvert	All	Minor wording changes
2015-07-21	0.4	Boyan Brodaric	All	All revised except 9, 10, and Annex A.
2015-08-09	0.4.1	Pater Dahlhaus	All	Minor wording changes
2015-08-21	0.4.2	Jessica Lucido	All	Minor wording changes
2015-08-25	0.4.3	Bruce Simons	All	Minor edits
2015-08-25	0.4.4	Alexander Kmoch	All	Minor edits
2015-09-01	2.1	Boyan Brodaric	All	Final edits
2016-03-21	2.1	Scott Simmons	All	Preparation for publication

Annex E: Bibliography

- (Boisvert & Brodaric, 2012) Boisvert, B., Brodaric, B., 2012, GroundWater Markup Language (GWML) Enabling Groundwater Data Interoperability in Spatial Data Infrastructures. Journal of Hydroinformatics, 14(1):93–107.
- (Brodaric & Booth, 2011) Brodaric, B, Booth, N., 2011, Groundwater Interoperability Experiment, FINAL REPORT. OGC 10-194r3, Open Geospatial Consortium, 48 pp.
- (INSPIRE, 2013) INSPIRE, 2013, D2.8.II.4 Data Specification on Geology Draft Technical Guidelines. D2.8.II.4_v3.0 rc3. European Commission, Thematic Working Group Geology. 369 pp.
- (Lohman, 1972) Lohman, S.W., 1972, Definitions of selected ground-water terms, revisions and conceptual refinements. Water Supply Paper 1988, U.S. Geological Survey, 21 pp.
- (ASCE, 1987) American Society of Civil Engineers, 1987, Ground water management. ASCE Manual and Reports on Engineering Practice No. 40, New York, 263 pp.
- (IGH0556) WMO, UNESCO, 2012, Groundwater Divide. In: International Glossary of Hydrology, WMO-No. 385. Geneva, Switzerland, 471 pp. http://webworld.unesco.org/water/ihp/db/glossary/glu/EN/GF0556EN.HTM.
- (IGH1397) WMO, UNESCO, 2012, Well. In: International Glossary of Hydrology, WMO-No. 385. Geneva, Switzerland, 471 pp. http://webworld.unesco.org/water/ihp/db/glossary/glu/EN/GF1397EN.HTM.
- (Heath, 1983) Heath, R. C., 1983, Basic ground-water hydrology. Water-Supply Paper 2220, U.S. Geological Survey, 86 pp.
- (ANS, 1980) American Nuclear Society, 1980, American national standard for evaluation of radionuclide transport in groundwater for nuclear power sites. ANSI/ANS-2.17-1980, American Nuclear Society, La Grange Park, Illinois.