# **Open Geospatial Consortium Inc.**

Date: 2010-10-27

Reference number of this Document: OGC 09-110r3

Version: 2.0.0

Category: OpenGIS® Interface Standard

Editor: Peter Baumann

# **OGC® WCS 2.0 Interface Standard - Core**

Copyright © 2010 Open Geospatial Consortium To obtain additional rights of use, visit <u>http://www.opengeospatial.org/legal/</u>.

#### Warning

This document is an OGC Member approved international standard. This document is available on a royalty free, non-discriminatory basis. Recipients of this document are invited to submit, with their comments, notification of any relevant patent rights of which they are aware and to provide supporting documentation.

Document type:OpenGIS® Interface StandardDocument subtype:CoreDocument stage:ApprovedDocument language:English

#### License Agreement

Permission is hereby granted by the Open Geospatial Consortium, ("Licensor"), free of charge and subject to the terms set forth below, to any person obtaining a copy of this Intellectual Property and any associated documentation, to deal in the Intellectual Property without restriction (except as set forth below), including without limitation the rights to implement, use, copy, modify, merge, publish, distribute, and/or sublicense copies of the Intellectual Property, and to permit persons to whom the Intellectual Property is furnished to do so, provided that all copyright notices on the intellectual property are retained intact and that each person to whom the Intellectual Property is furnished agrees to the terms of this Agreement.

If you modify the Intellectual Property, all copies of the modified Intellectual Property must include, in addition to the above copyright notice, a notice that the Intellectual Property includes modifications that have not been approved or adopted by LICENSOR.

THIS LICENSE IS A COPYRIGHT LICENSE ONLY, AND DOES NOT CONVEY ANY RIGHTS UNDER ANY PATENTS THAT MAY BE IN FORCE ANYWHERE IN THE WORLD.

THE INTELLECTUAL PROPERTY IS PROVIDED "AS IS", WITHOUT WARRANTY OF ANY KIND, EXPRESS OR IMPLIED, INCLUDING BUT NOT LIMITED TO THE WARRANTIES OF MERCHANTABILITY, FITNESS FOR A PARTICULAR PURPOSE, AND NONINFRINGEMENT OF THIRD PARTY RIGHTS. THE COPYRIGHT HOLDER OR HOLDERS INCLUDED IN THIS NOTICE DO NOT WARRANT THAT THE FUNCTIONS CONTAINED IN THE INTELLECTUAL PROPERTY WILL MEET YOUR REQUIREMENTS OR THAT THE OPERATION OF THE INTELLECTUAL PROPERTY WILL BE UNINTERRUPTED OR ERROR FREE. ANY USE OF THE INTELLECTUAL PROPERTY SHALL BE MADE ENTIRELY AT THE USER'S OWN RISK. IN NO EVENT SHALL THE COPYRIGHT HOLDER OR ANY CONTRIBUTOR OF INTELLECTUAL PROPERTY RIGHTS TO THE INTELLECTUAL PROPERTY BE LIABLE FOR ANY CLAIM, OR ANY DIRECT, SPECIAL, INDIRECT OR CONSEQUENTIAL DAMAGES, OR ANY DAMAGES WHATSOEVER RESULTING FROM ANY ALLEGED INFRINGEMENT OR ANY LOSS OF USE, DATA OR PROFITS, WHETHER IN AN ACTION OF CONTRACT, NEGLIGENCE OR UNDER ANY OTHER LEGAL THEORY, ARISING OUT OF OR IN CONNECTION WITH THE IMPLEMENTATION, USE, COMMERCIALIZATION OR PERFORMANCE OF THIS INTELLECTUAL PROPERTY.

This license is effective until terminated. You may terminate it at any time by destroying the Intellectual Property together with all copies in any form. The license will also terminate if you fail to comply with any term or condition of this Agreement. Except as provided in the following sentence, no such termination of this license shall require the termination of any third party end-user sublicense to the Intellectual Property which is in force as of the date of notice of such termination. In addition, should the Intellectual Property, or the operation of the Intellectual Property, infringe, or in LICENSOR's sole opinion be likely to infringe, any patent, copyright, trademark or other right of a third party, you agree that LICENSOR, in its sole discretion, may terminate this license without any compensation or liability to you, your licensees or any other party. You agree upon termination of any kind to destroy or cause to be destroyed the Intellectual Property together with all copies in any form, whether held by you or by any third party.

Except as contained in this notice, the name of LICENSOR or of any other holder of a copyright in all or part of the Intellectual Property shall not be used in advertising or otherwise to promote the sale, use or other dealings in this Intellectual Property without prior written authorization of LICENSOR or such copyright holder. LICENSOR is and shall at all times be the sole entity that may authorize you or any third party to use certification marks, trademarks or other special designations to indicate compliance with any LICENSOR standards or specifications.

This Agreement is governed by the laws of the Commonwealth of Massachusetts. The application to this Agreement of the United Nations Convention on Contracts for the International Sale of Goods is hereby expressly excluded. In the event any provision of this Agreement shall be deemed unenforceable, void or invalid, such provision shall be modified so as to make it valid and enforceable, and as so modified the entire Agreement shall remain in full force and effect. No decision, action or inaction by LICENSOR shall be construed to be a waiver of any rights or remedies available to it.

None of the Intellectual Property or underlying information or technology may be downloaded or otherwise exported or reexported in violation of U.S. export laws and regulations. In addition, you are responsible for complying with any local laws in your jurisdiction which may impact your right to import, export or use the Intellectual Property, and you represent that you have complied with any regulations or registration procedures required by applicable law to make this license enforceable

# Content

# Page

i.	Preface	V
ii.	Terms and definitions	V
iii.	Submitting organizations	V
iv.	Document Contributor Contact Points	'n
v.	Revision history	'n
vi.	Changes to the OpenGIS <sup>®</sup> Abstract Specification	'n
vii.	Future Work	'n
1	Scope	1
2	Conformance	1
3	Normative references	1
4 4 4 4 4 4	GML coverage offered coverage (coverage) subsetting (coverage) trimming	2 2 2 3
5 5 5 5 5 5 5	UML notation Data dictionary tables Namespace prefix conventions XPath / Schematron notation	3 3 4 4
6 6 6 6 6	OfferedCoverage Coverages ServiceParameters	4 5 6 6
7 7 7	1 71	9
8 8 8		1 1 1 2
11	Copyright © 2010 Open Geospatial Consortiur	п

8.2.3	Sample GetCapabilities response	14
8.2.4	GetCapabilities exceptions	16
8.3	DescribeCoverage operation	16
8.3.1	DescribeCoverage request	16
8.3.2	DescribeCoverage response	16
8.3.3	DescribeCoverage exceptions	20
8.4	GetCoverage operation	20
8.4.1	GetCoverage request	21
8.4.2	GetCoverage response	24
8.4.3	GetCoverage exceptions	27
8.5	Information Coherence	28
9 Ext	ensions	28
9.1	Index-based subsetting	
9.2	Protocol binding	29
9.3	Coverage encoding formats	
Bibliograp	hy	30
Annex A (	normative) Abstract test suite	31
A 1	Conformance Test Class: core	
A.1.1	Coverage structure contains Envelope	
A.1.2	Coverage structure contains srsName	
A.1.3	Coverage structure contains axisLabels	
A.1.4	Coverage element name dictionary	
A.1.5	Coverage element name lookup	
A.1.6	ServiceMetadata structure	
A.1.7	GetCapabilities: Profile lists valid external conformance classes	
A.1.8	GetCapabilities response contents: OperationsMetadata	
A.1.9	Request base	
A.1.10	Service name	
A.1.11	Version value	
A.1.12		
A.1.12	Correct <i>GetCapabilities</i> response structure	
A.1.14	GetCapabilities response contents: service metadata	
A.1.14	GetCapabilities response contents: CoverageSummary	
A.1.16		
A.1.17	Correct <i>DescribeCoverage</i> request structure	
A.1.18	Valid coverage identifiers in <i>DescribeCoverage</i> request	
A.1.19		
A.1.20		
A.1.20	Correct DescribeCoverage response contents	
A.1.22		
A.1.23	DescribeCoverage exceptions	
A.1.24	• •	
A.1.25	GetCoverage request structure	
A.1.26		
A.1.20		
A.1.27	GetCoverage request parameter dimension	
A.1.29		
11.1.49	The suprovide unitension subsetting in Ocicoveruge	די

A.1.30	GetCoverage trimming within coverage limits	41
A.1.31	GetCoverage slicing within coverage limits	41
A.1.32	GetCoverage response structure	41
A.1.33	Correct coverage representation in GetCoverage result	42
A.1.34	Correct coverage contents in GetCoverage result	42
A.1.35	GetCoverage trimming operation	42
A.1.36	GetCoverage slicing operation	
A.1.37	Dimension subsetting sequence invariance in GetCoverage	43
A.1.38	GetCoverage exceptions	43
A.1.39	Information coherence across request types	44
A.1.40	Grid subsetting	44
A.1.41	Protocol binding extensions	
A.1.42	Coverage encoding format extensions	45

# Tables

# Page

Table 1	— Namespace mappings	4
Table 2	— WCS CoverageOfferings components	5
Table 3	WCS OfferedCoverage components	5
Table 4	WCS WcsServiceParameters components	7
Table 5	- WCS WCSServiceMetadata additional components	8
Table 6	— DescribeCoverage components	17
Table 7	- WCS CoverageDescriptions components	18
Table 8	- WCS CoverageDescription components	18
Table 9	— Exception codes for DescribeCoverage operation	20
Table 10	— WCS GetCoverage operation request	21
Table 11	- WCS DimensionSubset structure	22
Table 12	- WCS DimensionTrim structure	23
Table 13	- WCS DimensionSlice structure	23
Table 14	- Exception codes for GetCoverage operation	

# i. Preface

This document specifies the service core of an OGC Web Coverage Service (WCS). As such, it is based on the GML Application Schema for Coverages [OGC 09-146r1], OWS Common [OGC 06-121r9], and OGC Abstract Topic 6 [OGC 07-011].

Suggested additions, changes, and comments on this draft document are welcome and encouraged. Such suggestions may be submitted by email message or by making suggested changes in an edited copy of this document.

# ii. Terms and definitions

This document uses the standard terms defined in Subclause 5.3 of [OGC 06-121r9], which is based on the ISO/IEC Directives, Part 2, Rules for the structure and drafting of International Standards. In particular, the word "shall" (not "must") is the verb form used to indicate a requirement to be strictly followed to conform to this standard.

# iii. Submitting organizations

The following organizations have submitted this Interface Specification to the Open Geospatial Consortium, Inc.:

- Jacobs University Bremen
- National Center for Atmospheric Research (NCAR)
- Oracle USA
- PCI Geomatics Inc.
- ERDAS, Inc.

- EOX IT Services GmbH
- Spot Image
- BAE Systems C3I Systems
- Natural Environment Research Council (NERC)
- George Mason University

# iv. Document Contributor Contact Points

Name	Organization
Peter Baumann	Jacobs University Bremen, rasdaman GmbH
Andrei Aiordachioaie	Jacobs University Bremen
Jinsongdi Yu	Jacobs University Bremen
Arliss Whiteside	BAE Systems
Max Martinez	ERDAS, Inc.

# v. Revision history

Date	Release	Author	Paragraph modified	Description
2009-11-08		Peter Baumann, Andrei Aiordachioiae	All	Created

# vi. Changes to the OpenGIS<sup>®</sup> Abstract Specification

The OpenGIS<sup>®</sup> Abstract Specification does not require any changes to accommodate the technical contents of this (part of this) document.

# vii. Future Work

Based on this WCS core interface standard, several extensions are foreseen; see [6] for a tentative list.

# Foreword

This version 2.0 of the Web Coverage Service (WCS) Interface Standard improves (but does not supersede) previous version 1.1.2 [1]. Technical changes from WCS version 1.1.2 include building on the GML 3.2 encoding of coverages, and dividing the standard into this core plus multiple extensions.

This document includes one annex; this annex is normative.

Attention is drawn to the possibility that some of the elements of this document may be the subject of patent rights. The Open Geospatial Consortium Inc. shall not be held responsible for identifying any or all such patent rights.

Recipients of this document are requested to submit, with their comments, notification of any relevant patent claims or other intellectual property rights of which they may be aware that might be infringed by any implementation of the standard set forth in this document, and to provide supporting documentation.

# Introduction

The OGC Web Coverage Service (WCS) supports electronic retrieval of geospatial data as "coverages" – that is, digital geospatial information representing space/time-varying phenomena.

This document specifies the WCS core; every implementation of a WCS shall adhere to this standard. This standard thus defines only basic requirements. Extensions to the core will define extensions to meet additional requirements, such as the response encoding. Indeed, additional extensions are required in order to completely specify a WCS for implementation.

A WCS provides access to coverage data in forms that are useful for client-side rendering, as input into scientific models, and for other clients. The WCS may be compared to the OGC Web Feature Service (WFS) [4] and the Web Map Service (WMS) [5]. As WMS and WFS service instances, a WCS allows clients to choose portions of a server's information holdings based on spatial constraints and other query criteria.

Unlike WMS, which portrays spatial data to return static maps (rendered as pictures by the server), the Web Coverage Service provides available data together with their detailed descriptions; defines a rich syntax for requests against these data; and returns data with its original semantics (instead of pictures) which may be interpreted, extrapolated, etc., and not just portrayed.

Unlike WFS, which returns discrete geospatial features, the Web Coverage Service returns coverages representing space/time-varying phenomena that relate a spatio-temporal domain to a (possibly multidimensional) range of properties. As such, WCS focuses on coverages as a specialized class of features and, correspondingly, defines streamlined functionality.

WCS 2.0 uses the coverage model of the GML Application Schema for Coverages [OGC 09-146r1] which has been developed with the goal that coverages handled by a WCS can be more easily interchanged with other OGC services. WCS 2.0 supports all coverage types supported by said Application Schema; it is not constrained to quadrilateral grid coverages like previous WCS versions.

Explanations and best practices for users and implementers of WCS 2.0 are provided in [6].

# OGC® WCS 2.0 Interface Standard -Core

## 1 Scope

This document specifies how a Web Coverage Service (WCS) offers multi-dimensional coverage data for access over the Internet. This document specifies a core set of requirements that a WCS implementation must fulfil. WCS extension standards add further functionality to this core; some of these are required in addition to the core to obtain a complete implementation. This document indicates which extensions, at a minimum, need to be considered in addition to this core to allow for a complete WCS implementation.

This core does not prescribe support for any particular coverage encoding format. This also holds for GML as a coverage delivery format: while GML constitutes the canonical format for the *definition* of WCS, it is not required by this core that a WCS *implements* the GML coverage format. WCS extensions specifying use of data encoding formats in the context of WCS are designed in a way that the GML coverage information contents specified in this core is consistent with the contents of an encoded coverage.

### 2 Conformance

Standardization target are WCS 2.0 implementations (currently: servers).

This document establishes a single requirements class, *core*, of <u>http://www.opengis.net/spec/WCS/2.0/req/core</u> with a single pertaining conformance class, *core*, with URI <u>http://www.opengis.net/spec/WCS/2.0/conf/core</u>. Requirements and conformance test URIs defined in this document are relative to <u>http://www.opengis.net/spec/WCS/2.0/</u>.

Annex A lists the conformance tests which shall be exercised on any software artefact claiming to implement an OGC WCS.

# **3** Normative references

This *OGC WCS 2.0 Core* specification consists of the present document and an XML Schema. The complete specification is identified by OGC URI <u>http://www.opengis.net/spec/WCS/2.0</u>, the document has OGC URI <u>http://www.opengis.net/doc/IS/WCS/2.0</u>.

The complete specification is available for download from <u>http://www.opengeospatial.org/standards/wcs</u>; additionally, the XML Schema is posted online at <u>http://schemas.opengis.net/wcs/2.0/</u> as part of the OGC schema repository. In the event of a discrepancy between bundled and schema repository versions of the XML Schema files, the schema repository shall be considered authoritative.

The following normative documents contain provisions that, through reference in this text, constitute provisions of this specification. For dated references, subsequent amendments to,

or revisions of, any of these publications do not apply. For undated references, the latest edition of the normative document referred to applies.

OGC 07-036, *Geography Markup Language (GML) Encoding Standard*, version 3.2.1 Conformance classes used:

• GML writing

OGC 06-121r9, OGC Web Service Common Specification, version 2.0

Conformance classes used:

• GetCapabilities operation (Clause 7)

OGC 09-146r1, OGC<sup>®</sup> GML Application Schema for Coverages, version 1.0

Conformance classes used:

• gml-coverage

OGC 10-151, OGC<sup>®</sup> Web Coverage Service 2.0 Interface Standard – Index Subsetting Extension, version 1.0

Conformance classes used:

• index-subsetting

# 4 Terms and definitions

For the purposes of this document, the terms and definitions given in the above references apply. In addition, the following terms and definitions apply.

#### 4.1 coverage

feature that acts as a function to return values from its range for any direct position within its spatiotemporal domain [OGC 07-111]

# 4.2 GML coverage

feature which is a concrete subclass (specialization) of gmlcov:AbstractCoverage

NOTE The term "GML coverage" does not imply that such a coverage always needs to be represented by a GML document; a coverage can well be represented by some well-known encoding different from GML as long as the data model contents is semantically equivalent.

# 4.3 offered coverage

extended  $\rightarrow GML$  coverage structure, stored on a WCS server and accessible by clients via WCS operations, which additionally carries WCS service relevant information

#### 4.4 (coverage) subsetting

operation on  $\rightarrow GML$  coverages which, for a coverage provided, extracts part or all of its cell/value pairs and returns a  $\rightarrow GML$  coverage containing these cell/value pairs

# 4.5 (coverage) trimming

 $\rightarrow$  *GML coverage* subsetting operation which returns a  $\rightarrow$ *coverage* with the same number of dimensions as the input  $\rightarrow$  *GML coverage* 

# 4.6 (coverage) slicing

 $\rightarrow$  *GML coverage* subsetting operation which returns a  $\rightarrow$  *GML coverage* with a reduced number of dimensions as compared to the input  $\rightarrow$  *GML coverage* 

# 5 Conventions

# 5.1 Use of term "coverage"

The definition of "coverage" in Subclause 4.1 is the generic one provided by Abstract Topic 6 [OGC 07-111]. The term "GML coverage" is coined to denote the concrete data structure definition provided in the document on hand, relying on the GML Application Schema for Coverages [OGC 09-146r1] and SWE Common [OGC 08-094].

For the remainder of this document, "coverage" shall be understood as shorthand for "GML coverage" unless explicitly stated otherwise.

# 5.2 UML notation

Unified Modeling Language (UML) static structure diagrams appearing in this specification are used as described in Subclause 5.2 of OGC Web Service Common [OGC 06-121r9]. Further, the following conventions hold:

- UML elements having a package name of "OWS Common" are those defined in the UML model of OWS Common [OGC 06-121r9].
- UML elements having a package name of GML are those defined in the UML model of GML [OGC 07-036].
- UML elements having a package name of "SWE Common" are those defined in the UML model of SWE Common [OGC 08-094].
- UML elements having a package name of GMLCOV are those defined in the UML model of the GML Application Schema for Coverages [OGC 09-146r1].
- UML elements not qualified with a package name are those defined in this Standard.
- UML data type Any is used here as an equivalence to XML's xsd:any.

# **5.3 Data dictionary tables**

The UML model data dictionary is specified herein in a series of tables. The contents of the columns in these tables are described in Subclause 5.5 of [OGC 06-121r9]. The contents of these data dictionary tables are normative, including any table footnotes.

For the reader's convenience, table rows describing inherited components are shaded.

## 5.4 Namespace prefix conventions

The following namespaces are used in this document. The prefix abbreviations used constitute conventions used here, but are **not** normative. The namespaces to which the prefixes refer are normative, however.

Prefix	Namespace URI	Description
xsd	http://www.w3.org/2001/XMLSchema	XML Schema
gml	http://www.opengis.net/gml/3.2	GML 3.2.1
gmlcov	http://www.opengis.net/gmlcov/1.0	GML Application Schema for Coverages 1.0
wcs	http://www.opengis.net/wcs/2.0	WCS 2.0

Table 1— Namespace mappings

# 5.5 XPath / Schematron notation

Requirements on the contents of XML documents, derivation of complex entities, and the contents of WCS responses are specified herein using XPath 2.0 and Schematron.

# 5.6 Multiple representations

When multiple representations of the same information are given in a specification document, then reference to the XML schema takes precedence.

# 6 WCS data model

# 6.1 Overview

This clause specifies the underlying coverage data model used in the later clauses of this standard. For reasons of extensibility and flexibility, many components of the core GML structure CoverageOfferings introduced in this standard are left underspecified (e.g., in terms of multiplicity of the elements or proper semantics and use of a component), sometimes even in cases where other standards applying (like OWS Common and SWE Common) leave such details open. Any item thus underspecified can be handled arbitrarily by implementations – among others, a server is free to deliver optional elements or not, and a client is free to ignore optional elements when present. Note, however, that WCS extensions may regulate further syntax and semantics of such underspecified items.

A WCS server offers a – possibly empty – set of coverage objects. The offering of a WCS server is described by a single instance of type CoverageOfferings. The components of CoverageOfferings are as shown in Figure 1 and Table 2.

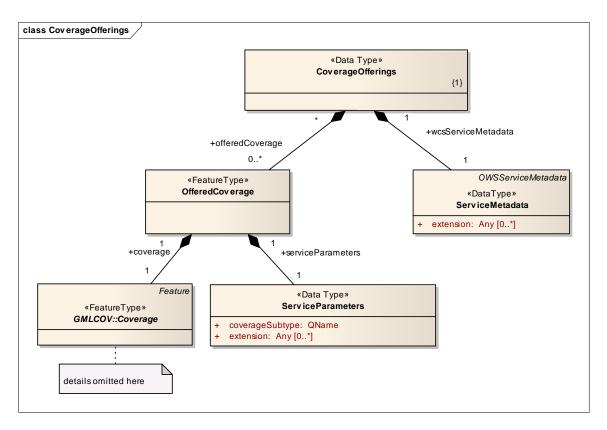


Figure 1 — CoverageOfferings UML class diagram

Name	Definition	Data type	Multiplicity
offered- Coverage	Set of coverages offered by this service	OfferedCoverage	zero or more (optional)
service- Metadata	Information specific to this WCS service as a whole	ServiceMetadata	one (mandatory)

# 6.2 OfferedCoverage

An OfferedCoverage is a coverage as specified in the GML Application Schema for Coverages [OGC 09-146r1] and the further standards referenced therein. The components of an OfferedCoverage are detailed in Figure 1 and Table 3.

Name	Definition	Data type	Multiplicity
coverage	The coverage	GMLCOV::Coverage	one (mandatory)
service- Parameters	Service parameters individual for the coverage on hand	ServiceParameters	zero or more (optional)

 Table 3
 — WCS OfferedCoverage components

Coverages are uniquely identified within a service through the GML:: Id attribute of the root of the coverage component. The corresponding requirement is stated in Subclause 8.5.

NOTE Class GMLCOV:: AbstractCoverage inherits this attribute from class GML:: AbstractFeature according to GML [OGC 07-036] and the GML Application Schema for Coverages [OGC 09-146r1].

## 6.3 Coverages

Coverages offered through a WCS need to fulfil particular requirements to allow for the WCS operations. Concretely, coordinate-based subsetting is based on the gml:Envelope structure of a coverage; to this end, this optional GML element is made mandatory in this Core. The gml:Envelope is part of the gml:boundedBy element which is defined in gml:AbstractFeature, cf. [OGC 09-146r1]. As both *DescribeCoverage* and *GetCoverage* responses inherit from gml:AbstractFeature, the gml:boundedBy element can be provided by both.

### **Requirement 1** /req/core/structure-boundedBy:

The coverage element of every gmlcov:OfferedCoverage shall contain a valid gml:boundedBy element.

Dependency: http://www.opengis.net/spec/GMLCOV/1.0/conf/gml-coverage

NOTE Requirements on the contents of this element are specified in [OGC 07-036].

Additionally, this gml:boundedBy element shall specify an srsName attribute.

#### **Requirement 2** /req/core/structure-with-srsName:

The srsName attribute in the gml:Envelope element of a gmlcov:OfferedCoverage shall not be empty.

Dependency: http://www.opengis.net/spec/GMLCOV/1.0/conf/gml-coverage

NOTE Requirements on the contents of this attribute are specified in [OGC 07-036].

The gml:boundedBy element of a coverage shall specify an axisLabels attribute containing the coverage's dimension axis names. This is necessary as domain subsetting refers to them.

#### **Requirement 3** /req/core/structure-with-axisLabels:

The axisLabels attribute in the gml:Envelope element of a gmlcov:OfferedCoverage **shall** not be empty.

Dependency: http://www.opengis.net/spec/GMLCOV/1.0/conf/gml-coverage

NOTE Requirements on the contents of this attribute are specified in [OGC 07-036].

It follows the construction rules given in OWS Common [OGC 06-121r9].

#### 6.4 ServiceParameters

WCS ServiceParameters include coverage-specific information about functionality the server can offer on a particular coverage (as opposed to the overall service description pro-

vided by ServiceMetadata, see Subclause 6.5). The definition of ServiceParameters is shown in Figure 2 and Table 4.

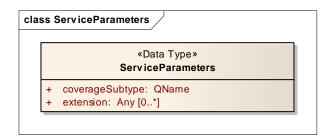


Figure 2 — ServiceParameters UML class diagram

Name	Definition	Data type	Multiplicity
coverage- Subtype	Indicator of the type of cover- age	QName	one (mandatory)
extension	Any kind of ancillary data	Any	zero or more (optional)

 Table 4
 — ServiceParameters components

Component CoverageSubtype characterizes the type of the OfferedCoverage. This information is delivered in *GetCapabilities* and *DescribeCoverage* to allow clients an estimation of the amount of data to be expected in the domain and range set.

# **Requirement 4** /req/core/coverageSubtype-content:

The coverageSubtype in the ServiceParameters of an OfferedCoverage **shall** indicate the coverage's type.

NOTE Both domain set and range set of a coverage can become quite large; which of these can become unwieldy for complete transfer is determined by the type of the coverage. In gridded coverages, for example, the range set usually is the large part. In multi-solid coverages the domain set may become large while the range set usually will be small.

Normally, the coverage type will be given by one of the concrete (instantiateable) coverage types defined in the GML Application Schema for Coverages [OGC 09-146r1]. However, WCS extensions may derive further coverage types, and these are candidates for the Cov-erageSubtype as well.

#### **Requirement 5** /req/core/coverageSubtype-reference:

The content model definition of the coverage type referenced in the coverageSubtype in the ServiceParameters of an OfferedCoverage **shall** either be normatively referenced by this WCS Core or by a WCS extension requirements class supported by the server.

Component extension is provided as a canonical place for extensions to define coveragespecific service quality information which is not part of Coverage. It follows the construction rules given in OWS Common [OGC 06-121r9].

# OGC 09-110r3

The ServiceParameters section is delivered – in different shapes – in both *GetCapabilities* and *DescribeCoverage* response, but is not included in the coverage when delivered via *GetCoverage*.

## 6.5 ServiceMetadata

WCS ServiceMetadata provide service details plus information about the concrete service capabilities of the WCS service as a whole (as opposed to coverage-specific Service-Parameters, see Subclause 6.4). The definition of ServiceMetadata follows OWS Common [OGC 06-121r9]. The additional element extension within ServiceMetadata defines a canonical place for additional information eventually provided by WCS extension standards. This is shown in Figure 3, Table 5, and Table 9.

### Requirement 6 /req/core/serviceMetadata-structure:

The ServiceMetadata structure shall adhere to Figure 3 and Table 5.

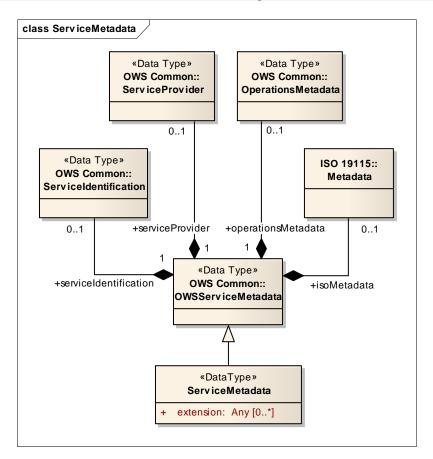


Figure 3 — ServiceMetadata UML class diagram

Table 5	— ServiceMetadata	additional	components
---------	-------------------	------------	------------

Name	Definition	Data type	Multiplicity
extension	Any kind of ancillary infor- mation about the service	Any	zero or more (optional)

Among other information, the URI identifiers of all conformance classes of OGC standards supported in addition to this WCS Core are published by the server.

### **Requirement 7** /req/core/conformance-class-in-profile:

Each element in the Profile list of the ServiceMetadata **shall** be the identifier of an OGC Interface Standard conformance class.

NOTE Typically, these will be WCS extensions and application profiles.

The operations metadata specified in OWS Common [OGC 06-121r9] describe the request types supported by the server. For the WCS Core, these are *GetCapabilities*, *DescribeCoverage*, and *GetCoverage*; extensions may add further request types to this list.

# **Requirement 8** /req/core/operationsMetadata:

The OperationsMetadata component **shall** contain three Operation instances with case-sensitive name values "GetCapabilities", "DescribeCoverage", and "GetCoverage", respectively.

NOTE 1 Further operation instances can be present, this is only a minimum requirement of this WCS Core – extensions may add further request types.

NOTE 2 See [OGC 06-121r9] for proper use of the many optional elements in an OWS Common ServiceMetadata structure.

NOTE 3 OWS Common 2.0 [OGC 06-121r9], for historical reasons, uses different names for Service-Metadata. In said standard, Figure 3 uses "OWSServiceMetadata", Table 8 uses "service metadata document", and owsGetCapabilities.xsd uses "CapabilitiesBaseType". (The name CapabilitiesBaseType is used because the XML encoding of service metadata is commonly named Capabilities, and the suffix "Base" is used because it does not include any Contents, since not all services have Contents). Except for not including Contents in the XML Schema, all three names mean the same service metadata.

# 7 WCS service model

# 7.1 WCS operation types

The WCS interface herein specified supports retrieval of geospatial coverage data – that is, digital geospatial information representing space/time-varying phenomena [OGC 07-011]. To this end, the WCS interface specifies the following operations that may be invoked by a WCS client and performed by a WCS server:

a) *GetCapabilities* – This operation allows a client to request information about the server's capabilities and coverages offered (see Subclause 8.2).

b) *DescribeCoverage* – This operation allows a client to request detailed metadata on selected coverages offered by a server (see Subclause 8.3).

c) *GetCoverage* – This operation allows a client to request a coverage comprised of selected range properties at a selected set of spatio-temporal locations, expedited in some coverage encoding format (see Subclause 8.4).

NOTE Extensions to this WCS Core may add further operation types.

A client should first, during a sequence of WCS requests, issue a *GetCapabilities* request to the server to obtain an up-to date listing of available data. Then, it may issue a *DescribeCov*-

*erage* request to find out more details about particular coverages offered. To retrieve a coverage or a part thereof, a client will issue a *GetCoverage* request.

NOTE A WCS server can change its offering at any time, in particular: between a *GetCapabilities*, a subsequent *DescribeCoverage*, and a subsequent *GetCoverage* request. Such a change in the service offering can be effected, e.g., through an intervening WCS-T [2] request.

# 7.2 WCS service handling package

The *DescribeCoverage* and *GetCoverage* request types make use of the RequestBase structure which mimics the OWS Common [OGC 06-121r9] RequestBase data structure, with the following adaptations, as shown in in Figure 4 and Table 6:

- Attributes service contains the WCS service name, which is fixed to the string "WCS".
- Attributes version contains the WCS version number, which is fixed to the string "2.0".
- Extension is a placeholder for further request parameters defined by WCS extension standards.

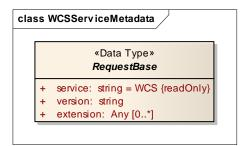


Figure 4 — RequestBase data structure UML class diagram

 Table 6
 — RequestBase components

Name	Definition	Data type	Multiplicity
service	Service name	String, fixed to "WCS"	one (mandatory)
version	Coverage identifiers	String	one or more (mandatory)
extension	Any ancillary information to be sent from client to server	Any	zero or more (optional)

# **Requirement 9** /req/core/requestbase:

All WCS request types shall be a subtype of RequestBase.

NOTE This applies not only to the request types in the Core, but to any request type supported by the service on hand.

### **Requirement 10/req/core/service-name:**

For all WCS request types, the request service parameter **shall** have a fixed value of "WCS".

### **Requirement 11/req/core/version-number:**

For all WCS request types, the request version parameter shall have a fixed value of "2.0".

### 8 WCS operations

#### 8.1 Overview

In this Clause, the WCS core operations *GetCapabilities*, *DescribeCoverage*, and *GetCoverage* are specified. Definition is based on the GML structure specified in Clause 6.

#### 8.2 GetCapabilities operation

A *GetCapabilities* operation, as required by OWS Common [OGC 06-121r9], allows a WCS client to retrieve service metadata and coverages offered by a WCS server.

### 8.2.1 GetCapabilities request

### **Requirement 12/req/core/getCapabilities:**

A *GetCapabilities* request **shall** consist of a GetCapabilities structure as defined in Figure 5 and Table 7.

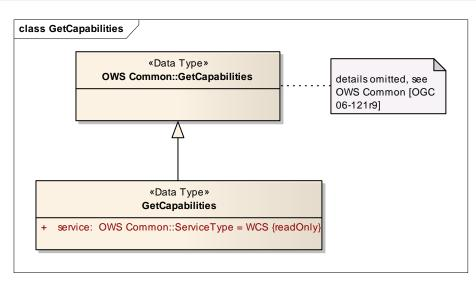


Figure 5 — GetCapabilities operation request UML class diagram

Table 7— GetCapabilities components

Name	Definition	Data type	Multiplicity
service	Service name	String, fixed to "WCS"	one (mandatory)

# 8.2.2 GetCapabilities response

The *GetCapabilities* response document consists of a service metadata section and an optional contents section. Service metadata are those defined in the serviceMetadata component of the server's coverage offering. The contents section delivers information about the coverage offering of the server. Figure 6 and Table 8 show this structure.

#### **Requirement 13/req/core/wcsServiceMetadata-structure:**

The response to a successful *GetCapabilities* request **shall** consist of a Capabilities structure as defined in Figure 6, Table 8, Figure 7, and Table 9.

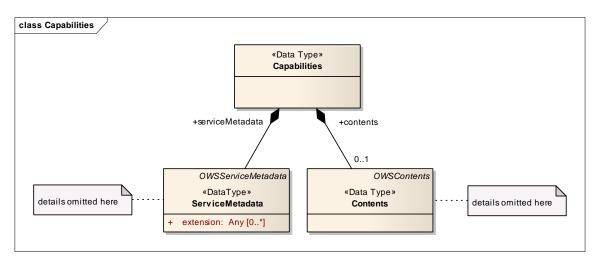
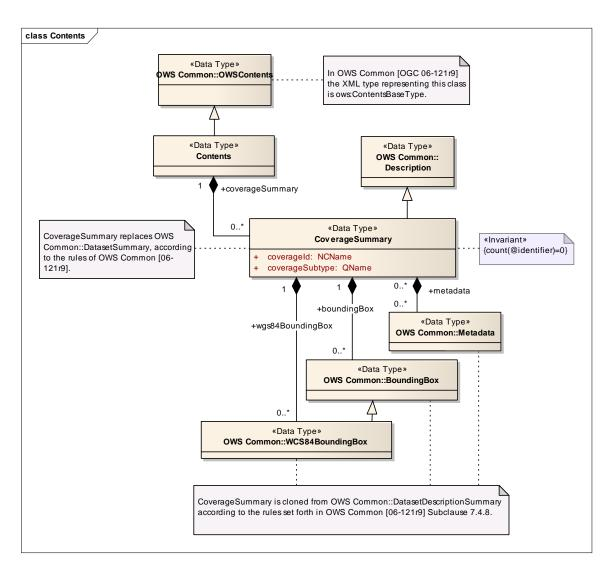


Figure 6 — Capabilities UML class diagram

Name	Definition	Data type	Multiplicity
service- Metadata	Service metadata and func- tionality specific information	ServiceMetadata	one (mandatory)
contents	Information about coverages offered by this service	Contents	zero or one (optional)

Table 8	— Capabilities	components
---------	----------------	------------

The Contents section provides details about the coverages offered by the service. Its structure is derived from the Contents definition in OWS Common [OGC 06-121r9] along the mechanism prescribed there:



# Figure 7 — Contents and CoverageSummary UML class diagram

a) DatasetSummary is renamed to CoverageSummary.

b) This CoverageSummary is extended (over DatasetSummary) with two additionnal components: coverageId and coverageSubtype.

c) The DatasetSummary attribute identifier is omitted (ie, set to cardinality zero in the XML Schema). Identification of items (i.e., coverages) offered is done through coverageId instead (see Figure 7 and Table 9).

Name	Definition	Data type	Multiplicity
coverageId	Identifier of a coverage of- fered by the service on hand	NCName	one (mandatory)
coverage-	Type indicator for the cover-	QName	one

 Table 9
 — CoverageSummary additional components

Subtype	age on hand		(mandatory)
wgs84- BoundingBox	Minimum bounding rectangle surrounding dataset, using WGS 84 CRS with decimal degrees and longitude before latitude	OWS Common:: WGS84BoundingBox	zero or more (optional)
boundingBox	Minimum bounding rectangle surrounding dataset, in avail- able CRS	OWS Common:: BoundingBox	zero or more (optional)
metadata	Reference to more metadata about this dataset	OWS Common:: Metadata	zero or one (optional)

OWS Common [OGC 06-121r9] Table 21 footnotes contain further normative rules for wgs-NOTE 84BoundingBox and boundingBox. See OWS Common [OGC 06-121r9] Subclause D.9 for proper use of the many optional elements in an OWS Common Contents structure.

### **Requirement 14/req/core/wcsServiceMetadata-contents:**

If present in the response to a successful *GetCapabilities* request, the Contents section shall be populated as specified by OWS Common [OGC 06-121r9]. Dependency: [OGC 06-121r9] Clause 7 (http://www.opengis.net/doc/OWS/2.0/clause/7)

Whether a Contents section is provided in the response is up to the server. If it is provided then all coverage identifiers reported shall be valid:

#### **Requirement 15 /req/core/coverageSummary:**

In the response to a successful *GetCapabilities* request containing a CoverageSummary section, each coverage identifier listed **shall** refer to a coverage offered by the server.

There may be coverages which are not reported via *GetCapabilities*, but nevertheless accessi-NOTE ble through DescribeCoverage and GetCoverage.

# 8.2.3 Sample GetCapabilities response

Example The response to a valid *GetCapabilities* may look like this:

```
<?xml version="1.0" encoding="UTF-8"?>
<wcs:Capabilities xmlns:xsi='http://www.w3.org/2001/XMLSchema-instance'
 xmlns:ows='http://www.opengis.net/ows/1.2'
 xmlns:wcs='http://www.opengis.net/wcs/2.0'
 xmlns:gml='http://www.opengis.net/gml/3.2'
 xmlns='http://www.opengis.net/ows/1.2'
 xmlns:xlink='http://www.w3.org/1999/xlink'
 xsi:schemaLocation='http://schemas.opengis.net/wcs/2.0 ../wcsAll.xsd' version="2.0.0">
  <ServiceIdentification>
    <Title>rasdaman</Title>
    <Abstract>WCS Server developed at Jacobs University</Abstract>
    <ServiceType>OGC WCS</ServiceType>
    <ServiceTypeVersion>2.0.0</ServiceTypeVersion>
    <Profile>
```

http://www.opengis.net/spec/WCS service-model index-subsetting/1.0/conf/index-subsetting

```
</Profile>
  <Profile>
    http://www.opengis.net/spec/WCS service-model processing/1.1/conf/processing
  </Profile>
  <Profile>
    http://www.opengis.net/spec/WCS protocol-binding soap/1.0/conf/soap
  </Profile>
  <Profile>
    http://www.opengis.net/spec/WCS coverage-encoding netcdf/1.0/conf/netcdf
  </Profile>
</ServiceIdentification>
<ServiceProvider>
  <ProviderName>Jacobs University Bremen</ProviderName>
  <ProviderSite xlink:href="http://www.jacobs-university.de/"/>
  <ServiceContact>
    <IndividualName>Andrei Aiordachioaie</IndividualName>
    <PositionName>Developer</PositionName>
    <ContactInfo>
      <Phone>
         <Voice></Voice>
      </Phone>
    </ContactInfo>
  </ServiceContact>
</ServiceProvider>
<OperationsMetadata>
  <Operation name="GetCapabilities">
    <DCP>
      <HTTP>
         <Get xlink:href="http://server:port/GetCapabilitiesURL"/>
      </HTTP>
    </DCP>
  </Operation>
  <Operation name="DescribeCoverage">
    <DCP>
      <HTTP>
         <Get xlink:href="http://server:port/DescribeCoverageURL"/>
      </HTTP>
    </DCP>
  </Operation>
  <Operation name="GetCoverage">
    <DCP>
      <HTTP>
         <Get xlink:href="http://server:port/GetCoverageURL"/>
      </HTTP>
    </DCP>
  </Operation>
</OperationsMetadata>
<wcs:Contents>
  <wcs:CoverageSummary>
    <wcs:CoverageId>C0001</wcs:CoverageId />
    <wcs:CoverageSubtype>GridCoverage</wcs:CoverageSubtype>
  </wcs:CoverageSummary>
  <wcs:CoverageSummary>
    <wcs:CoverageId>C0002</wcs:CoverageId />
    <wcs:CoverageSubtype>MultiPointCoverage</wcs:CoverageSubtype>
  </wcs:CoverageSummary>
  <wcs:CoverageSummary>
    <wcs:CoverageId>C0003</wcs:CoverageId />
```

Copyright © 2010 Open Geospatial Consortium

```
<wcs:CoverageSubtype>MultiCurveCoverage</wcs:CoverageSubtype>
</wcs:CoverageSummary>
<wcs:CoverageId>C0004</wcs:CoverageId />
<wcs:CoverageSubtype>MultiSurfaceCoverage</wcs:CoverageSubtype>
</wcs:CoverageSummary>
<wcs:CoverageSummary>
<wcs:CoverageId>C0005</wcs:CoverageId />
<wcs:CoverageSubtype>MultiSolidCoverage</wcs:CoverageSubtype>
</wcs:CoverageSubtype>MultiSolidCoverage</wcs:CoverageSubtype>
</wcs:CoverageSummary>
</wcs:CoverageSummary>
</wcs:CoverageSummary>
</wcs:CoverageSummary>
</wcs:CoverageSubtype>MultiSolidCoverage</wcs:CoverageSubtype>
</wcs:CoverageSummary>
</wcs:Coverag
```

# 8.2.4 GetCapabilities exceptions

When a WCS server encounters an error while performing a *GetCapabilities* operation, it shall return an exception report message as set forth in Subclause 7.4 of [OGC 06-121r9].

### 8.3 DescribeCoverage operation

A *DescribeCoverage* request submits a list of coverage identifiers and returns, for each identifier, a description of the coverage.

NOTE A *GetCapabilities* request allows retrieval of the identifiers of all coverage objects currently offered by the WCS service. However, a client is not required to retrieve identifiers via a *GetCapabilities* request. Alternative means of retrieving these identifiers, not defined in this standard, are allowed.

#### **Requirement 16/req/core/describeCoverage:**

Every WCS server shall offer the DescribeCoverage operation.

#### 8.3.1 DescribeCoverage request

The *DescribeCoverage* request structure is derived from RequestBase, extended with a non-empty list of coverage identifiers. This structure is shown in Figure 8 and Table 10.

#### **Requirement 17/req/core/describeCoverage-request-structure:**

A DescribeCoverage request shall consist of a structure as defined in Figure 8 and Table 10.

The concrete representation of this structure depends on the protocol binding chosen.

#### **Requirement 18/req/core/describeCoverage-valid-identifier:**

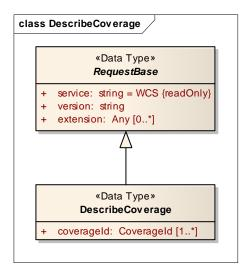
Each coverage identifier in the list submitted in a *DescribeCoverage* request **shall** identify a wcs:OfferedCoverage object available on the server addressed.

#### 8.3.2 DescribeCoverage response

The response to a successful *DescribeCoverage* request contains a list of coverage metadata, one for each coverage identifier passed in the request.

#### **Requirement 19/req/core/describeCoverage-response-structure:**

The response to a successful *DescribeCoverage* request **shall** consist of a CoverageDescriptions as described in Figure 9, Table 11, and Table 12.



#### Figure 8 — DescribeCoverage operation request UML class diagram

Name	Definition	Data type	Multiplicity
service	Service identifier	String, fixed to "WCS"	one (mandatory)
version	WCS service version indicator	String, fixed to a pattern of three dot-separated decimal digits	one (mandatory)
extension	Any ancillary information to be sent from client to server	Any	zero or more (optional)
coverageId	Coverage identifiers	List of NCName	one or more (mandatory)

 Table 10
 — DescribeCoverage components

# Requirement 20/req/core/describeCoverage-response-list-size:

The response to a successful *DescribeCoverage* request with n>0 coverage identifiers **shall** be a list containing *n* items.

NOTE For brevity, the substructures of domainSet, rangeType, and rangeSet have been omitted in Figure 4. OGC document [OGC 09-146r1] contains their complete definitions.

Table 11 lists the components of a CoverageDescriptions list, Table 12 those of a single CoverageDescription.

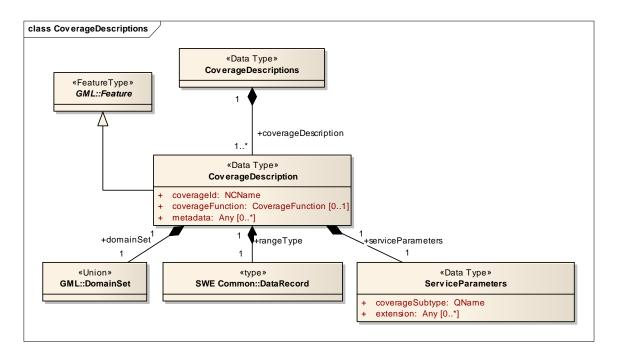


Figure 9 — CoverageDescriptions UML class diagram

Name	Definition	Data type	Multiplicity
coverage-	List of descriptions of coverages	Coverage-	one or more
Description		Description	(mandatory)

 Table 11
 — WCS CoverageDescriptions components

Table 12	- WCS CoverageDescription components
----------	--------------------------------------

Name	Definition	Data type	Multiplicity
coverageId	Identifier of the coverage NCName described		one (mandatory)
coverage- Function	GML 3.2.1 coverage func- tion to describe how range values at coverage locations can be obtained		zero or one (optional)
metadata	Application specific meta- data	Any	zero or more (optional)
domainSet	Domain description of this coverage	GML::DomainSet	one (mandatory)
rangeType	Range structure description of this coverage	SWE Common:: DataRecord	one (mandatory)
service- Parameters	Service-specific parameters of this coverage	ServiceParameters	one (mandatory)

#### **Requirement 21/req/core/describeCoverage-response-contents:**

The response to a successful *DescribeCoverage* request containing n>0 identifiers  $id_1, ..., id_n$  **shall** contain, at position *i* in the response list, a wcs:coverageDescription consisting of a copy of the identified coverage's metadata, that is: the complete wcs:CoverageOffering information minus the coverage rangeSet.

Dependency: http://www.opengis.net/spec/GMLCOV/1.0/conf/gml-coverage

NOTE GML [OGC 07-036] allows the domain set of a coverage to be referenced externally, using xlink:href. This feature may be useful when the coverage domain set becomes unwieldy in size, which can occur particularly with multi-point/curve/surface/ solid-coverages.

#### **Requirement 22** /req/core/describeCoverage-response-srsName:

If a geometric or temporal object in the domainSet of a coverageDescription specifies an srsName attribute, the value of this attribute **shall** be identical to the srsName attribute of the boundedBy element of the containing coverageDescription.

Example The response to a valid *DescribeCoverage* request for coverage with id *C0001* might be:

```
<?xml version="1.0" encoding="UTF-8"?>
<wcs:CoverageDescriptions xmlns:xsi='http://www.w3.org/2001/XMLSchema-instance'
  xmlns='http://www.opengis.net/gml/3.2'
  xmlns:gml='http://www.opengis.net/gml/3.2'
  xmlns:gmlcov='http://www.opengis.net/gmlcov/1.0'
  xmlns:swe='http://www.opengis.net/swe/2.0'
  xsi:schemaLocation='http://schemas.opengis.net/swe/2.0 ../sweCommon/2.0/swe.xsd
    http://www.opengis.net/wcs/2.0 ../wcsAll.xsd'
  xmlns:wcs='http://www.opengis.net/wcs/2.0'>
  <wcs:CoverageDescription gml:id="cd0001">
    <gml:boundedBv>
       <gml:Envelope srsName=http://www.opengis.net/def/crs/EPSG/0/4326</pre>
         axisLabels="Lat Long" uomLabels="deg deg" srsDimension="2">
         <gml:lowerCorner>1 1</gml:lowerCorner>
         <gml:upperCorner>5 3</gml:upperCorner>
      </gml:Envelope>
    </gml:boundedBy>
    <wcs:CoverageId>C0002</wcs:CoverageId />
    <domainSet>
       <Grid gml:id="gr0001 C0001" dimension="2">
         <limits>
           <GridEnvelope><!-- This is a 5-by-3 matrix -->
             <low>1 1</low>
             <high>5 3</high>
           </GridEnvelope>
         </limits>
         <axisLabels>Lat Long</axisLabels>
      </Grid>
    </domainSet>
    <gmlcov:rangeType>
       <swe:field name="singleBand">
        <swe:Quantity definition="http://opengis.net/def/property/OGC/0/Radiance">
             <gml:description>Panchromatic Channel</gml:description>
             <gml:name>single band</gml:name>
             <swe:uom code="W/cm2"/>
             <swe:constraint>
               <swe:AllowedValues>
                 <swe:interval>0 255</swe:interval>
```

```
<swe:significantFigures>3</swe:significantFigures>
</swe:AllowedValues>
</swe:Constraint>
</swe:Quantity>
</swe:field>
</gmlcov:rangeType>
<wcs:ServiceParameters>
</wcs:CoverageSubtype>GridCoverage</wcs:CoverageSubtype>
</wcs:CoverageDescription>
</wcs:CoverageDescriptions>
```

### 8.3.3 DescribeCoverage exceptions

### **Requirement 23/req/core/describeCoverage-exceptions:**

When a WCS server encounters an error while performing a *DescribeCoverage* operation it **shall** return an exception report message chosen as follows:

- if the error occurs while performing some extension functionality:
- an exception as specified by the respective extension;
- otherwise, if an error occurs which is described in column "meaning of exception code" in Table 13:
- the corresponding exception as listed in Table 13;
- otherwise:
  - an exception as specified in Clause 8 of [OGC 06-121r9].

For each listed exceptionCode, the contents of the locator parameter value **shall** be as specified in the right column of Table 13.

Dependency: [OGC 06-121r9] Clause 8 (http://www.opengis.net/doc/OWS/2.0/clause/8)

 Table 13
 — Exception codes for DescribeCoverage operation

exceptionCode value	HTTP code	Meaning of exception code	locator value
NoSuchCoverage	404	One of the identifiers passed does not match with any of the coverages offered by this server	list of violating coverage identifiers

# 8.4 GetCoverage operation

A *GetCoverage* request prompts a WCS service to process a particular coverage selected from the service's offering and return a derived coverage. The WCS Core standard defines the *domain subsetting* operation which delivers all data from a coverage inside a specified request envelope ("bounding box"), relative to the coverage's envelope – more precisely, the intersection of the request envelope with the coverage envelope.

#### **Requirement 24/req/core/getCoverage:**

Every WCS implementation shall support the GetCoverage operation.

Domain subsetting is subdivided into *trimming* and *slicing*. A trim operation identifies a dimension and a lower and upper bound (which both must lie inside the coverage's domain) and delivers a coverage whose domain, in the dimension specified, is reduced to these new, narrower limits. The result coverage's dimension is identical to that of the input coverage.

A domain slice operation receives a dimension and a position (which must lie inside the coverage's domain) and delivers a coverage which is a slice of the offered coverage obtained at the cutting position provided. The dimension of the result coverage is reduced by one as compared to the operand coverage.

Both trimming and slicing can be combined arbitrarily in a request and on as many dimensions as desired. However, per request at most one operation can be applied per dimension.

# 8.4.1 GetCoverage request

### **Requirement 25/req/core/getCoverage-request-structure:**

A *GetCoverage* request **shall** consist of a structure as defined in Figure 10, Table 14, Table 15, Table 16, and Table 17.

Dependency: [OGC 06-121r9] Clause 7 (http://www.opengis.net/doc/OWS/2.0/clause/7)

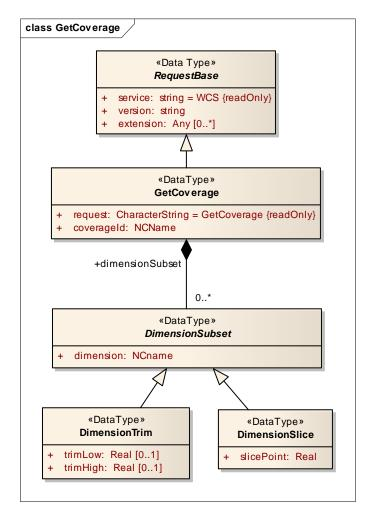


Figure 10 — GetCoverage operation request UML class diagram

Name	Definition	Data type	Multiplicity
service	Service identifier	String,	one

		fixed to "WCS"	(mandatory)
version	WCS service version indicator	String, fixed to a pattern of three dot-separated decimal digits	one (mandatory)
extension	Any ancillary information to be sent from client to server	Any	zero or more (optional)
coverageId	Identifier of coverage evaluated	NCName	One (mandatory)
dimension- Subset	Subsetting specifications, one per subsetting dimension	DimensionSubset	Zero or more (optional)

# **Requirement 26/req/core/getCoverage-request-valid-identifier:**

The id parameter value in a *GetCoverage* request **shall** be equal to the identifier of one of the coverages offered by the server addressed.

Subsetting in the core is defined only on point coverages, that is: coverages of type GML-COV::GridCoverage, GMLCOV::RectifiedGridCoverage, GMLCOV::ReferenceableGridCoverage and GMLCOV::MultiPointCoverage.

NOTE Extensions may specify subsetting on additional coverage types.

#### **Requirement 27/req/core/getCoverage-request-subsetting-type:**

If a *GetCoverage* request contains a dimensionSubset component then the id parameter in the request **shall** refer to a coverage on the server which is of one of the following subtypes of GMLCOV::Coverage: GMLCOV:GridCoverage, GMLCOV:RectifiedGrid-Coverage, GMLCOV:ReferenceableGridCoverage, GMLCOV:MultiPointCoverage.

Dependency: http://www.opengis.net/spec/GMLCOV/1.0/conf/gml-coverage

The DomainSubset structure consists of a set of subsetting specifications for the coverage's dimensions. The corresponding class, DimensionSubset, is described in Table 15.

 Table 15
 — WCS DimensionSubset structure

Name	Definition	Data type	Multiplicity
Dimension	Name of dimension along which to subset	NCName	One (mandatory)

Subsetting in this Core is evaluated against the gml: Envelope element contained in the boundedBy element of a coverage. No CRS parameter is foreseen in the Core *GetCoverage* request; subsetting coordinates are always interpreted as being relative to the CRS in which the gml:Envelope coordinates are expressed; this CRS is listed in the srsName attribute of the gml:Envelope.

NOTE This CRS is always present as per Requirement 2.

Subsetting dimension names refer to the coverage's dimension names as listed in the gml:SRSInformationGroup of the coverage's gml:Envelope.

#### **Requirement 28/req/core/getCoverage-request-valid-dimension:**

Every dimension value in a *GetCoverage* request **shall** be equal to one of the axisLabels dimension names specified in the gml:SRSInformationGroup of the coverage's gml:Envelope, unless the server offers a WCS CRS extension which overrides this requirement.

Dependency: [OGC 07-036] Clause 10 http://www.opengis.net/doc/GML/3.2/clause/10

NOTE GML [OGC 07-036] states in schema file geometryBasic0d1d.xsd: "The attribute axisLabels is an ordered list of labels for all the axes of this CRS. The gml:axisAbbrev value should be used for these axis labels, after spaces and forbidden characters are removed."

In one single GetCoverage request, subsetting can be done at most once for every axis.

#### **Requirement 29/req/core/getCoverage-request-no-duplicate-dimension:**

A *GetCoverage* request **shall** contain at most one subsetting operation for each of the dimensions of the coverage addressed.

Depending on whether the DimensionSubset is a trim or slice operation, its corresponding subclasses are DimensionTrim and DimensionSlice, as shown in Table 16 and Table 17.

Name	Definition	Data type	Multiplicity
trimLow	Lower bound of cutout along dimension	Real	Zero or one (optional)
trimHigh	Upper bound of cutout along dimension	Real	Zero or one (optional)

Table 16— WCS DimensionTrim structure

#### **Requirement 30/req/core/getCoverage-request-trim-within-extent:**

Let the extent of the coverage's gml: Envelope along the dimension specified in the trim request range from L to H. Then, for the trim bounds trimLow and trimHigh the following **shall** hold:  $L \leq trimLow \leq trimHigh \leq H$ .

 Table 17
 — WCS DimensionSlice structure

Name	Definition	Data type	Multiplicity
slicePoint	Slicing point along dimension	Real	One (mandatory)

# **Requirement 31/req/core/getCoverage-request-slice-within-extent:**

For an extent L to H of the input coverage along the given dimension, the slicing position, slicePoint, shall be  $L \leq slicePoint \leq H$ .

NOTE Extensions to this core may add further functionality, including further parameters required to invoke such functionality.

# 8.4.2 GetCoverage response

### 8.4.2.1. General coverage response structure

The response to a successful GetCoverage request is a coverage as per [OGC 09-146r1].

#### **Requirement 32/req/core/getCoverage-response-structure:**

The contents of the response to a successful *GetCoverage* request **shall** be a concrete subtype of AbstractCoverage.

Dependency: http://www.opengis.net/spec/GMLCOV/1.0/conf/gml-coverage

Further, the response is expected to be a data structure whose type is the same subtype of gmlcov:AbstractCoverage as the requested coverage has, unless the server offers a WCS extension which overrides this requirement.

NOTE As the latter cannot be tested it is not phrased as a formal requirement.

#### **Requirement 33/req/core/getCoverage-response-encoding:**

The contents of the response to a successful *GetCoverage* request **shall** be encoded as specified in one of the coverage format extensions supported, with the coverage information contents being consistent with the requirements stated in this WCS Core.

NOTE This WCS Core and [OGC 09-146r1] refer to the DataBlock choice in the gmlcov: rangeSet component in the response to a successful *GetCoverage* request. This GML encoding is solely used for the purpose of defining the response semantics. It does not exclude that a server delivers a result coverage in some other format (defined by a WCS format extension, see Clause 9), and it does not even mandate that a server supports this concrete GML encoding. However, it is required that result coverages, regardless of what the encoding chosen is, have a contents which is consistent with the above specification.

# 8.4.2.2. Complete coverage retrieval

In this Subclause, retrieval of a complete coverage is described. This is the case whenever neither trimming nor slicing is specified in the corresponding *GetCoverage* request.

# **Requirement 34/req/core/getCoverage-response-contents:**

The response to a successful *GetCoverage* request with coverage identifier *id* **shall** consist of the coverage component of the OfferedCoverage identified by *id*, unless the server supports a WCS extension which overrides this requirement.

NOTE This states that a complete coverage retrieval returns the coverage identified. One deviation from this is specified by the WCS extension handling range subsetting; it changes this Requirement in a way that, for each coverage cell, also part of its range values can be retrieved.

Example Assume an unrectified, unreferenced grid coverage with two dimensions *Lat* and *Long*, extent [1:3,1:5], and a single integer-valued field, *singleBand*. The response to a *GetCoverage* request selecting this whole coverage could be like this:

<?xml version="1.0" encoding="UTF-8"?>

<gmlcov:GridCoverage xmlns:xsi='http://www.w3.org/2001/XMLSchema-instance'
xmlns:gml='http://www.opengis.net/gml/3.2'
xmlns='http://www.opengis.net/gmlcov/1.0'
xmlns:gmlcov='http://www.opengis.net/gmlcov/1.0'
xsi:schemaLocation='http://www.opengis.net/swe/2.0 ../sweCommon/2.0/swe.xsd
http://schemas.opengis.net/gmlcov/1.0 ../gmlcov/1.0/gmlcovAll.xsd'</pre>

```
gml:id="C0001">
  <gml:boundedBv>
    <gml:Envelope srsName="http://www.opengis.net/def/crs/EPSG/0/4326"</pre>
      axisLabels="Lat Long" uomLabels="deg deg" srsDimension="2">
      <gml:lowerCorner>1 1</gml:lowerCorner>
      <gml:upperCorner >5 3</gml:upperCorner>
    </gml:GridEnvelope>
  </gml:boundedBy>
  <domainSet>
    <Grid gml:id="gr0001 C0001" dimension="2">
      <limits>
         <GridEnvelope>
           <low>1 1</low>
           <high>5 3</high>
         </GridEnvelope>
      </limits>
      <axisLabels>Lat Long</axisLabels>
    </Grid>
  </domainSet>
  <gmlcov:rangeType>
    <swe:field name="singleBand">
      <swe:Quantity definition="http://opengis.net/def/property/OGC/0/Radiance">
          <gml:description>Panchromatic Channel</gml:description>
          <gml:name>single band</gml:name>
          <swe:uom code="W/cm2"/>
          <swe:constraint>
             <swe:AllowedValues>
               <swe:interval>0 255</swe:interval>
               <swe:significantFigures>3</swe:significantFigures>
            </swe:AllowedValues>
          </swe:constraint>
        </swe:Quantity>
    </swe:field>
  </gmlcov:rangeType>
  <gml:rangeSet>
    <DataBlock>
      <rangeParameters/>
      <tupleList>
         1 2 3 4 5
        6 7 8 9 10
         11 12 13 14 15
      </tupleList>
    </DataBlock>
  </gml:rangeSet>
</gmlcov:GridCoverage>
```

#### 8.4.2.3. Single Dimension Trimming

In this Subclause, the *GetCoverage* response is defined for the case that one trimming is included in the request and no slicing.

For trimming a coverage in a particular dimension, the corresponding dimension name is indicated as well as the lower and upper bound of the resulting coverage. Both lower and upper bound are optional. A lower bound omitted shall be substituted in the server by the coverage's lower bound in the dimension on hand, an upper bound omitted shall be substituted in the server by the coverage's upper bound. The result coverage shall contain only

### OGC 09-110r3

those range values of the original coverage which lie within the effective lower and upper bound, obtained as described.

#### Let

*id* be the coverage identifier specified in the *GetCoverage* request; *dname* be the dimension name specified in the trim request parameter; *tLow* and *tHigh* be the trimLow and trimHigh parameter, resp., in the request, if provided

#### where

the coverage addressed is of type gmlcov:GridCoverage, gmlcov:Rectified-GridCoverage, gmlcov:ReferenceableGridCoverage, or gmlcov:Multi-PointCoverage.

### Let further

*c* be the OfferedCoverage of the server addressed;

low = tLow if specified in the request, otherwise low is set to the coverage's lower bound in dimension *dname*;

*high* = *tHigh* if specified in the request, otherwise *high* is set to the coverage's upper bound in dimension *dname*;

B be an envelope equal to the domain of c, except that in dimension dname the extent is given by the closed interval [low, high];

Then, the following requirement holds:

#### **Requirement 35/req/core/getCoverage-response-trimming:**

The response to a successful *GetCoverage* request on coverage identifier *id* of admissible type containing no slicing and exactly one trimming operation with dimension name *dname*, lower bound parameter evaluating to low, and upper bound parameter evaluating to *high* **shall** be a coverage identical to *c*, but with extent *B* and containing all points of *c* with location inside *B*, and no other points.

# 8.4.2.4. Single Dimension Slicing

In this Subclause, the *GetCoverage* response is defined for the case that slicing in one dimension is included in the request and no trimming.

Let

*id* be the coverage identifier specified in the *GetCoverage* request; *dname* be the dimension name specified in the slice request parameter; *s* be the slicePoint request parameter

where

the coverage addressed is of type gmlcov:GridCoverage, gmlcov:Rectified-GridCoverage, gmlcov:ReferenceableGridCoverage, or gmlcov:Multi-PointCoverage.

Let further

*c* be the OfferedCoverage of the server addressed;

B be an envelope equal to the domain of c, except that in dimension *dname* the extent is given by the closed interval [s, s].

Then, the following requirement holds:

#### **Requirement 36/req/core/getCoverage-response-slicing:**

The response to a successful *GetCoverage* request on coverage identifier *id* of admissible type containing no trimming and exactly one slicing operation with dimension name *dname*, and slice point *s* **shall** be a coverage identical to *c*, but containing exactly those cells from *c* which lie within *B*, with dimension *dname* removed from both the coverage's domain set and all of the coverage's cell coordinate positions, with the number of dimensions of the result coverage set to the number of dimensions *c* minus 1.

NOTE In this WCS Core, no further details are required on the CRS of the result coverage; that is left to a CRS extension. The only (implicit) requirement is that the result be a complete, consistent coverage in the sense of GML and [OGC 09-146r1], which induces a CRS definition consistent with the domain of the result coverage.

## 8.4.2.5. Multiple and Mixed Subsetting

A *GetCoverage* request may contain several subsetting operations; trimming and slicing operations may be combined in a single request in any sequence.

#### **Requirement 37/req/core/getCoverage-response-multiple-subsetting:**

The response to a *GetCoverage* request containing multiple dimensionSubset elements **shall** be identical to applying the evaluation steps in Subclauses 8.4.2.3 and 8.4.2.4 to the coverage addressed in any sequence.

#### 8.4.3 GetCoverage exceptions

#### **Requirement 38/req/core/getCoverage-exception-noSuchCoverage:**

When a WCS server encounters an error while performing a *GetCoverage* operation it **shall** return an exception report message chosen as follows:

- if the error occurs while performing some extension functionality:
- an exception as specified by the respective extension;
- otherwise, if an error occurs which is described in column "meaning of exception code" in Table 18:
- the corresponding exception as listed in Table 18;
- otherwise:
  - an exception as specified in Clause 8 of [OGC 06-121r9].

For each listed exceptionCode, the contents of the locator parameter value **shall** be as specified in the right column of Table 18.

Dependency: [OGC 06-121r9] Clause 8 (http://www.opengis.net/doc/OWS/2.0/clause/8)

exceptionCode value	HTTP code	Meaning of exception code	locator value
NoSuchCoverage	404	The identifier passed does not match with any of the coverages offered by this server	list of violating coverage iden- tifiers
InvalidAxisLabel	404	The dimension subsetting operation specified an axis label that does not exist in the Envelope or has been used more than once in the <i>GetCoverage</i> request	List of violat- ing dimension names
InvalidSubsetting	404	Operation request contains an invalid sub- setting value; either a trim or slice para- meter value is outside the extent of the cov- erage or, in a trim operation, a lower bound is above the upper bound	Name of pa- rameter with invalid value

Table 18	— Exception codes for GetCoverage operation
----------	---

## 8.5 Information Coherence

Coverages are uniquely identified within a service through their coverageId identifier – in other words, the information which a service delivers with respect to a given coverage identifier through any of the request types specified in this document shall depend only on the value of this identifier. The identifier's property of being the link between the request types has been established in requirements Requirement 18 and Requirement 26.

Additionally, addressing a coverage by its identifier through different WCS Core request types shall deliver the same information with respect to the common parts.

## **Requirement 39/req/core/information-coherence:**

For every coverage identifier returned in a *GetCapabilities* response, *DescribeCoverage* and *GetCoverage* requests on such an identifier **shall** always deliver information about the same OfferedCoverage object.

NOTE The above holds as long as the service offering is unchanged. The service offering can be updated at any time, though, through successful WCS-T requests, updates by the service operator, for example.

Identifiers of coverages offered by a WCS server **shall** be immutable over the lifetime of the coverage identified, and not be reused for any other coverage offered by this service in future.

NOTE As this requirement cannot be stated formally for conformance testing based on the WCS request types only, it is not expressed as a requirement.

## 9 Extensions

The specification contained in this WCS Core is not sufficient for a WCS implementation. In this Clause, the additional specifications are listed which, together with the core, constitute a specification of a minimal WCS-conformant implementation. These specifications are contained in WCS extension standards.

A client can verify implementation of such an extension in a server by evaluating the URIs delivered in the Profile elements of a *GetCapabilities* response (see Clause 8.2.2).

In the sequel, extensions are listed which WCS implementations are required to support.

#### 9.1 Index-based subsetting

On grid coverages, access by array index coordinates is required.

#### **Requirement 40/req/core/index-subsetting:**

If a WCS implementation offers coverages of type GMLCOV::GridCoverage, GML-COV::RectifiedGridCoverage, or GMLCOV::ReferenceableGridCoverage then it **shall** support the extension for indexed subsetting, which has URI identifier http://www.opengis.net/spec/WCS\_service-model\_index-subsetting/1.0.

NOTE This way, clients can subset coverages in two independent ways, either by indicating coordinates in the CRS named in the srsName attribute of the coverage's gml:Envelope or by using grid coordinates (sometimes referred to as "ImageCRS" coordinates) as specified in the coverage's gml:Grid.

## 9.2 Protocol binding

For communication between client and server, at least one protocol extension is required to be implemented by both.

#### **Requirement 41/req/core/protocol-extension:**

For the transmission of all operation requests and responses, WCS implementations **shall** support at least one WCS protocol extension, that is: an extension whose URI starts with <a href="http://www.opengis.net/spec/WCS\_protocol-binding\_">http://www.opengis.net/spec/WCS\_protocol-binding\_</a>

Example The GET/KVP protocol encoding version 1.0 for WCS Core 2.0 is defined by URI http://www.opengis.net/spec/WCS\_protocol-binding\_get-kvp/1.0

NOTE As there is no canonical practice among and within communities dealing with coverages to use one particular protocol none of the protocols specified in WCS extensions is mandatory. In practice, this may lead to a lack of interoperability between client and server implementations. In future user communities might agree eventually to make on particular protocol binding mandatory.

#### 9.3 Coverage encoding formats

For the transfer of coverage-valued results from server to client, at least one coverage format encoding extension is required to be implemented by both.

#### **Requirement 42/req/core/format-extension:**

For transmission of *GetCoverage* responses, WCS implementations **shall** support the coverage-encoding conformance class of the Coverage Format Extension, that is: the conformance class with URI <u>http://www.opengis.net/spec/WCS\_coverage-encoding/1.0/conf/coverage-encoding</u>.

NOTE The conformance class mentioned specifies alternatives to return a coverage either as pure GML, in some well-known data format (such as GeoTIFF), or as a GML envelope plus a separate file encoded in some well-known coverage data format.

## **Bibliography**

- [1] OGC 07-067r5, Web Coverage Service Implementation Standard, version 1.1.2
- [2] OGC 07-068r4, Web Coverage Service (WCS) Transaction operation extension, version 1.1.4
- [3] OGC 08-059r3, Web Coverage Service (WCS) Processing extension, version 1.0.0
- [4] OGC 04-094, Web Feature Service (WFS) Implementation Specification, version 1.1.0
- [5] OGC 06-042, Web Map Service (WMS) Implementation Specification, version 1.3.0
- [6] OGC 09-153, WCS 2.0 Overview: Core and Extensions, version 1.0.0
- [7] OGC 07-036, Geography Markup Language (GML) Encoding Standard, version 3.2.1
- [8] OGC 07-011, Abstract Specification Topic 6: The Coverage Type and its Subtypes, version 7.0 (identical to ISO 19123:2005)

## Annex A (normative)

## Abstract test suite

A WCS implementation must satisfy the following system characteristics to be conformant with this specification.

# A.1 Conformance Test Class: core

The OGC URI identifier of this conformance class is: <u>http://www.opengis.net/spec/WCS/2.0/conf/core</u>.

Tests identifiers below are relative to http://www.opengis.net/spec/WCS/2.0/.

A.1.1	Coverage structure contains Envelope	
Test id:	/conf/core/structure-with-boundedBy	
Test Purpose:	<b>Requirement /req/core/structure-boundedBy</b> : The coverage element of every gmlcov:OfferedCoverage <b>shall</b> contain a valid gml:boundedBy element.	
Test method:	For all coverages offered by the server under test, retrieve coverage infor- mation via both <i>DescribeCoverage</i> and <i>GetCoverage</i> operations. Verify that both responses contain a gml:Envelope, and that both responses contain the same information. Test passes if all individual tests pass.	
A.1.2	Coverage structure contains srsName	
Test id:	/conf/core/structure-with-srsName	
Test Purpose:	<b>Requirement /req/core/structure-with-srsName</b> : The srsName attribute in the gml:Envelope element of a gmlcov:OfferedCoverage <b>shall</b> not be empty.	
Test method:	For all coverages offered by the server under test, retrieve gml:domain- Set information through either <i>DescribeCoverage</i> or <i>GetCoverage</i> re- quests. Verify that the srsName attribute refers to a valid CRS definition, and is the same in both responses. Test passes if all individual tests pass.	
A.1.3	Coverage structure contains axisLabels	
Test id:	/conf/core/structure-with-axisLabels	
Test Purpose:	<b>Requirement /req/core/structure-with-axisLabels:</b> The axisLabels attribute in the gml:Envelope element of a gmlcov:OfferedCoverage <b>shall</b> not be empty.	

**Dependency:** http://www.opengis.net/spec/GMLCOV/1.0/conf/gml-coverage

**Test method:** For all coverages offered by the server under test, retrieve gml:domain-Set information through both *DescribeCoverage* and *GetCoverage* requests. Verify that the srsName attribute refers to a valid CRS definition, and is the same in both responses. Test passes if all individual tests pass.

## A.1.4 Coverage element name dictionary

## Test id: /conf/core/coverageSubtype-content

- Test Purpose: Requirement /req/core/coverageSubtype-content: The coverageSubtype in the ServiceParameters of an OfferedCoverage shall indicate the coverage's type.
- **Test method:** Send a *GetCapabilities* request to the server under test.

For each coverage identifier delivered:

- If GML is supported by the server as a coverage encoding format:
  - Send a *GetCoverage* request (with or without subsetting) indicating output format GML.
  - Verify that the root element of the coverage returned is equal to the coverage's coverageSubtype value as delivered through *GetCapabilities*.
- Otherwise, if a coverage encoding format is supported by the server which allows to extract the coverage type:
  - Send a *GetCoverage* request (with or without subsetting) indicating said output format.
  - Verify that the coverage type returned is equal to the coverage's coverageSubtype value as delivered through *Get*-*Capabilities*.
- Otherwise:
  - Do nothing (property cannot be tested).

Overall test passes if all individual tests pass.

## A.1.5 Coverage element name lookup

## Test id: /conf/core/coverageSubtype-reference

**Test Purpose:** Requirement /req/core/coverageSubtype-reference: The content model definition of the coverage type referenced in the coverageSubtype in the ServiceParameters of an Offered-Coverage shall either be normatively referenced by this WCS Core or by a WCS extension requirements class supported by the server.

**Test method:** Send a *GetCapabilities* request to the server under test.

For each coverageSubtype reported check that one of the following holds:

- Its value is equal to one of the (non-abstract) coverage types defined in the GML Application Schema for Coverages [OGC 09-146r1].
- Its value is equal to a coverage type defined in a WCS extension, the associated conformance class for which has been included in the ows:Profiles of the server's *GetCapabilities* response.

Overall test passes if all individual tests pass.

A.1.6	ServiceMetadata structure
Test id:	/conf/core/serviceMetadata-structure
Test Purpose:	<b>Requirement /req/core/serviceMetadata-structure:</b> The ServiceMetadata structure shall adhere to Figure 3 and Table 5.
Test method:	Send a valid <i>GetCapabilities</i> request to the service under test. Verify that the result contains an XML subtree of type ServiceMetadata.
A.1.7	<i>GetCapabilities</i> : Profile lists valid external conformance classes
Test id:	/conf/core/conformance-class-in-profile
Test Purpose:	<b>Requirement /req/core/conformance-class-in-profile:</b> Each element in the Profile list of the ServiceMetadata <b>shall</b> be the identifier of an OGC Interface Standard conformance class.
Test method:	Send a valid <i>GetCapabilities</i> request to the service under test; for each ows:Profile element listed in the response, check that the corresponding conformance class exists and, if so, perform its conformance tests in completeness. Test passes if all conformance classes listed exist and each check succeeds completely.

- A.1.8 *GetCapabilities* response contents: OperationsMetadata
- Test id: /conf/core/operationsMetadata

Test Purpose: Requirement /req/core/operationsMetadata: The OperationsMetadata component shall contain three Operation instances with case-sensitive name values "GetCapabilities", "Describe-Coverage", and "GetCoverage", respectively.

- **Test method:** Send a *GetCapabilities* request to the service under test; for each operation listed in the OperationsMetadata part of the response (if this part is present), send a valid request. Check that these requests do not result in exceptions. Test passes if all checks are successful.
- A.1.9 Request base
- Test id: /conf/core/requestbase
- **Test Purpose:** Requirement /req/core/requestbase: All WCS request types shall be a subtype of RequestBase.
- **Test method:** For each request type, send valid requests to server under test. Verify that all parameters defined in RequestBase are mandatory.

Overall test passes if all individual tests pass.

- A.1.10 Service name
- Test id: /conf/core/service-name
- **Test Purpose: Requirement** NOTE This applies not only to the request types in the Core, but to any request type supported by the service on hand.

#### /req/core/service-name:

For all WCS request types, the request service parameter **shall** have a fixed value of "WCS".

- **Test method:** For each request type, send valid requests to server under test. Modulate request parameter:
  - Parameter value equal to what is required. Verify that request succeeds.
  - Parameter value not equal to what is required. Verify that request fails.

Overall test passes if all individual tests deliver the result expected.

## A.1.11 Version value

#### Test id: /conf/core/version-number

**Test Purpose: Requirement** /req/core/version-number: For all WCS request types, the request version parameter shall have a fixed value of "2.0".

- **Test method:** For each request type, send valid requests to server under test. Modulate version parameter:
  - Parameter value equal to what is required. Verify that request succeeds.
  - Parameter value not equal to what is required. Verify that request fails.

Overall test passes if all individual tests deliver the result expected.

#### A.1.12 Correct *GetCapabilities* request structure

Test id: /conf/core/getCapabilities

**Test Purpose:** Requirement /req/core/getCapabilities: A *GetCapabilities* request shall consist of a GetCapabilities structure as defined in Figure 5 and Table 7.

- **Test method:** Send *GetCapabilities* requests with valid and invalid request structure. Pass test if appropriate valid results or exceptions, resp., are delivered.
- A.1.13 Correct *GetCapabilities* response structure
- Test id: /conf/core/wcsServiceMetadata-structure

**Test Purpose:** Requirement /req/core/wcsServiceMetadata-structure: The response to a successful *GetCapabilities* request shall consist of a Capabilities structure as defined in Figure 6, Table 8, Figure 7, and Table 9.

- **Test method:** Send a valid *GetCapabilities* request to the server under test, check the result consists of an XML document of type Capabilities and the appropriate components, as defined in the places referenced.
- A.1.14 *GetCapabilities* response contents: service metadata
- Test id: /conf/core/wcsServiceMetadata-contents

## OGC 09-110r3

Test Purpose:Requirement /req/core/wcsServiceMetadata-contents:<br/>If present in the response to a successful GetCapabilities request, the<br/>Contents section shall be populated as specified by OWS Common<br/>[OGC 06-121r9].<br/>Dependency: [OGC 06-121r9] Clause 7<br/>(http://www.opengis.net/doc/OWS/2.0/clause/7)

- **Test method:** Test the referenced conformance class of OWS Common [OGC 06-121r9]. Test passes if the conformance test passes in completeness.
- A.1.15 *GetCapabilities* response contents: CoverageSummary
- Test id: /conf/core/operationsMetadata
- **Test Purpose:** Requirement /req/core/coverageSummary: In the response to a successful *GetCapabilities* request containing a CoverageSummary section, each coverage identifier listed shall refer to a coverage offered by the server.
- **Test method:** Send a *GetCapabilities* request to the service under test. If a wcs:CoverageSummary section is contained in the response then send, for each coverage identifier listed, a valid *DescribeCoverage* request. Check that none of these requests results in an exception. Test passes if all checks are successful.
- A.1.16 DescribeCoverage supported
- Test id: /conf/core/describeCoverage
- Test Purpose:Requirement /req/core/describeCoverage:<br/>Every WCS server shall offer the DescribeCoverage operation.
- **Test method:** Send a valid *DescribeCoverage* request and check that the result is not an exception.
- A.1.17 Correct *DescribeCoverage* request structure
- Test id: describeCoverage-request-structure
- **Test Purpose:** Requirement /req/core/describeCoverage-request-structure: A *DescribeCoverage* request shall consist of a structure as defined in Figure 8 and Table 10.
- **Test method:** Send *DescribeCoverage* requests with valid and invalid request structure. Pass test if appropriate valid results or exceptions, resp., are delivered.

- A.1.18 Valid coverage identifiers in *DescribeCoverage* request
- Test id: /conf/core/describeCoverage-valid-identifier
- **Test Purpose:** Requirement /req/core/describeCoverage-valid-identifier: Each coverage identifier in the list submitted in a *DescribeCoverage* request shall identify a wcs:OfferedCoverage object available on the server addressed.
- **Test method:** Send *DescribeCoverage* requests with more than one id to server under test where
  - All coverages exist
  - At least one exists, and at least one does not exist
  - None of the coverages exist.

Pass test if appropriate valid results or exceptions, resp., are delivered.

A.1.19 Correct *DescribeCoverage* response structure

- Test id: /conf/core/describeCoverage-response-structure
- **Test Purpose:** Requirement /req/core/describeCoverage-response-structure: The response to a successful *DescribeCoverage* request shall consist of a CoverageDescriptions as described in Figure 9, Table 11, and Table 12.
- **Test method:** For all coverages offered by the server under test, send a *DescribeCoverage* request to server under test, check the result consists of an XML document of type CoverageDescriptions as described in the references stated by the requirement. Test passes if all individual tests pass.
- A.1.20 *DescribeCoverage* returns information on all coverages requested
- Test id: /conf/core/describeCoverage-response-list-size
- **Test Purpose:** Requirement /req/core/describeCoverage-response-list-size: The response to a successful *DescribeCoverage* request with *n*>0 coverage identifiers shall be a list containing *n* items.
- **Test method:** Obtain the list of coverage identifiers by sending a valid *GetCapabilities* request to the server under test. Send *DescribeCoverage* requests with a (non-empty) subset of the list and with the complete identifier list. Check that the response list matches the request list in size.

A.1.21 Correct *DescribeCoverage* response contents

Test id: /conf/core/describeCoverage-response-contents

Test Purpose: Requirement /req/core/describeCoverage-response-contents: The response to a successful DescribeCoverage request containing n>0 identifiers id<sub>1</sub>, ..., id<sub>n</sub> shall contain, at position i in the response list, a wcs:coverageDescription consisting of a copy of the identified coverage's metadata, that is: the complete wcs:CoverageOffering information minus the coverage rangeSet. Dependency: http://www.opengis.net/spec/GMLCOV/1.0/conf/gmlcoverage

- **Test method:** Obtain the list of coverage identifiers by sending a valid *GetCapabilities* request to the server under test. Send *DescribeCoverage* requests with a (non-empty) subset of the list and with the complete identifier list. Check responses whether they fulfill the requirement for each coverage description returned.
- A.1.22 DescribeCoverage srsName value
- Test id: /conf/core/describeCoverage-response-srsName
- Test Purpose: Requirement /req/core/describeCoverage-response-srsName: If a geometric or temporal object in the domainSet of a coverage-Description specifies an srsName attribute, the value of this attribute shall be identical to the srsName attribute of the boundedBy element of the containing coverageDescription.
- **Test method:** Send *DescribeCoverage* requests containing an identifier of a coverage on the server under test which contains an srsName attribute value in its coverageDescription. Check that, in the response, both srsName values addressed in the requirement are equal. Pass test if check succeeds.
- A.1.23 DescribeCoverage exceptions
- Test id: /conf/core/describeCoverage-exceptions

Test Purpose:Requirement /req/core/describeCoverage-exceptions:When a WCS server encounters an error while performing a Describe-<br/>Coverage operation it shall return an exception report message chosen as

- follows:
  - if the error occurs while performing some extension functionality: an exception as specified by the respective extension;

- otherwise, if an error occurs which is described in column "meaning of exception

- code" in Table 13:
- the corresponding exception as listed in Table 13;
- otherwise:

an exception as specified in Clause 8 of [OGC 06-121r9]. For each listed exceptionCode, the contents of the locator parameter value **shall** be as specified in the right column of Table 13. **Dependency:** [OGC 06-121r9] Clause 8 (http://www.opengis.net/doc/OWS/2.0/clause/8)

- **Test method:** For each exception referenced in the requirement: Send an erroneous *DescribeCoverage* request to the server under test provoking this exception, as per its definition. Check for proper exception reporting. Pass test if all checks succeed.
- A.1.24 GetCoverage supported
- Test id: /conf/core/getCoverage
- **Test Purpose:** Requirement /req/core/getCoverage: Every WCS implementation shall support the *GetCoverage* operation.
- **Test method:** Send a valid *GetCoverage* request to the server under test and check that the response is not an exception.
- A.1.25 *GetCoverage* request structure
- Test id: /conf/core/getCoverage-request-structure
- Test Purpose:Requirement /req/core/getCoverage-request-structure:<br/>A GetCoverage request shall consist of a structure as defined in Figure 10,<br/>Table 14, Table 15, Table 16, and Table 17.<br/>Dependency: [OGC 06-121r9] Clause 7<br/>(http://www.opengis.net/doc/OWS/2.0/clause/7)
- **Test method:** Send a valid *GetCoverage* request to server under test which conforms to the references in the requirement. Check that the response is not an exception.
- A.1.26 *GetCoverage* request addresses existing coverage
- Test id: /conf/core/getCoverage-request-valid-identifier
- **Test Purpose:** Requirement /req/core/getCoverage-request-valid-identifier: The id parameter value in a *GetCoverage* request shall be equal to the identifier of one of the coverages offered by the server addressed.
- **Test method:** Send valid *GetCoverage* requests to server under test addressing existing and non-existing coverages, resp. Check if appropriate results or exceptions, resp., are delivered.

- A.1.27 *GetCoverage* subsetting: allowed coverage types
- Test id: /conf/core/getCoverage-request-subsetting-type
- Test Purpose: Requirement /req/core/getCoverage-request-subsetting-type: If a *GetCoverage* request contains a dimensionSubset component then the id parameter in the request **shall** refer to a coverage on the server which is of one of the following subtypes of GMLCOV::Coverage: GMLCOV:GridCoverage, GMLCOV:RectifiedGridCoverage, GMLCOV:ReferenceableGridCoverage, GMLCOV:MultiPoint-Coverage.
- **Test method:** Send valid *GetCoverage* subsetting requests on all coverages on the server on hand. Check that for the disallowed subtypes an exception is returned and for the allowed subtypes a non-exception response.
- A.1.28 *GetCoverage* request parameter dimension
- Test id: /conf/core/getCoverage-request-valid-dimension
- **Test Purpose:** Requirement /req/core/getCoverage-request-valid-dimension: Every dimension value in a *GetCoverage* request shall be equal to one of the axisLabels dimension names specified in the gml:SRSInformationGroup of the coverage's gml:Envelope, unless the server offers a WCS CRS extension which overrides this requirement.
- **Test method:** If a CRS extension is implemented by the server under test which overrides this requirement:

Do nothing.

Otherwise:

Send otherwise valid *GetCoverage* requests with all dimension values appearing in the axisLabel of the coverage addressed, with some of the dimension values appearing there, and with none of the dimension names provided appearing there. Verify that coverage response is returned if an only if dimension occurring in the axisLabel attribute are used, and an exception is reported otherwise.

- A.1.29 No duplicate dimension subsetting in *GetCoverage*
- Test id: /conf/core/getCoverage-request-no-duplicate-dimension
- **Test Purpose:** Requirement /req/core/getCoverage-request-no-duplicate-dimension: A *GetCoverage* request shall contain at most one subsetting operation for each of the dimensions of the coverage addressed.

- **Test method:** Send otherwise valid *GetCoverage* requests to server under test which contain duplicate, and send requests which contain no duplicate dimension names. Do so for requests with single, multiple, and mixed subsetting. Verify that, whenever at least one duplicate dimension occurs, an exception is returned and a normal response otherwise.
- A.1.30 *GetCoverage* trimming within coverage limits
- Test id: /conf/core/getCoverage-request-trim-within-extent
- **Test Purpose:** Requirement /req/core/getCoverage-request-trim-within-extent: Let the extent of the coverage's gml:Envelope along the dimension specified in the trim request range from L to H. Then, for the trim bounds trimLow and trimHigh the following shall hold: L ≤ trimLow ≤ trimHigh ≤ H.
- **Test method:** Send otherwise valid *GetCoverage* requests with matching and with violating trimming positions to server under test. Check if appropriate results are returned if and only if the requirement is fulfilled, and an exception otherwise. Pass test if all checks succeed.
- A.1.31 *GetCoverage* slicing within coverage limits
- Test id: /conf/core/getCoverage-request-slice-within-extent
- **Test Purpose:** Requirement /req/core/getCoverage-request-slice-within-extent: For an extent L to H of the input coverage along the given dimension, the slicing position, slicePoint, shall be L ≤ slicePoint ≤ H.
- **Test method:** Send otherwise valid *GetCoverage* requests with matching and with violating slicing positions to server under test. Check if appropriate results are returned if and only if the requirement is fulfilled, and an exception otherwise. Pass test if all checks succeed.
- A.1.32 *GetCoverage* response structure
- Test id: /conf/core/getCoverage-response-structure
- **Test Purpose:** Requirement /req/core/getCoverage-response-structure: The contents of the response to a successful *GetCoverage* request shall be a concrete subtype of AbstractCoverage.
- **Test method:** For each coverage offered by the server on hand, send a valid *GetCoverage* request to server under test. Check that the result validates against gmlcov:AbstractCoverage. Test passes if all individual tests pass.

A.1.33 Correct coverage representation in *GetCoverage* result

## Test id: /conf/core/getCoverage-response-encoding

**Test Purpose:** Requirement /req/core/getCoverage-response-encoding: The contents of the response to a successful *GetCoverage* request shall be encoded as specified in one of the coverage format extensions supported, with the coverage information contents being consistent with the requirements stated in this WCS Core.

**Test method:** For each coverage encoding format (i.e., format encoding extension) supported by the server under test: Send a valid *GetCoverage* request to retrieve a coverage in this format. Check that the result is a valid instance of the format indicated. Do so for both complete and subsetted coverages. Pass test if all checks succeed.

## A.1.34 Correct coverage contents in *GetCoverage* result

- Test id: /conf/core/getCoverage-response-contents
- **Test Purpose:** Requirement /req/core/getCoverage-response-contents: The response to a successful *GetCoverage* request with coverage identifier *id* shall consist of the coverage component of the OfferedCoverage identified by *id*, unless the server supports a WCS extension which overrides this requirement.
- **Test method:** For all coverage types supported for all coverage types supported and for all coverage encoding formats (i.e., format encoding extension) supported by the server under test:
  - Perform two *GetCoverage* requests on the same coverage where the request envelopes contain a non-empty overlap. If the coverage type supports subsetting then include trim and slice operations in the coverage requests, otherwise retrieve the complete coverage twice.
  - For all locations present in both coverage responses (i.e., for all locations in the overlap region) check that corresponding locations in both response coverages have identical values.

Test passes if all comparison reveal equality.

## A.1.35 *GetCoverage* trimming operation

#### Test id: /conf/core/getCoverage-response-trimming

# **Test Purpose: Requirement /req/core/getCoverage-response-trimming:** The response to a successful *GetCoverage* request on coverage identifier *id* of admissible type containing no slicing and exactly one trimming operation with dimension name *dname*, lower bound parameter evaluating to

*low*, and upper bound parameter evaluating to high shall be a coverage identical to c, but with extent B and containing all points of c with location inside B, and no other points.

**Test method:** Send valid *GetCoverage* requests to the server under test with a single trimming as the only subsetting operation. Check correctness of the coverage response returned. Do so up to the maximum number of dimensions supported by the server and for subsetting dimensions at any position in the list of dimensions. Pass test if all checks succeed.

## A.1.36 *GetCoverage* slicing operation

#### Test id: /conf/core/getCoverage-response-slicing

#### Test Purpose: Requirement /req/core/getCoverage-response-slicing:

The response to a successful *GetCoverage* request on coverage identifier *id* of admissible type containing no trimming and exactly one slicing operation with dimension name *dname*, and slice point *s* **shall** be a coverage identical to *c*, but containing exactly those cells from *c* which lie within *B*, with dimension *dname* removed from both the coverage's domain set and all of the coverage's cell coordinate positions, with the number of dimensions of the result coverage set to the number of dimensions *c* 

- **Test method:** Send valid *GetCoverage* requests to the server under test with a single slicing as the only subsetting operation. Check correctness of the coverage response returned. Do so up to the maximum number of dimensions supported by the server and for subsetting dimensions at any position in the list of dimensions. Pass test if all checks succeed.
- A.1.37 Dimension subsetting sequence invariance in *GetCoverage*
- Test id: /conf/core/getCoverage-response-multiple-subsetting
- **Test Purpose:** Requirement /req/core/getCoverage-response-multiple-subsetting: The response to a *GetCoverage* request containing multiple dimension– Subset elements shall be identical to applying the evaluation steps in Subclauses 8.4.2.3 and 8.4.2.4 to the coverage addressed in any sequence.
- **Test method:** Pick some combination of trimming and slicing operations on a given coverage. Construct a set of *GetCoverage* requests by building all permutations of these subsetting operations. Compare the results of all requests whether the result returned is identical. Pass test if all checks succeed.

## A.1.38 *GetCoverage* exceptions

Test id: /conf/core/getCoverage-exceptions

Test Purpose:	<ul> <li>Requirement /req/core/getCoverage-exception-noSuchCoverage:</li> <li>When a WCS server encounters an error while performing a <i>GetCoverage</i> operation it shall return an exception report message chosen as follows: <ul> <li>if the error occurs while performing some extension functionality: an exception as specified by the respective extension;</li> <li>otherwise, if an error occurs which is described in column "meaning of exception code" in Table 18: the corresponding exception as listed in Table 18;</li> <li>otherwise: an exception as specified in Clause 8 of [OGC 06-121r9].</li> </ul> </li> <li>For each listed exceptionCode, the contents of the locator parameter value shall be as specified in the right column of Table 18.</li> </ul>
Test method:	For each exception referenced in the requirement: Send an erroneous <i>Get-Coverage</i> request to the server under test provoking this exception, as per its definition. Check for proper exception reporting. Pass test if all checks succeed.
A.1.39 I	nformation coherence across request types
Test id:	/conf/core/information-coherence
Test Purpose:	<b>Requirement /req/core/information-coherence:</b> For every coverage identifier returned in a <i>GetCapabilities</i> response, <i>DescribeCoverage</i> and <i>GetCoverage</i> requests on such an identifier <b>shall</b> always deliver information about the same OfferedCoverage object.
Test method:	Send a valid <i>GetCapabilities</i> request to the server under test to obtain an identifier list, <i>idList</i> , of the coverages offered.
	For each identifier <i>id</i> within <i>idList</i> :
	• Issue a valid <i>DescribeCoverage</i> , resulting in response d <sub>id</sub>

- Issue a valid *GetCoverage* request retrieving the complete, unchanged coverage as specified in Subclause 8.4.2.2 (i.e., without any subsetting operation), resulting in response  $g_{id}$
- Check if common components of  $d_{id}$  and  $g_{id}$  (as per schema) are equal

Pass test if all checks succeed.

# A.1.40 Grid subsetting

# Test id: /conf/core/index-subsetting

Test Purpose: Requirement /req/core/index-subsetting: If a WCS implementation offers coverages of type GMLCOV::GridCoverage, GMLCOV::RectifiedGridCoverage, or GMLCOV::ReferenceableGridCoverage then it shall support the extension for indexed subsetting, which has URI identifier http://www.opengis.net/spec/WCS\_service-model\_indexsubsetting/1.0

- **Test method:** Determine the list of supported extensions via a valid *GetCapabilities* request; check that the extension required is listed.
- A.1.41 Protocol binding extensions
- Test id: /conf/core/protocol-extension
- Test Purpose: Requirement /req/core/protocol-extension: For the transmission of all operation requests and responses, WCS implementations shall support at least one WCS protocol extension, that is: an extension whose URI starts with http://www.opengis.net/spec/WCS\_protocol-binding\_
- **Test method:** Determine the list of supported extensions via a valid *GetCapabilities* request; check that there is at least one protocol extension listed.
- A.1.42 Coverage encoding format extensions
- Test id: /conf/core/format-extension

Test Purpose: Requirement /req/core/format-extension: For transmission of *GetCoverage* responses, WCS implementations shall support the coverage-encoding conformance class of the Coverage Format Extension, that is: the conformance class with URI http://www.opengis.net/spec/WCS\_coverageencoding/1.0/conf/coverage-encoding

**Test method:** Determine the list of supported extensions via a valid *GetCapabilities* request; check that the coverage-encoding conformance class is listed in the response.

-- end of ATS --