Open Geospatial Consortium

Approval Date: 2012-07-10

Publication Date: 2012-07-12

External identifier of this OGC® document: http://www.opengis.net/doc/IS/wcs-core-2.0.1

Reference number of this Document: OGC 09-110r4

Version: 2.0.1

Category: OGC® Interface Standard

Editor: Peter Baumann

OGC® WCS 2.0 Interface Standard- Core: Corrigendum

Copyright © 2012 Open Geospatial Consortium. To obtain additional rights of use, visit http://www.opengeospatial.org/legal/.

Warning

This document is an OGC Member approved corrigendum to existing OGC standard. This document is available on a royalty free, non-discriminatory basis. Recipients of this document are invited to submit, with their comments, notification of any relevant patent rights of which they are aware and to provide supporting documentation.

Document type: OGC® Interface Standard

Document subtype: Corrigendum

Document stage: Approved for public release

Document language: English

OGC 09-110r4

License Agreement

Permission is hereby granted by the Open Geospatial Consortium, ("Licensor"), free of charge and subject to the terms set forth below, to any person obtaining a copy of this Intellectual Property and any associated documentation, to deal in the Intellectual Property without restriction (except as set forth below), including without limitation the rights to implement, use, copy, modify, merge, publish, distribute, and/or sublicense copies of the Intellectual Property, and to permit persons to whom the Intellectual Property is furnished to do so, provided that all copyright notices on the intellectual property are retained intact and that each person to whom the Intellectual Property is furnished agrees to the terms of this Agreement.

If you modify the Intellectual Property, all copies of the modified Intellectual Property must include, in addition to the above copyright notice, a notice that the Intellectual Property includes modifications that have not been approved or adopted by LICENSOR.

THIS LICENSE IS A COPYRIGHT LICENSE ONLY, AND DOES NOT CONVEY ANY RIGHTS UNDER ANY PATENTS THAT MAY BE IN FORCE ANYWHERE IN THE WORLD.

THE INTELLECTUAL PROPERTY IS PROVIDED "AS IS", WITHOUT WARRANTY OF ANY KIND, EXPRESS OR IMPLIED, INCLUDING BUT NOT LIMITED TO THE WARRANTIES OF MERCHANTABILITY, FITNESS FOR A PARTICULAR PURPOSE, AND NONINFRINGEMENT OF THIRD PARTY RIGHTS. THE COPYRIGHT HOLDER OR HOLDERS INCLUDED IN THIS NOTICE DO NOT WARRANT THAT THE FUNCTIONS CONTAINED IN THE INTELLECTUAL PROPERTY WILL MEET YOUR REQUIREMENTS OR THAT THE OPERATION OF THE INTELLECTUAL PROPERTY WILL BE UNINTERRUPTED OR ERROR FREE. ANY USE OF THE INTELLECTUAL PROPERTY SHALL BE MADE ENTIRELY AT THE USER'S OWN RISK. IN NO EVENT SHALL THE COPYRIGHT HOLDER OR ANY CONTRIBUTOR OF INTELLECTUAL PROPERTY RIGHTS TO THE INTELLECTUAL PROPERTY BE LIABLE FOR ANY CLAIM, OR ANY DIRECT, SPECIAL, INDIRECT OR CONSEQUENTIAL DAMAGES, OR ANY DAMAGES WHATSOEVER RESULTING FROM ANY ALLEGED INFRINGEMENT OR ANY LOSS OF USE, DATA OR PROFITS, WHETHER IN AN ACTION OF CONTRACT, NEGLIGENCE OR UNDER ANY OTHER LEGAL THEORY, ARISING OUT OF OR IN CONNECTION WITH THE IMPLEMENTATION, USE, COMMERCIALIZATION OR PERFORMANCE OF THIS INTELLECTUAL PROPERTY.

This license is effective until terminated. You may terminate it at any time by destroying the Intellectual Property together with all copies in any form. The license will also terminate if you fail to comply with any term or condition of this Agreement. Except as provided in the following sentence, no such termination of this license shall require the termination of any third party end-user sublicense to the Intellectual Property which is in force as of the date of notice of such termination. In addition, should the Intellectual Property, or the operation of the Intellectual Property, infringe, or in LICENSOR's sole opinion be likely to infringe, any patent, copyright, trademark or other right of a third party, you agree that LICENSOR, in its sole discretion, may terminate this license without any compensation or liability to you, your licensees or any other party. You agree upon termination of any kind to destroy or cause to be destroyed the Intellectual Property together with all copies in any form, whether held by you or by any third party.

Except as contained in this notice, the name of LICENSOR or of any other holder of a copyright in all or part of the Intellectual Property shall not be used in advertising or otherwise to promote the sale, use or other dealings in this Intellectual Property without prior written authorization of LICENSOR or such copyright holder. LICENSOR is and shall at all times be the sole entity that may authorize you or any third party to use certification marks, trademarks or other special designations to indicate compliance with any LICENSOR standards or specifications.

This Agreement is governed by the laws of the Commonwealth of Massachusetts. The application to this Agreement of the United Nations Convention on Contracts for the International Sale of Goods is hereby expressly excluded. In the event any provision of this Agreement shall be deemed unenforceable, void or invalid, such provision shall be modified so as to make it valid and enforceable, and as so modified the entire Agreement shall remain in full force and effect. No decision, action or inaction by LICENSOR shall be construed to be a waiver of any rights or remedies available to it.

None of the Intellectual Property or underlying information or technology may be downloaded or otherwise exported or reexported in violation of U.S. export laws and regulations. In addition, you are responsible for complying with any local laws in your jurisdiction which may impact your right to import, export or use the Intellectual Property, and you represent that you have complied with any regulations or registration procedures required by applicable law to make this license enforceable.

Conten	ıt	Page
4.1	coverage	10
4.2	GML coverage	
4.3	offered coverage	
4.4	(coverage) subsetting	
4.5	(coverage) trimming	
4.6	(coverage) slicing	
4.7	Native Format	
5.1	Use of term "coverage"	
5.2	UML notation	
5.3	Data dictionary tables.	
5.4	Namespace prefix conventions	
5.5	XPath / Schematron notation	
5.6	Multiple representations	
6.1	Overview	
6.2	OfferedCoverage	
6.3	Coverage	
6.4	ServiceParameters	
6.5	ServiceMetadata	
7.1	WCS operation types	
7.2	WCS service handling package	
8.1	Overview	
8.2	GetCapabilities operation	
8.2.1	GetCapabilities request	
8.2.2	GetCapabilities response	
8.2.3	Sample GetCapabilities request and response	
8.2.4	GetCapabilities exceptions	
8.3	DescribeCoverage operation	
8.3.1	DescribeCoverage request	
8.3.2	DescribeCoverage response	
8.3.3	DescribeCoverage exceptions	
8.4	GetCoverage operation	
8.4.1	GetCoverage request	
8.4.2	GetCoverage response	
8.4.3	GetCoverage exceptions	
8.5	Information Coherence	
9.1	Overview	
9.2	Protocol binding	
9.3	Coverage encoding formats	
A.1	Conformance Test Class: core	
A.1.1	Coverage structure contains Envelope	
A.1.2	Coverage structure contains srsName	
A.1.3	Coverage structure contains axisLabels	
A.1.4	Coverage element name dictionary	
A.1.5	Coverage element name lookup	
_		

OGC 09-110r4

A.1.6	ServiceMetadata structure	44
A.1.7	GetCapabilities: Profile lists valid external conformance classe	es 44
A.1.8	GetCapabilities response contents: OperationsMetadata	45
A.1.9	Formats supported	
A.1.10	Request base	
A.1.11	Service name	45
A.1.12	Version number	
A.1.13	Correct GetCapabilities request structure	
A.1.14	Correct GetCapabilities response structure	
A.1.15	GetCapabilities response contents: service metadata	
A.1.16	GetCapabilities response contents: Coverage summary	
A.1.17	DescribeCoverage supported	
A.1.18	Correct DescribeCoverage request structure	
A.1.19	Valid coverage identifiers in DescribeCoverage request	
A.1.20	Correct DescribeCoverage response structure	
A.1.21	DescribeCoverage returns information on all coverages requested	
A.1.22	Correct DescribeCoverage response contents	
A.1.23	DescribeCoverage srsName value	
A.1.24	DescribeCoverage exceptions	
A.1.25	GetCoverage supported	
A.1.26	GetCoverage request structure	
A.1.27	GetCoverage request addresses existing coverage	
A.1.28	GetCoverage: acceptable format	
A.1.29	GetCoverage: acceptable mediaType	
A.1.30	GetCoverage request parameter dimension	
A.1.31	No duplicate dimension subsetting in GetCoverage	
A.1.32	GetCoverage trimming within coverage limits	
A.1.33	GetCoverage slicing within coverage limits	
A.1.34 A.1.35	GetCoverage response structure	
A.1.35 A.1.36	Correct coverage representation in <i>GetCoverage</i> result	
A.1.30 A.1.37	Correct coverage contents in <i>GetCoverage</i> result	
A.1.38	GetCoverage trimming operation	59
A.1.39	GetCoverage slicing operation	
A.1.40	Dimension subsetting sequence invariance in <i>GetCoverage</i>	
A.1.41	GetCoverage exceptions	
A.1.42	Information coherence across request types	
A.1.43	Protocol binding extensions	
Tables	J. Comments of the comments of	Page
Table 1	— Namespace mappings	
Table 1	— WCS CoverageOfferings components	
Table 3	— WCS WCS OfferedCoverage components	
Table 4	— WCS WCS OfferedCoverage components — WCS ServiceParameters components	
1 4016 4	— web servicerarameters components	13

Table 5	— WCS CoverageSubtype components	15
Table 6	— WCS ServiceMetadata additional components	17
Table 7	— WCS RequestBase components	19
Table 8	— WCS GetCapabilities components	20
Table 9	— WCS Capabilities components	21
Table 10 components	— WCS CoverageSummary additional components soriginate from OWS Common)	*
Table 11	— WCS DescribeCoverage components	26
Table 12	— WCS CoverageDescriptions components	28
Table 13	— WCS CoverageDescription components	28
Table 14	— WCS ServiceParameters components	29
Table 15	— Exception codes for DescribeCoverage operation	30
Table 16	— WCS GetCoverage operation request	32
Table 17	- WCS DimensionSubset structure	33
Table 18	— WCS DimensionTrim structure	33
Table 19	— WCS DimensionSlice structure	34
Table 20	— Exception codes for GetCoverage operation	38

i. Preface

This document specifies the service core of an OGC Web Coverage Service (WCS). As such, this standard is based on the GML Application Schema for Coverages [OGC 09-146r1], OWS Common [OGC 06-121r9], and OGC Abstract Topic 6 [OGC 07-011].

Suggested additions, changes, and comments on this draft document are welcome and encouraged. Such suggestions may be submitted by email message or by making suggested changes in an edited copy of this document.

Attention is drawn to the possibility that some of the elements of this document may be the subject of patent rights. The Open Geospatial Consortium shall not be held responsible for identifying any or all such patent rights.

Recipients of this document are requested to submit, with their comments, notification of any relevant patent claims or other intellectual property rights of which they may be aware that might be infringed by any implementation of the standard set forth in this document, and to provide supporting documentation.

ii. Terms and definitions

This document uses the standard terms defined in Subclause 5.3 of [OGC 06-121r9], which is based on the ISO/IEC Directives, Part 2, Rules for the structure and drafting of International Standards. In particular, the word "shall" (not "must") is the verb form used to indicate a requirement to be strictly followed to conform to this standard.

iii. Submitting organizations

The following organizations have submitted this Interface Specification to the Open Geospatial Consortium, Inc.:

- Jacobs University Bremen
- rasdaman GmbH
- National Center for Atmospheric Research (NCAR)
- Oracle USA
- PCI Geomatics Inc.
- ERDAS, Inc.

- EOX IT Services GmbH
- Spot Image
- BAE Systems C3I Systems
- Natural Environment Research Council (NERC)
- George Mason University

iv. Document Contributor Contact Points

Name	Organization
Peter Baumann	Jacobs University Bremen, rasdaman GmbH
Jinsongdi Yu	Jacobs University Bremen
Max Martinez	ERDAS, Inc.
Stephan Meissl	EOX IT Services GmbH

v. Revision history

Date	Release	Author	Paragraph modified	Description
2009-11-08		Peter Baumann, Andrei Aiordachioiae	All	Created
2012-02-06		Peter Baumann, Jinsongdi Yu, Stephan Meissl	Many	corrigenda

vi. Changes to the OGC® Abstract Specification

The OGC® Abstract Specification does not require any changes to accommodate the technical contents of this (part of this) document.

vii. Future Work

Based on this WCS core interface standard, several extensions are foreseen; see [6] for a tentative list.

Introduction

The OGC Web Coverage Service (WCS) supports electronic retrieval of geospatial data as "coverages" – that is, digital geospatial information representing space/time-varying phenomena.

This document specifies the WCS core; every implementation of a WCS shall adhere to this standard. This standard defines only basic requirements. Extensions to the core define extensions to meet additional requirements, such as the response encoding. Indeed, additional extensions are required in order to completely specify a WCS for implementation.

A WCS provides access to coverage data in forms that are useful for client-side rendering, as input into scientific models, and for other clients. The WCS may be compared to the OGC Web Feature Service (WFS) [4] and the Web Map Service (WMS) [5]. As WMS and WFS service instances, a WCS allows clients to choose portions of a server's information holdings based on spatial constraints and other query criteria.

Unlike WMS, which returns spatial data to be portrayed as static maps (rendered as pictures by the server), the Web Coverage Service provides available data together with their detailed descriptions; defines a rich syntax for requests against these data; and returns data with its original semantics (instead of pictures) which may be interpreted, extrapolated, etc., and not just portrayed.

Unlike WFS, which returns discrete geospatial features, the Web Coverage Service returns coverages representing space/time-varying phenomena that relate a spatio-temporal domain to a (possibly multidimensional) range of properties. As such, WCS focuses on coverages as a specialized class of features and, correspondingly, defines streamlined functionality.

WCS 2.0 uses the coverage model of the GML Application Schema for Coverages [OGC 09-146r1] which has been developed with the goal that coverages handled by a WCS can be more easily interchanged with other OGC services. WCS 2.0 supports all coverage types supported by said Application Schema; it is not constrained to quadrilateral grid coverages like previous WCS versions.

Explanations and best practices for users and implementers of WCS 2.0 are provided in [6].

OGC® WCS 2.0 Interface Standard- Core

1 Scope

This document specifies how a Web Coverage Service (WCS) offers multi-dimensional coverage data for access over the Internet. This document specifies a core set of requirements that a WCS implementation must fulfil. WCS extension standards add further functionality to this core; some of these are required in addition to the core to obtain a complete implementation. This document indicates which extensions, at a minimum, need to be considered in addition to this core to allow for a complete WCS implementation.

This core does not prescribe support for any particular coverage encoding format. This also holds for GML as a coverage delivery format: while GML constitutes the canonical format for the *definition* of WCS, it is not required by this core that a concrete instance of a WCS service *implements* the GML coverage format. WCS extensions specifying use of data encoding formats in the context of WCS are designed in a way that the GML coverage information contents specified in this core is consistent with the contents of an encoded coverage.

2 Conformance

Standardization target are WCS 2.0 implementations (currently: servers).

This document establishes a single requirements class, *core*, of http://www.opengis.net/spec/WCS/2.0/req/core with a single pertaining conformance class, *core*, with URI http://www.opengis.net/spec/WCS/2.0/conf/core. Requirements and conformance test URIs defined in this document are relative paths to be appended to http://www.opengis.net/spec/WCS/2.0/.

Annex A lists the conformance tests which shall be exercised on any software artefact claiming to implement an OGC WCS.

3 Normative references

This *OGC WCS 2.0 Core* specification consists of the present document and an XML Schema. The complete specification is identified by OGC URI http://www.opengis.net/spec/WCS/2.0, the document has OGC URI http://www.opengis.net/doc/IS/wcs-core-2.0.1.

The complete specification is available for download from http://www.opengis.net/spec/WCS/2.0; additionally, the XML Schema is posted online at http://schemas.opengis.net/wcs/2.0/ as part of the OGC schema repository. In the event of a discrepancy between bundled and schema repository versions of the XML Schema files, the schema repository shall be considered authoritative.

The following normative documents contain provisions that, through reference in this text, constitute provisions of this specification. For dated references, subsequent amendments to, or revisions of, any of these publications do not apply. For undated references, the latest edition of the normative document referred to applies.

OGC 07-036, *Geography Markup Language (GML) Encoding Standard*, version 3.2.1 Conformance classes used:

GML writing

OGC 06-121r9, OGC Web Service Common Specification, version 2.0

Conformance classes used:

• GetCapabilities operation (Clause 7)

OGC 09-146r2, OGC® GML Application Schema for Coverages, version 1.0

Conformance classes used:

• gml-coverage

4 Terms and definitions

For the purposes of this document, the terms and definitions given in the above references apply. In addition, the following terms and definitions apply.

4.1 coverage

feature that acts as a function to return values from its range for any direct position within its spatiotemporal domain [OGC 07-011]

4.2 GML coverage

feature which is a concrete subclass (specialization) of gmlcov: AbstractCoverage

NOTE The term "GML coverage" does not imply that such a coverage always needs to be represented by a GML document; a coverage can well be represented by some well-known encoding different from GML as long as the data model contents is semantically equivalent.

4.3 offered coverage

extended \rightarrow GML coverage structure, stored on a WCS server and accessible by clients via WCS operations, which additionally carries WCS service relevant information

4.4 (coverage) subsetting

operation on $\rightarrow GML$ coverages which, for a coverage provided, extracts part or all of its cell/value pairs and returns a $\rightarrow GML$ coverage containing these cell/value pairs

4.5 (coverage) trimming

 \rightarrow GML coverage subsetting operation which returns a \rightarrow coverage with the same number of dimensions as the input \rightarrow GML coverage

4.6 (coverage) slicing

 \rightarrow GML coverage subsetting operation which returns a \rightarrow GML coverage with a reduced number of dimensions as compared to the input \rightarrow GML coverage

4.7 Native Format

encoding format where, in a *GetCoverage* request, the range set values can be obtained unaltered

5 Conventions

5.1 Use of term "coverage"

The definition of "coverage" in Subclause 4.1 is the generic one provided by Abstract Topic 6 [OGC 07-011]. The term "GML coverage" is coined to denote the concrete data structure definition provided in the document on hand, relying on the GML Application Schema for Coverages [OGC 09-146r1] and SWE Common [OGC 08-094].

For the remainder of this document, "coverage" shall be understood as shorthand for "GML coverage" unless explicitly stated otherwise.

5.2 UML notation

Unified Modeling Language (UML) static structure diagrams appearing in this specification are used as described in Subclause 5.2 of OGC Web Service Common [OGC 06-121r9]. Further, the following conventions hold:

- UML elements having a package name of "OWS Common" are those defined in the UML model of OWS Common [OGC 06-121r9].
- UML elements having a package name of GML are those defined in the UML model of GML [OGC 07-036].
- UML elements having a package name of "SWE Common" are those defined in the UML model of SWE Common [OGC 08-094].
- UML elements having a package name of GMLCOV are those defined in the UML model of the GML Application Schema for Coverages [OGC 09-146r1].
- UML elements not qualified with a package name are those defined in this Standard.
- UML data type Any is used here as an equivalence to XML's xsd:any.

5.3 Data dictionary tables

The UML model data dictionary is specified herein in a series of tables. The contents of the columns in these tables are described in Subclause 5.5 of [OGC 06-121r9]. The contents of these data dictionary tables are normative, including any table footnotes.

For the reader's convenience, table rows describing inherited components are shaded.

5.4 Namespace prefix conventions

The following namespaces are used in this document. The prefix abbreviations used constitute conventions used here, but are **not** normative. The namespaces to which the prefixes refer are normative, however.

 Prefix
 Namespace URI
 Description

 xsd
 http://www.w3.org/2001/XMLSchema
 XML Schema

 gml
 http://www.opengis.net/gml/3.2
 GML 3.2.1

 gmlcov
 http://www.opengis.net/gmlcov/1.0
 GML Application Schema for Coverages 1.0

 wcs
 http://www.opengis.net/wcs/2.0
 WCS 2.0

Table 1 — Namespace mappings

5.5 XPath / Schematron notation

Requirements on the contents of XML documents, derivation of complex entities, and the contents of WCS responses are specified herein using XPath 2.0 and Schematron.

5.6 Multiple representations

When multiple representations of the same information are given in a specification document, then reference to the XML schema takes precedence.

6 WCS data model

6.1 Overview

This clause specifies the underlying coverage data model used in the later clauses of this standard. For reasons of extensibility and flexibility, many components of the core GML structure CoverageOfferings introduced in this standard are left underspecified (e.g., in terms of multiplicity of the elements or proper semantics and use of a component), sometimes even in cases where other standards applying (like OWS Common and SWE Common) leave such details open. Any item thus underspecified can be handled arbitrarily by implementations – among others, a server is free to deliver optional elements or not, and a client is free to ignore optional elements when present. Note, however, that WCS extensions may regulate further syntax and semantics of such underspecified items.

A WCS server offers a – possibly empty – set of coverage objects. The offering of a WCS server is described by a single instance of type CoverageOfferings. The components of CoverageOfferings are as shown in Figure 1 and Table 2.

NOTE For brevity, the substructures of domainSet, rangeType, and rangeSet have been omitted in Figure 1. OGC document [OGC 09-146r1] contains their complete definitions.

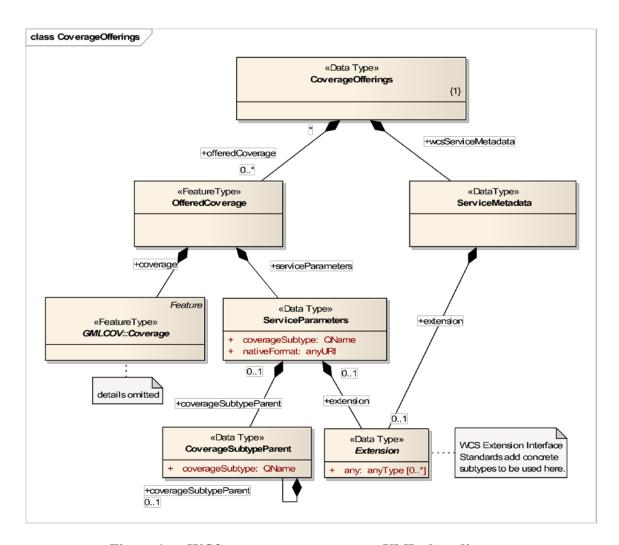


Figure 1 — WCS CoverageOfferings UML class diagram

Table 2 — WCS CoverageOfferings components

Name	Definition	Data type	Multiplicity
offered- Coverage	Set of coverages offered by this service	OfferedCoverage	zero or more (optional)
service- Metadata	Information specific to this WCS service as a whole	ServiceMetadata	one (mandatory)

6.2 OfferedCoverage

An OfferedCoverage contains a coverage as specified in the GML Application Schema for Coverages [OGC 09-146r1] and the further standards referenced therein. The components of an OfferedCoverage are detailed in Figure 1 and Table 3.

service-

Parameters

Name	Definition	Data type	Multiplicity
coverage	The coverage	GMLCOV::Coverage	one (mandatory)

ServiceParameters

one

(mandatory)

Table 3 — WCS WCS OfferedCoverage components

Coverages are uniquely identified within a service through the GML::Id attribute of the root of the coverage component. The corresponding requirement is stated in Subclause 8.5.

Service parameters individual

for the coverage on hand

NOTE Class GMLCOV:: AbstractCoverage inherits this attribute from class GML:: AbstractFeature according to GML [OGC 07-036] and the GML Application Schema for Coverages [OGC 09-146r1].

6.3 Coverage

Coverages offered through a WCS need to fulfil particular requirements to allow for the WCS operations. Concretely, coordinate-based subsetting is based on the gml:Envelope structure of a coverage; to this end, this optional GML element is made mandatory in this Core. The gml:Envelope is part of the gml:boundedBy element which is defined in gml:AbstractFeature, cf. [OGC 09-146r1]. As both *DescribeCoverage* and *GetCoverage* responses inherit from gml:AbstractFeature, the gml:boundedBy element can be provided by both.

Requirement 1 /req/core/structure-boundedBy:

The coverage element of every OfferedCoverage shall contain a valid gml:boundedBy element.

Dependency: http://www.opengis.net/spec/GMLCOV/1.0/conf/gml-coverage

NOTE Requirements on the contents of this element are specified in [OGC 07-036].

Additionally, this gml:boundedBy element shall specify an srsName attribute.

Requirement 2 /reg/core/structure-with-srsName:

The srsName attribute in the gml: Envelope element of the gml: boundedBy element of the coverage element of an OfferedCoverage shall not be empty.

Dependency: http://www.opengis.net/spec/GMLCOV/1.0/conf/gml-coverage

NOTE Requirements on the contents of this attribute are specified in [OGC 07-036].

The gml:boundedBy element of a coverage shall specify an axisLabels attribute containing the coverage's dimension axis names. This is necessary as domain subsetting refers to them.

Requirement 3 /req/core/structure-with-axisLabels:

The axisLabels attribute in the gml:Envelope element of the gml:boundedBy element of the coverage element of an OfferedCoverage shall not be empty.

Dependency: http://www.opengis.net/spec/GMLCOV/1.0/conf/gml-coverage

NOTE Requirements on the contents of this attribute are specified in [OGC 07-036].

It follows the construction rules given in OWS Common [OGC 06-121r9].

6.4 ServiceParameters

WCS ServiceParameters include coverage-specific information about functionality the server can offer on a particular coverage (as opposed to the overall service description provided by ServiceMetadata, see Subclause 6.5). The definition of ServiceParameters is shown in Figure 1 and Table 4 and Table 5.

The Native Format of a coverage is a provider-chosen encoding format which allows to encode the coverage on hand in a way that all range set values can be obtained unaltered.

The coverage subtype and coverage subtype parent together represent a list, modelled as recursive elements, which establish the subtype path from the coverage's most concrete type through its parent type, up to (but excluding) the AbstractCoverage type.

Requirement 4 /req/core/coverageSubtype-content:

The coverageSubtype and coverageSubtypeParent components in the ServiceParameters of an OfferedCoverage shall be constructed as given in Table 4 and Table 5 and the respective XML Schema being part of this standard.

Name	Definition	Data type	Multiplicity
native- Format	MIME type identifier of the coverage's Native Format	anyURI	one (mandatory)
coverage- Subtype	Coverage type name	QName	one (mandatory)
coverage- Subtype- Parent	Recursive list of the coverage's supertypes	CoverageSubtype Parent	zero or one (optional)
extension	Any kind of ancillary data	Extension	zero or one (optional)

Table 4 — WCS ServiceParameters components

Table 5 — WCS CoverageSubtypeParent components

Name	Definition	Data type	Multiplicity
coverage- Subtype	Coverage type name (i.e., element name of the root of the coverage)	QName	one (mandatory)
coverage- Subtype- Parent	Recursive list of the coverage's supertypes	CoverageSubtype Parent	zero or one (optional)

Component CoverageSubtype characterizes the type of the OfferedCoverage by indicating the coverage type, optionally together with (part or all of) its subtype hierarchy in the coverageSubtypeParent component. This information is delivered in *GetCapabilities* and *DescribeCoverage* to allow clients an estimation of the amount of data to be expected in the domain and range set.

NOTE Both domain set and range set of a coverage can become quite large; which of these can become unwieldy for complete transfer is determined by the type of the coverage. In gridded coverages, for example, the range set usually is the large part. In multi-solid coverages the domain set may become large while the range set usually will be small.

Example For a coverage of type RectifiedGridCoverage of supertype Abstract-DiscreteCoverage of supertype AbstractCoverage the following is an admissible coverageSubtype hierarchy:

NOTE A hierarchy does not have to run up to AbstractCoverage, it can stop at any level earlier in the hierarchy.

Normally, the coverage type will be given by one of the concrete (instantiatable) coverage types defined in the GML Application Schema for Coverages [OGC 09-146r1]. However, WCS extensions may derive further coverage types, and these are candidates for the CoverageSubtype as well.

Requirement 5 /req/core/coverageSubtype-reference:

The content model definition of the coverage type referenced in the <code>coverageSubtype</code> in the <code>ServiceParameters</code> of an <code>OfferedCoverage</code> shall either be normatively referenced by this WCS Core or by a WCS extension requirements class supported by the server.

Component extension is provided as a canonical place for extensions to define coverage-specific service quality information which is not part of Coverage. It follows the construction rules given in OWS Common [OGC 06-121r9].

The ServiceParameters section is delivered – in different shapes – in both *GetCapabilities* and *DescribeCoverage* response, but is not included in the coverage when delivered via *GetCoverage*.

6.5 ServiceMetadata

WCS ServiceMetadata provide service details plus information about the concrete service capabilities of the WCS service as a whole (as opposed to coverage-specific Service-Parameters, see Subclause 6.4). The WCS ServiceMetadata component extension

defines a canonical place for additional information provided, e.g., by WCS extension standards. This structure is shown in Figure 1, Table 6, and Table 10.

NOTE The definition of ServiceMetadata is local to WCS and has nothing to do with the OWS Common [OGC 06-121r9] element of the same name.

Requirement 6 /req/core/serviceMetadata-structure:

The ServiceMetadata structure shall adhere to Figure 2 and Table 6.

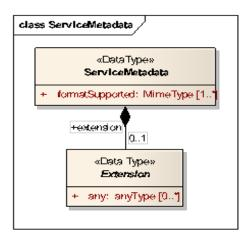


Figure 2 — WCS ServiceMetadata UML class diagram

Table 6 — WCS ServiceMetadata ac	additional co	mponents
----------------------------------	---------------	----------

Name	Definition	Data type	Multiplicity
formatSupported	Coverage encoding formats supported by this server	MimeType	one or more (optional)
extension	Any kind of ancillary information about the service	Extension	zero or one (optional)

Among other information, the URI identifiers of all conformance classes of OGC standards supported in addition to this WCS Core are published by the server.

Requirement 7 /req/core/conformance-class-in-profile:

Each element in the Profile list of the ServiceIdentification shall be the identifier of an OGC Interface Standard conformance class.

NOTE Typically, these will be WCS extensions and application profiles.

The operations metadata specified in OWS Common [OGC 06-121r9] describe the request types supported by the server. For the WCS Core, these are *GetCapabilities*, *DescribeCoverage*, and *GetCoverage*; extensions may add further request types to this list.

Requirement 8 /req/core/operationsMetadata:

The OperationsMetadata component **shall** contain three Operation instances with case-sensitive name values "GetCapabilities", "DescribeCoverage", and "GetCoverage", respectively.

- NOTE 1 Further operation instances can be present, this is only a minimum requirement of this WCS Core extensions may add further request types.
- NOTE 2 See [OGC 06-121r9] for proper use of the many optional elements in an OWS Common OperationsMetadata structure.
- NOTE 3 OWS Common 2.0 [OGC 06-121r9], for historical reasons, uses different names for Service-Metadata. In said standard, Figure 3 uses "OWSServiceMetadata", Table 8 uses "service metadata document", and owsGetCapabilities.xsd uses "CapabilitiesBaseType". (The name CapabilitiesBaseType is used because the XML encoding of service metadata is commonly named Capabilities, and the suffix "Base" is used because it does not include any Contents, since not all services have Contents). Except for not including Contents in the XML Schema, all three names mean the same service metadata.

The Capabilities document lists all coverage encoding formats, identified by their MIME type, in which the server on hand can return coverages.

Requirement 9 /req/core/formats-supported:

Each wcs: formatSupported elements shall hold one MIME type identifier.

NOTE 1 MIME type identifiers should be those specified in some OGC coverage format encoding conformance class, although implementations may support additional formats.

NOTE 2 Only those formats listed in the wcs:formatSupported element can effectively used by clients (see Requirement 28), independent from the format encoding extensions listed in the ows:Profile elements.

7 WCS service model

7.1 WCS operation types

The WCS interface herein specified supports retrieval of geospatial coverage data – that is, digital geospatial information representing space/time-varying phenomena [OGC 07-011]. To this end, the WCS interface specifies the following operations that may be invoked by a WCS client and performed by a WCS server:

- a) GetCapabilities This operation allows a client to request information about the server's capabilities and coverages offered (see Subclause 8.2).
- b) DescribeCoverage This operation allows a client to request detailed metadata on selected coverages offered by a server (see Subclause 8.3).
- c) GetCoverage This operation allows a client to request a coverage comprised of selected range properties at a selected set of spatio-temporal locations, expedited in some coverage encoding format (see Subclause 8.4).

NOTE Extensions to this WCS Core may add further operation types.

A client should first, during a sequence of WCS requests, issue a *GetCapabilities* request to the server to obtain an up-to date listing of available data. Then, it may issue a *DescribeCoverage* request to find out more details about particular coverages offered. To retrieve a coverage or a part thereof, a client will issue a *GetCoverage* request.

NOTE A WCS server can change its offering at any time, in particular: between a *GetCapabilities*, a subsequent *DescribeCoverage*, and a subsequent *GetCoverage* request. Such a change in the service offering can be effected, e.g., through an intervening WCS-T [2] request.

7.2 WCS service handling package

The *DescribeCoverage* and *GetCoverage* request types make use of the RequestBase structure which mimics the OWS Common [OGC 06-121r9] RequestBase data structure, with the following adaptations, as shown in Figure 3 and Table 7:

- Attributes service contains the WCS service name, which is fixed to the string "WCS".
- Attributes version contains the WCS version number, which is fixed to the string "2.0.1".
- Extension is a placeholder for further request parameters defined by WCS extension standards.

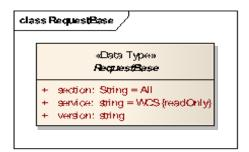


Figure 3 — WCS RequestBase data structure UML class diagram

Name	Definition	Data type	Multiplicity
service	Service name	String, fixed to "WCS"	one (mandatory)
version	Coverage identifiers	String, fixed to "2.0.1"	one or more (mandatory)
extension	Any ancillary information to be sent from client to server	Any	zero or more (optional)

Table 7 — WCS RequestBase components

Requirement 10/req/core/requestbase:

All WCS requests, except *GetCapabilities*, **shall** use a data structure which is a subtype of RequestBase.

NOTE This applies not only to the request types in the Core, but to any request type supported by the service on hand.

Requirement 11/req/core/service-name:

For all WCS request types, the request service parameter **shall** have a fixed value of "WCS".

Requirement 12/req/core/version-number:

For all WCS request types, the request version parameter **shall** have a fixed value of "2.0.1".

8 WCS operations

8.1 Overview

In this Clause, the WCS core operations *GetCapabilities*, *DescribeCoverage*, and *GetCoverage* are specified. Their definitions are based on the GML structure specified in Clause 6.

8.2 GetCapabilities operation

A *GetCapabilities* operation, as required by OWS Common [OGC 06-121r9], allows a WCS client to retrieve service and coverage metadata offered by a WCS server.

8.2.1 GetCapabilities request

Requirement 13/req/core/getCapabilities:

A *GetCapabilities* request **shall** consist of a GetCapabilities structure as defined in Figure 4 and Table 8.

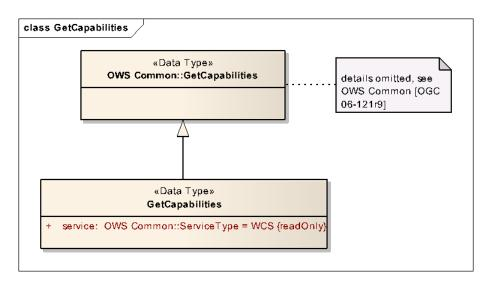


Figure 4 — WCS GetCapabilities operation request UML class diagram

Table 8 — WCS GetCapabilities components

Name	Definition	Data type	Multiplicity
service	Service name	String, fixed to "WCS"	one (mandatory)

8.2.2 GetCapabilities response

The *GetCapabilities* response document consists of a service metadata section and an optional contents section. Service metadata are those defined in the serviceMetadata component

of the server's coverage offering. The contents section delivers information about the coverage offering of the server. Figure 5 and Table 9 show this structure.

Requirement 14/req/core/wcsServiceMetadata-structure:

The response to a successful *GetCapabilities* request **shall** consist of a Capabilities structure as defined in Figure 5, Table 9, Figure 6, and Table 10.

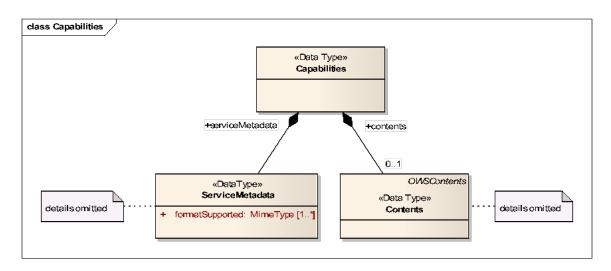


Figure 5 — WCS Capabilities UML class diagram

Table 9	-WCS Capab:	ilities components
---------	-------------	--------------------

Name	Definition	Data type	Multiplicity
service- Metadata	Service metadata and functionality specific information	ServiceMetadata	one (mandatory)
contents	Information about coverages offered by this service	Contents	zero or one (optional)

The Contents section provides details about the coverages offered by the service. Its structure is derived from the Contents definition in OWS Common [OGC 06-121r9] along the mechanism prescribed there:

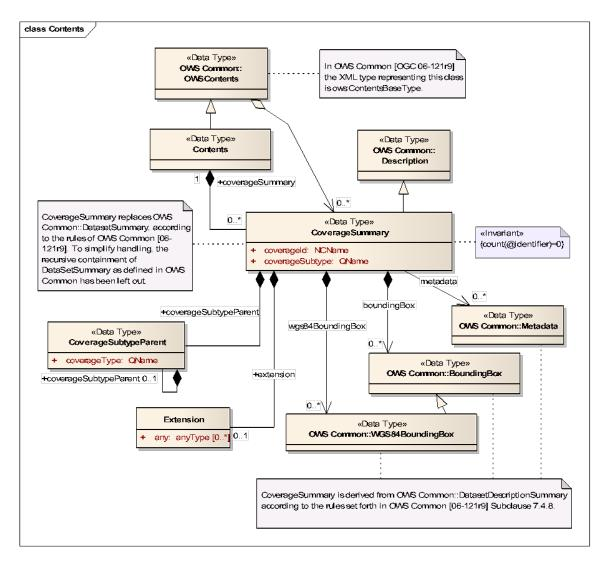


Figure 6 — WCS Contents and CoverageSummary UML class diagram

- a) DatasetSummary is renamed to CoverageSummary.
- b) This CoverageSummary is extended (over DatasetSummary) with two additionnal components: coverageId for the coverage identification and the coverage-Subtype/coverageSubtypeParent for unambiguously describing the coverage's type.
- c) The DatasetSummary attribute identifier is omitted (ie, set to cardinality zero in the XML Schema). Identification of items (i.e., coverages) offered is done through coverageId instead (see Figure 6 and Table 10).

Table 10 — WCS CoverageSummary additional components (shaded components originate from OWS Common)

Name	Definition	Data type	Multiplicity
coverageId	Identifier of a coverage of- fered by the service on hand	NCName	one (mandatory)
coverage- Subtype	Type name of the coverage on hand	QName	one (mandatory)
coverage- Subtype- Parent	Recursive list of the coverage's supertypes	CoverageSubtype- Parent	zero or one (optional)
extension	Further metadata	Extension	zero or one (optional)
wgs84- BoundingBox	Minimum bounding rectangle surrounding dataset, using WGS 84 CRS with decimal degrees and longitude before latitude	OWS Common:: WGS84BoundingBox	zero or more (optional)
boundingBox	Minimum bounding rectangle surrounding dataset, in available CRS	OWS Common:: BoundingBox	zero or more (optional)
metadata	Reference to more metadata about this dataset	OWS Common:: Metadata	zero or one (optional)

NOTE OWS Common [OGC 06-121r9] Table 21 footnotes contain further normative rules for wgs-84BoundingBox and boundingBox. See OWS Common [OGC 06-121r9] for more details on the proper use of the many optional elements in an OWS Common Contents structure.

Requirement 15/req/core/wcsServiceMetadata-contents:

If present in the response to a successful *GetCapabilities* request, the Contents section components, where present, **shall** be populated using the semantics specified by OWS Common [OGC 06-121r9].

Dependency: [OGC 06-121r9] Clause 7 (http://www.opengis.net/doc/OWS/2.0/clause/7)

Whether a Contents section is provided in the response is up to the server. If it is provided then all coverage identifiers reported shall be valid:

Requirement 16 /req/core/coverageSummary:

In the response to a successful *GetCapabilities* request containing a CoverageSummary section, each coverage identifier listed **shall** refer to a coverage offered by the server.

NOTE There may be coverages which are not reported via *GetCapabilities*, but nevertheless accessible through *DescribeCoverage* and *GetCoverage*.

8.2.3 Sample GetCapabilities request and response

Example A *GetCapabilities* request may look like this:

http://www.acme.com/wcs?SERVICE=WCS

&ACCEPTVERSIONS=2.0.1

&REQUEST=GETCAPABILITIES

Example The response to a valid *GetCapabilities* may look like this:

```
<?xml version="1.0" encoding="UTF-8"?>
<wcs:Capabilities xmlns:xsi='http://www.w3.org/2001/XMLSchema-instance'</p>
 xmlns:ows='http://www.opengis.net/ows/2.0'
 xmlns:wcs='http://www.opengis.net/wcs/2.0'
 xmlns:gml='http://www.opengis.net/gml/3.2'
 xmlns='http://www.opengis.net/ows/2.0'
 xmlns:xlink='http://www.w3.org/1999/xlink'
 xsi:schemaLocation='www.opengis.net/wcs/2.0 http://schemas.opengis.net/wcs/2.0/wcsAll.xsd'
 version="2.0.1">
  <ServiceIdentification>
     <Title>rasdaman</Title>
     <a href="mailto:</a> <a href="mailto:Abstract">Abstract</a> <a href="mailto:Abstract">Abstract</a> <a href="mailto:Abstract">Abstract</a> <a href="mailto:Abstract">Abstract</a> <a href="mailto:Abstract">Abstract</a> <a href="mailto:Abstract">Abstract</a>
     <ServiceType>OGC WCS</ServiceType>
     <ServiceTypeVersion>2.0.1/ServiceTypeVersion>
     <Profile>
       http://www.opengis.net/spec/WCS/2.0/conf/core
     </Profile>
     <Profile>
       http://www.opengis.net/spec/WCS service-model processing/1.1/conf/processing
     </Profile>
     <Profile>
       http://www.opengis.net/spec/WCS protocol-binding get-kvp/1.0/conf/get-kvp
     </Profile>
     <Profile>
       http://www.opengis.net/spec/WCS coverage-encoding netcdf/1.0/conf/netcdf
     </Profile>
  </ServiceIdentification>
  <ServiceProvider>
     <ProviderName>Jacobs University Bremen/ProviderName>
     <ProviderSite xlink:href="http://www.jacobs-university.de/"/>
     <ServiceContact>
        <IndividualName>Andrei Aiordachioaie
       <PositionName>Developer</PositionName>
        <ContactInfo>
          <Phone>
             <Voice></Voice>
          </Phone>
       </ContactInfo>
     </ServiceContact>
  </ServiceProvider>
  <OperationsMetadata>
     <Operation name="GetCapabilities">
        <DCP>
             <Get xlink:href="http://server:port/GetCapabilitiesURL"/>
          </HTTP>
        </DCP>
     </Operation>
     <Operation name="DescribeCoverage">
        <DCP>
```

```
<HTTP>
           <Get xlink:href="http://server:port/DescribeCoverageURL"/>
         </HTTP>
      </DCP>
    </Operation>
    <Operation name="GetCoverage">
      <DCP>
         <HTTP>
           <Get xlink:href="http://server:port/GetCoverageURL"/>
      </DCP>
    </Operation>
  </OperationsMetadata>
 <wcs:ServiceMetadata>
    <wcs:formatSupported>image/tiff</wcs:formatSupported>
 </wcs:ServiceMetadata>
  <wcs:Contents>
    <wcs:CoverageSummary>
      <wcs:CoverageId>C0001</wcs:CoverageId />
      <wcs:CoverageSubtype>GridCoverage</wcs:CoverageSubtype>
    </wcs:CoverageSummary>
    <wcs:CoverageSummary>
      <wcs:CoverageId>C0002</wcs:CoverageId />
      <wcs:CoverageSubtype>MultiPointCoverage</wcs:CoverageSubtype>
    </wcs:CoverageSummary>
    <wcs:CoverageSummary>
      <wcs:CoverageId>C0003</wcs:CoverageId />
      <wcs:CoverageSubtype>MultiCurveCoverage</wcs:CoverageSubtype>
    </wcs:CoverageSummarv>
    <wcs:CoverageSummary>
      <wcs:CoverageId>C0004</wcs:CoverageId />
      <wcs:CoverageSubtype>MultiSurfaceCoverage</wcs:CoverageSubtype>
    </wcs:CoverageSummary>
    <wcs:CoverageSummary>
      <wcs:CoverageId>C0005</wcs:CoverageId />
      <wcs:CoverageSubtype>MultiSolidCoverage</wcs:CoverageSubtype>
    </wcs:CoverageSummary>
  </wcs:Contents>
</wcs:Capabilities>
```

8.2.4 GetCapabilities exceptions

When a WCS server encounters an error while performing a *GetCapabilities* operation, it shall return an exception report message as set forth in Subclause 7.4.1 of [OGC 06-121r9].

8.3 DescribeCoverage operation

A *DescribeCoverage* request provides a list of coverage identifiers and prompts the server to return, for each identifier, a description of the corresponding coverage.

NOTE A *GetCapabilities* request allows retrieval of the identifiers of coverage objects currently offered by the WCS service. However, a client is not required to retrieve identifiers via a *GetCapabilities* request. Alternative means of retrieving these identifiers, not defined in this standard, are allowed.

Requirement 17/req/core/describeCoverage:

Every WCS server **shall** offer the *DescribeCoverage* operation.

8.3.1 DescribeCoverage request

The *DescribeCoverage* request structure is derived from RequestBase, extended with a non-empty list of coverage identifiers. This structure is shown in 7 and Table 11.

Requirement 18/req/core/describeCoverage-request-structure:

A DescribeCoverage request shall consist of a data structure as defined in 7 and Table 11.

The concrete representation of this structure depends on the protocol binding chosen.

Requirement 19/req/core/describeCoverage-valid-identifier:

Each coverage identifier in the list submitted in a *DescribeCoverage* request **shall** identify an OfferedCoverage object available on the server addressed.

8.3.2 DescribeCoverage response

The response to a successful *DescribeCoverage* request contains a list of coverage metadata, one for each coverage identifier passed in the request.

Requirement 20/req/core/describeCoverage-response-structure:

The response to a successful *DescribeCoverage* request **shall** consist of a CoverageDescriptions element as described in Figure 8, Table 12, Table 13, and Table 14.

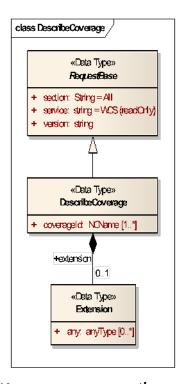


Figure 7 — WCS DescribeCoverage operation request UML class diagram

Table 11 — WCS DescribeCoverage components

Name	Definition	Data type	Multiplicity
service	Service identifier	String, fixed to "WCS"	one (mandatory)

version	WCS service version indicator	String, fixed to a pattern of three dot-separated decimal digits	one (mandatory)
extension	Any ancillary information to be sent from client to server	Extension	zero or one (optional)
coverageId	Coverage identifiers	NCName	one or more (mandatory)

Requirement 21/req/core/describeCoverage-response-list-size:

The response to a successful DescribeCoverage request with n coverage identifiers **shall** contain a CoverageDescriptions element consisting of n CoverageDescription items as specified in Figure 8 and Table 12.

NOTE For brevity, the substructures of domainSet and rangeType have been omitted in Figure 8. OGC document [OGC 09-146r1] contains their complete definitions.

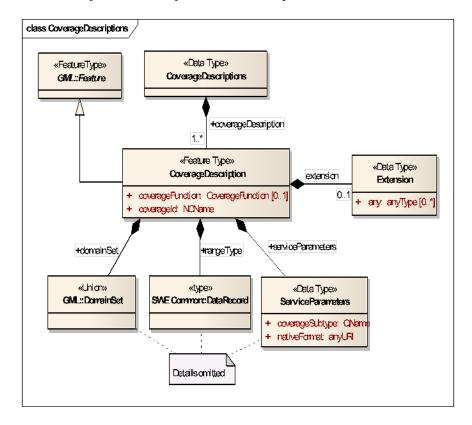


Figure 8 — WCS CoverageDescriptions UML class diagram

Table 12 lists the components of a CoverageDescriptions list, Table 13 those of a single CoverageDescription.

Table 12 — WCS CoverageDescriptions components

Name	Definition	Data type	Multiplicity
coverage-	description of a coverage	Coverage-	zero or more
Description		Description	(mandatory)

NOTE While an empty list of coverage descriptions cannot occur in the context of the *DescribeCoverage* request due to Requirement 18, this data structure is also used in different contexts by other specifications of the WCS family where zero elements can be a valid result – hence, it is defined as being able to be empty.

Table 13 — WCS CoverageDescription components

Name	Definition	Data type	Multiplicity
coverageId	Identifier of the coverage described	NCName	one (mandatory)
coverage- Function	GML 3.2.1 coverage function to describe how range values at coverage locations can be obtained	GML:: CoverageFunction	zero or one (optional)
domainSet	Domain description of this coverage	GML::DomainSet	one (mandatory)
rangeType	Range structure description of this coverage	SWE Common:: DataRecord	one (mandatory)
service- Parameters	Service-specific parameters of this coverage	Service- Parameters	one (mandatory)
extension	Application specific metadata	Extension	zero or more (optional)

Requirement 22/req/core/describeCoverage-response-contents:

The response to a successful DescribeCoverage request containing n identifiers $id_1, ..., id_n$ shall contain, for each identifier id_i passed $(1 \le i \le n)$, a wcs:coverageDescription consisting of the metadata of the coverage identified by id_i , that is: the complete wcs:CoverageOffering minus the coverage rangeSet.

Dependency: http://www.opengis.net/spec/GMLCOV/1.0/conf/gml-coverage

NOTE 1 GML [OGC 07-036] allows, among others, the domain set of a coverage to be referenced externally, using xlink:href. This feature may be useful when the coverage domain set becomes unwieldy in size, which can occur particularly with multi-point/curve/surface/ solid-coverages.

NOTE 2 While Requirement 19 does not exclude duplicate coverage identifiers the resulting description list in such a situation might not always look as naively expected. For example, a request with identifiers (1,1,2) can yield a coverage description sequence (1,2,2) which is valid.

Requirement 23 /req/core/describeCoverage-response-srsName:

If a geometric or temporal object in the domainSet of a coverageDescription specif-

ies an srsName attribute, the value of this attribute shall be identical to the srsName attribute of the boundedBy element of the containing coverageDescription.

Table 14 — WCS ServiceParameters components

Name	Definition	Data type	Multiplicity	
coverage- Subtype	Type name of the coverage on hand	QName	one (mandatory)	
coverage- Subtype- Parent	Recursive list of the coverage's supertypes	CoverageSubtype- Parent	zero or one (optional)	
native- Format	MIME type identifier of the coverage's Native Format	anyURI	one (mandatory)	
extension	Any ancillary information to be sent from client to server	Extension	zero or one (optional)	

Example The response to a valid *DescribeCoverage* request for coverage with id *C0001* might be:

```
<?xml version="1.0" encoding="UTF-8"?>
<wcs:CoverageDescriptions xmlns:xsi='http://www.w3.org/2001/XMLSchema-instance'</p>
  xmlns='http://www.opengis.net/gml/3.2'
  xmlns:gml='http://www.opengis.net/gml/3.2'
  xmlns:gmlcov='http://www.opengis.net/gmlcov/1.0'
  xmlns:swe='http://www.opengis.net/swe/2.0'
  xsi:schemaLocation='http://schemas.opengis.net/swe/2.0
    http://schemas.opengis.net/sweCommon/2.0/swe.xsd
    http://www.opengis.net/wcs/2.0 http://www.opengis.net/wcs/2.0/wcsAll.xsd'
  xmlns:wcs='http://www.opengis.net/wcs/2.0'>
  <wcs:CoverageDescription gml:id="CD0001">
    <gml:boundedBy>
       <gml:Envelope srsName="http://www.opengis.net/def/crs/EPSG/0/4326"</p>
         axisLabels="Lat Long" uomLabels="deg deg" srsDimension="2">
         <gml:lowerCorner>1 1/gml:lowerCorner>
         <gml:upperCorner>5 3/gml:upperCorner>
       </gml:Envelope>
    </gml:boundedBy>
    <wcs:CoverageId>C0001</wcs:CoverageId/>
    <domainSet>
       <Grid gml:id="gr0001 C0001" dimension="2">
         limits>
           <GridEnvelope><!-- This is a 5-by-3 matrix -->
              <low>1 1</low>
              <high>5 3</high>
           </GridEnvelope>
         </limits>
         <axisLabels>Lat Long</axisLabels>
       </Grid>
    </domainSet>
    <gmlcov:rangeType>
       <swe:DataRecord>
         <swe:field name="singleBand">
           <swe:Quantity definition="http://opengis.net/def/property/OGC/0/Radiance">
                <swe:description>Panchromatic Channel</swe:description>
                <swe:uom code="W/cm2"/>
```

```
<swe:constraint>
                  <swe:AllowedValues>
                    <swe:interval>0 255</swe:interval>
                    <swe:significantFigures>3</swe:significantFigures>
                  </swe:AllowedValues>
                </swe:constraint>
             </swe:Quantity>
         </swe:field>
       </swe:DataRecord>
    </gmlcov:rangeType>
    <wcs:ServiceParameters>
       <wcs:CoverageSubtype>GridCoverage</wcs:CoverageSubtype>
       <wcs:nativeFormat>image/tiff</wcs: nativeFormat>
    </wcs:ServiceParameters>
  </wcs:CoverageDescription>
</wcs:CoverageDescriptions>
```

8.3.3 DescribeCoverage exceptions

Requirement 24/req/core/describeCoverage-exceptions:

When a WCS server encounters an error while performing a *DescribeCoverage* operation it **shall** return an exception report message constructed in accordance with Table 15 and chosen as follows:

- if the error occurs while performing some extension functionality: an exception as specified by the respective extension;
- otherwise, if an error occurs which is described in column "meaning of exception code" in Table 15:
 - the corresponding exception as listed in Table 15;
- otherwise:

an exception as specified in Clause 8 of [OGC 06-121r9].

Dependency: [OGC 06-121r9] Clause 8 (http://www.opengis.net/doc/OWS/2.0/clause/8)

exceptionCode value	HTTP code	Meaning of exception code	locator value
NoSuchCoverage	404	One of the identifiers passed does not match with any of the coverages offered by this server	list of violating coverage identifiers
emptyCoverageId- List	404	An empty list of identifiers was passed as input argument, while at least one identifier is required	coverageId

Table 15 — Exception codes for DescribeCoverage operation

8.4 GetCoverage operation

A *GetCoverage* request prompts a WCS service to process a particular coverage selected from the service's offering and return a derived coverage. The WCS Core standard defines the *domain subsetting* operation which delivers all data from a coverage inside a specified request envelope ("bounding box"), relative to the coverage's envelope – more precisely, the intersection of the request envelope with the coverage envelope.

Requirement 25/req/core/getCoverage:

Every WCS implementation **shall** support the *GetCoverage* operation.

Domain subsetting is subdivided into *trimming* and *slicing*. A trim operation identifies a dimension and a lower and upper bound (which both must lie inside the coverage's domain) and delivers a coverage whose domain, in the dimension specified, is reduced to these new, narrower limits. The result coverage's dimension is identical to that of the input coverage.

A domain slice operation receives a dimension and a position (which must lie inside the coverage's domain) and delivers a coverage which is a slice of the offered coverage obtained at the cutting position provided. The dimension of the result coverage is reduced by one as compared to the original coverage.

Both trimming and slicing can be combined arbitrarily in a request and on as many dimensions as desired. However, per request at most one operation can be applied per dimension.

8.4.1 GetCoverage request

Requirement 26/req/core/getCoverage-request-structure:

A *GetCoverage* request **shall** consist of a structure as defined in Figure 9, Table 16, Table 17, Table 18, and Table 19.

Dependency: [OGC 06-121r9] Clause 7 (http://www.opengis.net/doc/OWS/2.0/clause/7)

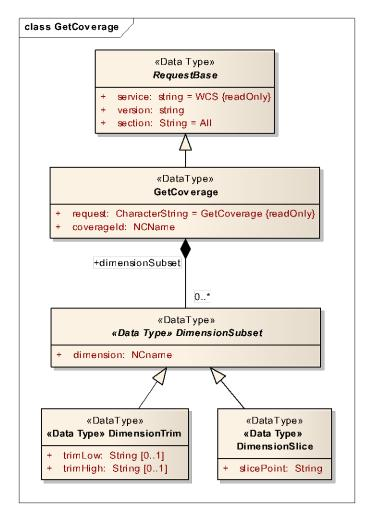


Figure 9 — WCS GetCoverage operation request UML class diagram

Table 16 — WCS GetCoverage operation request

Name	Definition	Data type	Multiplicity
service	Service identifier	String, fixed to "WCS"	one (mandatory)
version	WCS service version indi- cator	String, fixed to a pattern of three dot-separated decimal dig- its	one (mandatory)
extension	Any ancillary information to be sent from client to server	Any (this mimics the XML wcs: Extension type encapsulating XML <any> elements)</any>	zero or one (optional)
coverageId	Identifier of coverage evaluated	NCName	one (mandatory)
format	MIME type identifier of the format in which the coverage returned is encoded	anyURI	zero or one (optional)
mediaType	If present, enforces a multi- part encoding	anyURI, fixed to "multipart/related"	zero or one (optional)
dimension- Subset	Subsetting specifications, one per subsetting dimension	DimensionSubset	zero or more (optional)

Requirement 27/req/core/getCoverage-request-valid-identifier:

The coverageId parameter value in a *GetCoverage* request **shall** be equal to the identifier of one of the coverages offered by the server addressed.

The encoding format in which the coverage will be returned is specified by the combination of format and mediaType parameter. Admissible values (i.e, formats supported) are those listed in the server's Capabilities document. Default is the coverage's Native Format.

Requirement 28/req/core/getCoverage-acceptable-format:

If a *GetCoverage* request contains a format parameter then this parameter **shall** contain a MIME type identifier occurring in some was: formatSupported element of the response to a successful *GetCapabilities* request to this server.

NOTE The default format for the coverage response is the coverage's Native Format.

Requirement 29/req/core/getCoverage-acceptable-mediaType:

If a *GetCoverage* request contains a mediaType parameter then this parameter **shall** contain a MIME type identifier of fixed value "multipart/related".

The dimensionSubset structure consists of a set of subsetting specifications for the coverage's dimensions as described in Table 17.

Table 17 — WCS DimensionSubset structure

Name	Definition	Data type	Multiplicity
dimension	Name of dimension along which to subset	NCName	one (mandatory)

Subsetting in this Core is evaluated against the gml: Envelope element contained in the boundedBy element of the coverage addressed. No CRS parameter is foreseen in the Core *GetCoverage* request; subsetting coordinates are always interpreted as being relative to the CRS in which the gml: Envelope coordinates are expressed, as listed in its srsName attribute ("Native CRS" of the coverage).

NOTE A CRS is always present in a coverage as per Requirement 2.

Subsetting dimension names refer to the coverage's dimension names as listed in the gml:SRSInformationGroup of the coverage's gml:Envelope.

Requirement 30/req/core/getCoverage-request-valid-dimension:

Every dimension value in a *GetCoverage* request **shall** be equal to one of the axisLabels dimension names specified in the gml:SRSInformationGroup of the coverage's gml:Envelope, unless the server offers a WCS CRS extension which overrides this requirement.

Dependency: [OGC 07-036] Clause 10 http://www.opengis.net/doc/GML/3.2/clause/10

NOTE GML [OGC 07-036] states in schema file geometryBasic0d1d.xsd: "The attribute axisLabels is an ordered list of labels for all the axes of this CRS. The gml:axisAbbrev value should be used for these axis labels, after spaces and forbidden characters are removed."

In one single GetCoverage request, subsetting can be done at most once for every axis.

Requirement 31/req/core/getCoverage-request-no-duplicate-dimension:

A *GetCoverage* request **shall** contain at most one subsetting operation for each of the dimensions of the coverage addressed.

Depending on whether the DimensionSubset is a trim or slice operation, its corresponding subclasses are DimensionTrim and DimensionSlice, as shown in Table 18 and Table 19.

NOTE The data type is string (and not numeric) as some axis coordinate representations, like date and time, have representations beyond pure digits.

Table 18 — WCS DimensionTrim structure

Name	Definition	Data type	Multiplicity
trimLow	Lower bound of cutout along dimension	String	zero or one (optional)
trimHigh	Upper bound of cutout along dimension	String	zero or one (optional)

Requirement 32/req/core/getCoverage-request-trim-within-extent:

Let the extent of the coverage's gml: Envelope along the dimension specified in the trim

request range from L to H. Then, for the trim bounds trimLow and trimHigh the following shall hold: $L \le trimLow \le trimHigh \le H$.

Table 19 — WCS DimensionSlice structure

Name	Definition	Data type	Multiplicity
slicePoint	Slicing point along dimension	String	one (mandatory)

Requirement 33/req/core/getCoverage-request-slice-within-extent:

Let the extent of the coverage's gml: Envelope along the dimension specified in the slice request range from L to H. Then, for the slicing position, slicePoint, the following **shall** hold: $L \leq slicePoint \leq H$.

NOTE Extensions to this core may add further functionality over trimming and slicing, including further parameters which may extend such functionality. For example, a forthcoming WCS nil values extension may specify, by way of an additional parameter, that bounding boxes larger than the coverage extent are admissible.

8.4.2 GetCoverage response

8.4.2.1. General coverage response structure

The response to a successful *GetCoverage* request is a coverage as per [OGC 09-146r2]. The two subsetting operations defined in the Core, trimming and slicing, are defined for the coverage subtypes GMLCOV: GridCoverage, GMLCOV: RectifiedGridCoverage, GMLCOV: ReferenceableGridCoverage, and GMLCOV: MultiPointCoverage; WCS extensions may establish trimming and slicing semantics for further coverage subtypes.

NOTE This WCS Core and [OGC 09-146r1] refer to the DataBlock choice in the gmlcov: rangeSet component in the response to a successful *GetCoverage* request. This GML encoding is solely used for the purpose of defining the response semantics. It does not exclude that a server delivers a result coverage in some other format (defined by a WCS format extension, see Clause 9), and it does not even mandate that a server supports this concrete GML encoding. However, it is required that result coverages, regardless of what the encoding chosen is, have a contents which is consistent with the above specification.

Requirement 34/req/core/getCoverage-response-structure:

The contents of the response to a successful *GetCoverage* request **shall** be a concrete subtype of AbstractCoverage.

Dependency: http://www.opengis.net/spec/GMLCOV/1.0/conf/gml-coverage

Further, the response is expected to be a data structure whose type is the same subtype of gmlcov: AbstractCoverage as the requested coverage has, unless the server offers a WCS extension which overrides this requirement.

NOTE As the latter cannot be tested it is not phrased as a formal requirement.

Requirement 35/req/core/getCoverage-response-encoding:

The contents of the response to a successful *GetCoverage* request **shall** be encoded as specified by the request format parameter, if this parameter is present, and in the coverage's Native Format if this parameter is not present.

Requirement 36/req/core/getCoverage-format-extension:

The contents of the response to a successful *GetCoverage* request **shall** be encoded as specified in GMLCOV [OGC 09-146r2] conformance class *multipart* where the range set is encoded as specified by the format parameter or, in its absence, the coverage's Native Format.

Dependency: http://www.opengis.net/spec/GMLCOV/1.0/conf/multipart

8.4.2.2. Complete coverage retrieval

In this Subclause, retrieval of a complete coverage is described. This is the case whenever neither trimming nor slicing is specified in the corresponding *GetCoverage* request.

Requirement 37/req/core/getCoverage-response-contents:

The response to a successful *GetCoverage* request with coverage identifier *id* **shall** consist of the coverage component of the OfferedCoverage identified by that *id*, unless the server supports a WCS extension which overrides this requirement.

NOTE This states that a complete coverage retrieval returns the coverage identified. One deviation from this is specified by the WCS extension handling range subsetting; it changes this Requirement in a way that, for each coverage cell, also part of its range values can be retrieved.

Example Assume an unrectified, unreferenced grid coverage with two dimensions *Lat* and *Long*, extent [1:3,1:5], and a single integer-valued field, *singleBand*. The response to a *GetCoverage* request selecting this whole coverage could be like this:

```
<?xml version="1.0" encoding="UTF-8"?>
<gmlcov:GridCoverage xmlns:xsi='http://www.w3.org/2001/XMLSchema-instance'</p>
  xmlns:gml='http://www.opengis.net/gml/3.2'
  xmlns='http://www.opengis.net/gml/3.2'
  xmlns:swe='http://www.opengis.net/swe/2.0'
  xmlns:gmlcov='http://www.opengis.net/gmlcov/1.0'
  xsi:schemaLocation='http://www.opengis.net/swe/2.0
    http://schemas.opengis.net/sweCommon/2.0/swe.xsd
    http://www.opengis.net/gmlcov/1.0 http://schemas.opengis.net/gmlcov/1.0/gmlcovAll.xsd'
  gml:id="C0001">
  <gml:boundedBy>
    <gml:Envelope srsName="http://www.opengis.net/def/crs/EPSG/0/4326"</pre>
       axisLabels="Lat Long" uomLabels="deg deg" srsDimension="2">
       <gml:lowerCorner>1 1/gml:lowerCorner>
       <gml:upperCorner>5 3/gml:upperCorner>
    </gml:Envelope>
  </gml:boundedBy>
  <domainSet>
    <Grid gml:id="gr0001 C0001" dimension="2">
      limits>
         <GridEnvelope>
           <low>1 1</low>
           <high>5 3</high>
         </GridEnvelope>
       <axisLabels>Lat Long</axisLabels>
    </Grid>
  </domainSet>
  <gml:rangeSet>
    <DataBlock>
       <rangeParameters/>
       <tupleList>
```

```
1 2 3 4 5
         6 7 8 9 10
         11 12 13 14 15
      </tupleList>
    </DataBlock>
  </gml:rangeSet>
  <gmlcov:rangeType>
    <swe:DataRecord>
    <swe:field name="singleBand">
      <swe:Quantity definition="http://opengis.net/def/property/OGC/0/Radiance">
           <swe:description>Panchromatic Channel</swe:description>
           <swe:uom code="W/cm2"/>
           <swe:constraint>
             <swe:AllowedValues>
               <swe:interval>0 255</swe:interval>
                <swe:significantFigures>3</swe:significantFigures>
             </swe:AllowedValues>
           </swe:constraint>
        </swe:Quantity>
    </swe:field>
    <swe:DataRecord>
  </gmlcov:rangeType>
</gmlcov:GridCoverage>
```

8.4.2.3. Single Dimension Trimming

In this Subclause, the *GetCoverage* response is defined for the case that one trimming is included in the request and no slicing.

For trimming a coverage in a particular dimension, the corresponding dimension name is indicated as well as the lower and upper bound of the resulting coverage. Both lower and upper bound are optional. A lower bound omitted shall be substituted in the server by the coverage's lower bound in the dimension on hand, an upper bound omitted shall be substituted in the server by the coverage's upper bound. The result coverage shall contain only those range values of the original coverage which lie within the effective lower and upper bound, obtained as described.

Let

id be the coverage identifier specified in the GetCoverage request;
dname be the dimension name specified in the trim request parameter;
tLow and tHigh be the trimLow and trimHigh parameter, resp., in the request, if
provided

where

the coverage addressed is of type gmlcov: GridCoverage, gmlcov: Rectified-GridCoverage, gmlcov: ReferenceableGridCoverage, or gmlcov: Multi-PointCoverage.

Let further

c be the OfferedCoverage of the server addressed;

low = tLow if specified in the request, otherwise low is set to the coverage's lower bound in dimension dname;

high = tHigh if specified in the request, otherwise high is set to the coverage's upper bound in dimension dname;

B be an envelope equal to the domain of c, except that in dimension dname the extent is given by the closed interval [low, high];

Then, the following requirement holds:

Requirement 38/req/core/getCoverage-response-trimming:

The response to a successful GetCoverage request on coverage identifier id of admissible type containing no slicing and exactly one trimming operation with dimension name dname, lower bound parameter evaluating to low, and upper bound parameter evaluating to high shall be a coverage identical to c, but containing all points of c with location inside B, and no other points.

NOTE This requirement does not specify the actual extent of the coverage returned. Possible options include: the minimal bounding box of the coverage returned, or the request bounding box. Servers are strongly encouraged to deliver the minimal bounding box.

8.4.2.4. Single Dimension Slicing

In this Subclause, the *GetCoverage* response is defined for the case that slicing in one dimension is included in the request and no trimming.

Let

id be the coverage identifier specified in the GetCoverage request;
dname be the dimension name specified in the slice request parameter;
s be the slicePoint request parameter

where

the coverage addressed is of type gmlcov: GridCoverage, gmlcov: Rectified-GridCoverage, gmlcov: ReferenceableGridCoverage, or gmlcov: Multi-PointCoverage.

Let further

- c be the OfferedCoverage of the server addressed;
- B be an envelope equal to the domain of c, except that in dimension dname the extent is given by the closed interval [s, s].

Then, the following requirement holds:

Requirement 39/req/core/getCoverage-response-slicing:

The response to a successful GetCoverage request on coverage identifier id of admissible type containing no trimming and exactly one slicing operation with dimension name dname, and slice point s shall be a coverage identical to c, but containing exactly those cells from c

which lie within B, with dimension dname removed from both the coverage's domain set and all of the coverage's cell coordinate positions, with the number of dimensions of the result coverage set to the number of dimensions of c minus 1.

NOTE In this WCS Core, no further details are required on the CRS of the result coverage; that is left to a CRS extension. The only (implicit) requirement is that the result be a complete, consistent coverage in the sense of GML and [OGC 09-146r1], which induces a CRS definition consistent with the domain of the result coverage.

8.4.2.5. Multiple and Mixed Subsetting

A *GetCoverage* request may contain several subsetting operations; trimming and slicing operations may be combined in a single request in any sequence.

Requirement 40/req/core/getCoverage-response-multiple-subsetting:

The response to a *GetCoverage* request containing multiple dimensionSubset elements **shall** be identical to applying the evaluation steps in Subclauses 8.4.2.3 and 8.4.2.4 to the coverage addressed in any sequence.

8.4.3 GetCoverage exceptions

Requirement 41/req/core/getCoverage-exceptions:

When a WCS server encounters an error while performing a *GetCoverage* operation it **shall** return an exception report message constructed in accordance with Table 20 and chosen as follows:

- if the error occurs while performing some extension functionality: an exception as specified by the respective extension;
- otherwise, if an error occurs which is described in column "meaning of exception code" in Table 20:
 - the corresponding exception as listed in Table 20:
- otherwise:
 - an exception as specified in Clause 8 of [OGC 06-121r9].

Dependency: [OGC 06-121r9] Clause 8 (http://www.opengis.net/doc/OWS/2.0/clause/8)

Table 20 — Exception codes for GetCoverage operation

exceptionCode value	HTTP code	Meaning of exception code	locator value
NoSuchCoverage	404	The identifier passed does not match with any of the coverages offered by this server	list of violating coverage identifiers
InvalidAxisLabel	404	The dimension subsetting operation specified an axis label that does not exist in the Envelope or has been used more than once in the <i>GetCoverage</i> request	List of violating dimension names
InvalidSubsetting	404	Operation request contains an invalid subsetting value; either a trim or slice parameter value is outside the extent of the coverage or, in a trim operation, a lower bound is above the upper bound	Name of parameter with invalid value

8.5 Information Coherence

Coverages are uniquely identified within a service through their coverageId identifier – in other words, the information which a service delivers with respect to a given coverage identifier through any of the request types specified in this document shall depend only on the value of this identifier. The identifier's property of being the link between the request types has been established in requirements Requirement 19 and Requirement 27.

Additionally, addressing a coverage by its identifier through different WCS Core request types shall deliver the same information with respect to the common parts.

Requirement 42/req/core/information-coherence:

For every coverage identifier returned in a *GetCapabilities* response, *DescribeCoverage* and *GetCoverage* requests on such an identifier **shall** always deliver information about the same OfferedCoverage object.

NOTE 1 The above implicitly defines that identifiers shall not be reused when inserting new coverages into a coverage offering. Not reusing identifiers, however, cannot be verified and, hence, cannot be a formal requirement,

NOTE 2 The above holds as long as the service offering is unchanged. The service offering can be updated at any time, though, through successful WCS-T requests, updates by the service operator, for example.

Identifiers of coverages offered by a WCS server **shall** be immutable over the lifetime of the coverage identified, and not be reused for any other coverage offered by this service in future.

NOTE As this requirement cannot be stated formally for conformance testing based on the WCS request types only, it is not expressed as a requirement.

9 Extensions

9.1 Overview

The specification contained in this WCS Core is not sufficient for a fully functioning WCS implementation. In this Clause, those additional standards are listed which, together with the this Core, constitute the specification of a minimal WCS-conformant implementation. These additional specifications are contained in the conformance classes of WCS extension standards.

A client can verify support of a particular conformance class in a server by evaluating its presence in the URIs delivered in the Profile elements of the *GetCapabilities* response (see Subclause 8.2.2).

NOTE OGC Profile and Application Profile standards establish domain-targeted specializations of interface standards. As such, they typically require support of particular selected extension standards by a conforming implementation.

In this Clause 9, extensions are listed which WCS implementations are required to support.

9.2 Protocol binding

For communication between client and server, at least one protocol extension is required to be implemented by both.

Requirement 43/req/core/protocol-extension:

For the transmission of all operation requests and responses, WCS implementations **shall** support at least one WCS protocol extension, that is: an extension whose URI starts with http://www.opengis.net/spec/WCS protocol-binding

Example The GET/KVP protocol encoding version 1.0 for WCS Core 2.0 is defined by URI http://www.opengis.net/spec/WCS protocol-binding get-kvp/1.0

NOTE —As there is no canonical practice among and within communities dealing with coverages to use one particular protocol none of the protocols specified in WCS extensions is mandatory. In practice, this may lead to a lack of interoperability between client and server implementations. In future user communities might agree eventually to make on particular protocol binding mandatory.

9.3 Coverage encoding formats

For the transfer of coverage-valued results from server to client, at least one coverage format encoding extension is required to be implemented by both. This is regulated by the GML Application Schema for Coverages [OGC 09-146r1] which specifies conformance classes for coverage encoding.

NOTE Consequently, no requirement is stated here. For the handling of coverage encodings in WCS, see in particular Subclause 6.4.

Bibliography

- [1] OGC 07-067r5, Web Coverage Service Implementation Standard, version 1.1.2
- [2] OGC 07-068r4, Web Coverage Service (WCS) Transaction operation extension, version 1.1.4
- [3] OGC 08-059r3, Web Coverage Service (WCS) Processing extension, version 1.0.0
- [4] OGC 04-094, Web Feature Service (WFS) Implementation Specification, version 1.1.0
- [5] OGC 06-042, Web Map Service (WMS) Implementation Specification, version 1.3.0
- [6] OGC 09-153, WCS 2.0 Overview: Core and Extensions, version 1.0.0
- [7] OGC 07-036, Geography Markup Language (GML) Encoding Standard, version 3.2.1
- [8] OGC 07-011, Abstract Specification Topic 6: The Coverage Type and its Subtypes, version 7.0 (identical to ISO 19123:2005)

Annex A (normative)

Abstract test suite

A WCS implementation must satisfy the following system characteristics to be conformant with this specification.

A.1 Conformance Test Class: core

The OGC URI identifier of this conformance class is: http://www.opengis.net/spec/WCS/2.0/conf/core.

Tests identifiers below are relative to http://www.opengis.net/spec/WCS/2.0/.

A.1.1 Coverage structure contains Envelope

Test id: /conf/core/structure-with-boundedBy

Test Purpose: Requirement /req/core/structure-boundedBy:

The coverage element of every ${\tt OfferedCoverage}$ shall contain a

valid gml:boundedBy element.

Test method: For all coverages offered by the server under test, retrieve coverage infor-

mation via either *DescribeCoverage* or *GetCoverage* operations. Verify that the response contains a gml:boundedBy. Test passes if all individual

tests pass.

A.1.2 Coverage structure contains srsName

Test id: /conf/core/structure-with-srsName

Test Purpose: Requirement /req/core/structure-with-srsName:

The srsName attribute in the gml: Envelope element of the

gml:boundedBy element of the coverage element of an Offered-

Coverage shall not be empty.

Test method: For all coverages offered by the server under test, retrieve gml:domain-

Set information through either *DescribeCoverage* or *GetCoverage* requests. Verify that the srsName attribute in the gml:Envelope element refers to a valid CRS definition. Test passes if all individual tests pass.

A.1.3 Coverage structure contains axisLabels

Test id: /conf/core/structure-with-axisLabels

Test Purpose: Requirement /reg/core/structure-with-axisLabels:

The axisLabels attribute in the gml: Envelope element of the gml:boundedBy element of the coverage element of an Offered-

Coverage shall not be empty.

Dependency: http://www.opengis.net/spec/GMLCOV/1.0/conf/gmlcoverage

23,013

Test method:

For all coverages offered by the server under test, retrieve gml: Envolope information through either *Describe Coverage* or *Get Coverage* requests. Verify that the srsName attribute refers to a valid CRS definition. Test passes if all individual tests pass.

A.1.4 Coverage element name dictionary

Test id: /conf/core/coverageSubtype-content

Test Purpose: Requirement Error! Reference source not found.

Test method: Send a *GetCapabilities* request to the server under test.

For each coverage identifier delivered:

• If GML is supported by the server as a coverage encoding format:

- Send a *GetCoverage* request (with or without subsetting) indicating output format GML.
- O Verify that the coverage type returned is equal to the coverage's coverageSubtype text value forming the direct child of the CoverageSummary element of the respective coverage summary in the GetCapabilities response.
- Otherwise, if a coverage encoding format is supported by the server which allows to extract the coverage type:
 - Send a *GetCoverage* request (with or without subsetting) indicating said output format.
 - O Verify that the coverage type returned is equal to the coverage's coverageSubtype text value forming the direct child of the CoverageSummary element of the respective coverage as delivered through GetCapabilities.
- Otherwise:
 - o Do nothing (property cannot be tested).

Overall test passes if all individual tests pass.

A.1.5 Coverage element name lookup

Test id: /conf/core/coverageSubtype-reference

Test Purpose: Requirement /req/core/coverageSubtype-reference:

The content model definition of the coverage type referenced in the coverage Subtype in the ServiceParameters of an Offered-Coverage shall either be normatively referenced by this WCS Core or by

a WCS extension requirements class supported by the server.

Test method: Send a *GetCapabilities* request to the server under test.

For each coverageSubtype reported check that one of the following holds:

- Its value is equal to one of the (non-abstract) coverage types defined in the GML Application Schema for Coverages [OGC 09-146r1].
- Its value is equal to a coverage type defined in a WCS extension, the associated conformance class for which has been included in the ows: Profiles of the server's *GetCapabilities* response.

Overall test passes if all individual tests pass.

A.1.6 ServiceMetadata structure

Test id: /conf/core/serviceMetadata-structure

Test Purpose: Requirement /req/core/serviceMetadata-structure:

The ServiceMetadata structure shall adhere to Figure 2 and Table 6.

Test method: Send a valid *GetCapabilities* request to the service under test. Verify that

the result contains an XML subtree of type ServiceMetadata.

A.1.7 GetCapabilities: Profile lists valid external conformance classes

Test id: /conf/core/conformance-class-in-profile

Test Purpose: Requirement /req/core/conformance-class-in-profile:

Each element in the Profile list of the ServiceIdentification shall be the identifier of an OGC Interface Standard conformance class.

Test method: Send a valid *GetCapabilities* request to the service under test; for each

ows: Profile element listed in the response, check that the corresponding conformance class exists and, if so, perform its conformance tests in completeness. Test passes if all conformance classes listed exist and each

check succeeds completely.

A.1.8 GetCapabilities response contents: OperationsMetadata

Test id: /conf/core/operationsMetadata

Test Purpose: Requirement /req/core/operationsMetadata:

The OperationsMetadata component shall contain three Operation

instances with case-sensitive name values "GetCapabilities", "De-

scribeCoverage", and "GetCoverage", respectively.

Test method: Send a *GetCapabilities* request to the service under test; for each operation

listed in the OperationsMetadata part of the response (if this part is present), send a valid request. Check that these requests do not result in

exceptions. Test passes if all checks are successful.

A.1.9 Formats supported

Test id: /conf/core/formats-supported

Test Purpose: Requirement /req/core/formats-supported:

Each wcs: formatSupported elements shall hold one MIME type iden-

tifier.

Test method: Send a *GetCapabilities* request to the service under test. For each

wcs: formatSupported element contained in the response, check that it

contains exactly one MIME type identifier.

Overall test passes if all individual tests pass.

A.1.10 Request base

Test id: /conf/core/requestbase

Test Purpose: Requirement /req/core/requestbase:

All WCS requests, except GetCapabilities, shall use a data structure which

is a subtype of RequestBase.

Test method: For each request type, send valid requests to server under test. Verify that

all parameters defined in RequestBase are mandatory.

Overall test passes if all individual tests pass.

A.1.11 Service name

Test id: /conf/core/service-name

Test Purpose: Requirement NOTE This applies not only to the request types in the Core, but to

any request type supported by the service on hand.

/req/core/service-name:

For all WCS request types, the request service parameter shall have a fixed value of "WCS".

Test method: For each request type, send valid requests to server under test. Modulate request parameter:

- Parameter value equal to what is required. Verify that request succeeds.
- Parameter value not equal to what is required. Verify that request fails.

Overall test passes if all individual tests deliver the result expected.

A.1.12 Version number

Test id: /conf/core/version-number

Test Purpose: Requirement /req/core/version-number:

For all WCS request types, the request version parameter shall have a fixed

value of "2.0.1".

Test method: For each request type, send valid requests to server under test. Modulate version parameter:

- Set parameter value to what is required. Verify that request succeeds.
- Set parameter value to a different value. Verify that request fails.

Overall test passes if all individual tests deliver the result expected.

A.1.13 Correct GetCapabilities request structure

Test id: /conf/core/getCapabilities

Test Purpose: Requirement /req/core/getCapabilities:

A GetCapabilities request shall consist of a GetCapabilities structure

as defined in Figure 4 and Table 8.

Test method: Send GetCapabilities requests with valid and invalid request structure. Pass

test if appropriate valid results or exceptions, resp., are delivered.

A.1.14 Correct GetCapabilities response structure

Test id: /conf/core/wcsServiceMetadata-structure

Requirement /req/core/wcsServiceMetadata-structure: **Test Purpose:**

The response to a successful GetCapabilities request shall consist of a

Capabilities structure as defined in Figure 5, Table 9, Figure 6, and Table 10.

Test method: Send a valid *GetCapabilities* request to the server under test, check the re-

sult consists of an XML document of type Capabilities and the appro-

priate components, as defined in the places referenced.

A.1.15 *GetCapabilities* response contents: service metadata

Test id: /conf/core/wcsServiceMetadata-contents

Test Purpose: Requirement /req/core/wcsServiceMetadata-contents:

If present in the response to a successful *GetCapabilities* request, the Contents section components, where present, **shall** be populated using

the semantics specified by OWS Common [OGC 06-121r9].

Dependency: [OGC 06-121r9] Clause 7

(http://www.opengis.net/doc/OWS/2.0/clause/7)

Test method: Send a valid *GetCapabilities* request to the server under test, check the re-

sult consists of an XML document of type wcs: ContentsType.

A.1.16 *GetCapabilities* response contents: Coverage summary

Test id: /conf/core/coverageSummary

Test Purpose: Requirement /req/core/coverageSummary:

In the response to a successful *GetCapabilities* request containing a CoverageSummary section, each coverage identifier listed shall refer to a

coverage offered by the server.

Test method: Send a *GetCapabilities* request to the service under test. If a wcs: Cover-

ageSummary section is contained in the response then send, for each coverage identifier listed, a valid *DescribeCoverage* request. Check that none

of these requests results in an exception.

Test passes if all checks are successful.

A.1.17 DescribeCoverage supported

Test id: /conf/core/describeCoverage

Test Purpose: Requirement /req/core/describeCoverage:

Every WCS server **shall** offer the *DescribeCoverage* operation.

Test method: Send a valid *DescribeCoverage* request and check that the result is not an

exception.

A.1.18 Correct *DescribeCoverage* request structure

Test id: describeCoverage-request-structure

Test Purpose: Requirement /req/core/describeCoverage-request-structure:

A DescribeCoverage request shall consist of a data structure as defined in 7

and Table 11.

Test method: Send *DescribeCoverage* requests with valid and invalid request structure.

Pass test if appropriate valid results or exceptions, resp., are delivered.

A.1.19 Valid coverage identifiers in *DescribeCoverage* request

Test id: /conf/core/describeCoverage-valid-identifier

Test Purpose: Requirement /req/core/describeCoverage-valid-identifier:

Each coverage identifier in the list submitted in a *DescribeCoverage* request **shall** identify an OfferedCoverage object available on the server ad-

dressed.

Test method: Send *DescribeCoverage* requests with more than one id to server under test

where

All coverages exist

At least one exists, and at least one does not exist

None of the coverages exist.

Pass test if appropriate valid results or exceptions, resp., are delivered.

A.1.20 Correct *DescribeCoverage* response structure

Test id: /conf/core/describeCoverage-response-structure

Test Purpose: Requirement /req/core/describeCoverage-response-structure:

The response to a successful *DescribeCoverage* request **shall** consist of a CoverageDescriptions element as described in Figure 8, Table 12,

Table 13, and Table 14.

Test method: For all coverages offered by the server under test, send a *DescribeCoverage*

request to server under test, check the result consists of an XML document of type CoverageDescriptions as described in the references stated

by the requirement. Test passes if all individual tests pass.

A.1.21 DescribeCoverage returns information on all coverages requested

Test id: /conf/core/describeCoverage-response-list-size

Test Purpose: Requirement /req/core/describeCoverage-response-list-size:

The response to a successful DescribeCoverage request with n coverage identifiers shall contain a CoverageDescriptions element consisting of n CoverageDescription items as specified in Figure 8 and Table

12.

Test method: Obtain the list of coverage identifiers by sending a valid *GetCapabilities*

request to the server under test. Send *DescribeCoverage* requests with a (non-empty) subset of the list and with the complete identifier list. Check

that the response list matches the request list in size.

A.1.22 Correct *DescribeCoverage* response contents

Test id: /conf/core/describeCoverage-response-contents

Test Purpose: Requirement

/req/core/describeCoverage-response-contents:

The response to a successful *DescribeCoverage* request containing n identifiers $id_1, ..., id_n$ shall contain, for each identifier id_i passed $(1 \le i \le n)$, a wcs:coverageDescription consisting of the metadata of the coverage identified by id_i , that is: the complete wcs:CoverageOffering

minus the coverage rangeSet.

Dependency: http://www.opengis.net/spec/GMLCOV/1.0/conf/gml-

coverage

Test method: Obtain the list of coverage identifiers by sending a valid *GetCapabilities*

request to the server under test. Send *DescribeCoverage* requests with a (non-empty) subset of the list and with the complete identifier list. Check responses whether they fulfill the requirement for each coverage description

returned.

A.1.23 DescribeCoverage srsName value

Test id: /conf/core/describeCoverage-response-srsName

Test Purpose: Requirement /req/core/describeCoverage-response-srsName:

If a geometric or temporal object in the domainSet of a coverage— Description specifies an srsName attribute, the value of this attribute shall be identical to the srsName attribute of the boundedBy element of

the containing coverageDescription.

Test method: Send *DescribeCoverage* requests containing an identifier of a coverage on

the server under test which contains an srsName attribute value in its coverageDescription. Check that, in the response, both srsName values addressed in the requirement are equal. Pass test if check succeeds.

A.1.24 DescribeCoverage exceptions

Test id: /conf/core/describeCoverage-exceptions

Test Purpose: Requirement /req/core/describeCoverage-exceptions:

When a WCS server encounters an error while performing a *Describe-Coverage* operation it **shall** return an exception report message constructed in accordance with Table 15 and chosen as follows:

- if the error occurs while performing some extension functionality: an exception as specified by the respective extension;

- otherwise, if an error occurs which is described in column "meaning of exception

code" in Table 15:

the corresponding exception as listed in Table 15;

- otherwise:

an exception as specified in Clause 8 of [OGC 06-121r9].

Dependency: [OGC 06-121r9] Clause 8

(http://www.opengis.net/doc/OWS/2.0/clause/8)

Test method: For each exception referenced in the requirement: Send an erroneous *De*-

scribeCoverage request to the server under test provoking this exception, as per its definition. Check for proper exception reporting. Pass test if all

checks succeed.

A.1.25 GetCoverage supported

Test id: /conf/core/getCoverage

Test Purpose: Requirement /req/core/getCoverage:

Every WCS implementation **shall** support the *GetCoverage* operation.

Test method: Send a valid *GetCoverage* request to the server under test and check that the

response is not an exception.

A.1.26 *GetCoverage* request structure

Test id: /conf/core/getCoverage-request-structure

Test Purpose: Requirement /req/core/getCoverage-request-structure:

A GetCoverage request shall consist of a structure as defined in Figure 9,

Table 16, Table 17, Table 18, and Table 19. **Dependency:** [OGC 06-121r9] Clause 7

(http://www.opengis.net/doc/OWS/2.0/clause/7)

Test method: Send a valid *GetCoverage* request to server under test which conforms to

the references in the requirement. Check that the response is not an excep-

tion.

A.1.27 *GetCoverage* request addresses existing coverage

Test id: /conf/core/getCoverage-request-valid-identifier

Test Purpose: Requirement /req/core/getCoverage-request-valid-identifier:

The coverageId parameter value in a *GetCoverage* request **shall** be equal to the identifier of one of the coverages offered by the server ad-

dressed.

Test method: Send valid *GetCoverage* requests to server under test addressing existing

and non-existing coverages, resp. Check if appropriate results or exceptions,

resp., are delivered.

A.1.28 GetCoverage: acceptable format

Test id: /conf/core/getCoverage-acceptable-format

Test Purpose: Requirement /req/core/getCoverage-acceptable-format:

If a GetCoverage request contains a format parameter then this parameter

shall contain a MIME type identifier occurring in some

wcs: formatSupported element of the response to a successful

GetCapabilities request to this server.

Test method: Send *GetCapabilities* request to server under test, remember Capabilities

document returned. Send GetCoverage requests containing valid coverage

identifiers to server under test. Vary the format parameter:

• Send request with a format parameter value containing one of the MIME type identifiers reported in the Capabilities document. Request must be valid in the sense that the format requested can encode the coverage addressed. Verify that request succeeds.

• Send request with a format parameter value not occurring in the in

the Capabilities document. Verify that request fails.

Pass test if all checks succeed.

A.1.29 *GetCoverage*: acceptable mediaType

Test id: /conf/core/getCoverage-acceptable-mediaType

Test Purpose: Requirement /req/core/getCoverage-acceptable-mediaType:

If a *GetCoverage* request contains a mediaType parameter then this parameter **shall** contain a MIME type identifier of fixed value "multi-

part/related".

Test method: Send a *GetCoverage* request containing a media Type parameter. Vary this

parameter value:

- Send request with a mediaType parameter value as required. Verify that request succeeds.
- Send request with an illegal mediaType parameter. Verify that request fails.

Pass test if all checks succeed.

A.1.30 GetCoverage request parameter dimension

Test id: /conf/core/getCoverage-request-valid-dimension

Test Purpose: Requirement /req/core/getCoverage-request-valid-dimension:

Every dimension value in a *GetCoverage* request **shall** be equal to one of the axisLabels dimension names specified in the gml:SRSInformationGroup of the coverage's gml:Envelope, unless the server offers a WCS CRS extension which overrides this requi-

rement.

Test method:

• If a CRS extension is implemented by the server under test which overrides this requirement:

Do nothing.

Otherwise:

Send otherwise valid *GetCoverage* requests with all dimension values appearing in the axisLabel of the coverage addressed, with some of the dimension values appearing there, and with none of the dimension names provided appearing there. Verify that coverage response is returned if an only if dimension occurring in the axisLabel attribute are used, and an exception is reported otherwise.

A.1.31 No duplicate dimension subsetting in *GetCoverage*

Test id: /conf/core/getCoverage-request-no-duplicate-dimension

Test Purpose: Requirement /req/core/getCoverage-request-no-duplicate-dimension:

A GetCoverage request **shall** contain at most one subsetting operation for

each of the dimensions of the coverage addressed.

Test method: Send otherwise valid *GetCoverage* requests to server under test which con-

tain duplicate, and send requests which contain no duplicate dimension names. Do so for requests with single, multiple, and mixed subsetting. Verify that, whenever at least one duplicate dimension occurs, an exception is

returned and a normal response otherwise.

A.1.32 *GetCoverage* trimming within coverage limits

Test id: /conf/core/getCoverage-request-trim-within-extent

Test Purpose: Requirement /req/core/getCoverage-request-trim-within-extent:

Let the extent of the coverage's gml: Envelope along the dimension specified in the trim request range from L to H. Then, for the trim bounds trimLow and trimHigh the following shall hold: $L \leq trimLow = t$

 $trimHigh \leq H$.

Test method: Send otherwise valid *GetCoverage* requests with matching and with violat-

ing trimming positions to server under test. Check if appropriate results are returned if and only if the requirement is fulfilled, and an exception other-

wise. Pass test if all checks succeed.

A.1.33 *GetCoverage* slicing within coverage limits

Test id: /conf/core/getCoverage-request-slice-within-extent

Test Purpose: Requirement /req/core/getCoverage-request-slice-within-extent:

Let the extent of the coverage's gml: Envelope along the dimension specified in the slice request range from L to H. Then, for the slicing position, slicePoint, the following **shall** hold: $L \leq slicePoint \leq H$.

Test method: Send otherwise valid *GetCoverage* requests with matching and with violat-

ing slicing positions to server under test. Check if appropriate results are returned if and only if the requirement is fulfilled, and an exception other-

wise. Pass test if all checks succeed.

A.1.34 *GetCoverage* response structure

Test id: /conf/core/getCoverage-response-structure

Test Purpose: Requirement /reg/core/getCoverage-response-structure:

The contents of the response to a successful GetCoverage request shall be a

concrete subtype of AbstractCoverage.

Test method: For each coverage offered by the server on hand, send a valid *GetCoverage*

request to server under test. Check that the result validates against

gmlcov: AbstractCoverage. Test passes if all individual tests pass.

A.1.35 Correct coverage representation in *GetCoverage* result

Test id: /conf/core/getCoverage-response-encoding

Test Purpose: Requirement /req/core/getCoverage-response-encoding:

The contents of the response to a successful *GetCoverage* request **shall** be encoded as specified by the request format parameter, if this parameter is

present, and in the coverage's Native Format if this parameter is not present.

Test method:

For each coverage encoding format (i.e., format encoding extension) supported by the server under test: Send a valid *GetCoverage* request to retrieve a coverage in this format. Check that the result is a valid instance of the format indicated. Do so for both complete and subsetted coverages.

Pass test if all checks succeed.

A.1.36 Correct multipart coverage encoding in *GetCoverage* result

Test id: /conf/core/getCoverage-format-extension

Test Purpose: Requirement /req/core/getCoverage-format-extension:

The contents of the response to a successful *GetCoverage* request **shall** be encoded as specified in GMLCOV [OGC 09-146r2] conformance class *multipart* where the range set is encoded as specified by the format parameter or, in its absence, the coverage's Native Format.

Dependency: http://www.opengis.net/spec/GMLCOV/1.0/conf/multipart

Test method: Send GetCoverage request to the service under test requesting a multipart response. Vary this request:

- Provide a format parameter with a format supported by the service and in which the coverage requested can be represented. Check that the result conforms with the GMLCOV multipart conformance class.
- Leave out the format parameter. Check that the result conforms with the GMLCOV multipart conformance class.

Test passes if all checks succeed.

A.1.37 Correct coverage contents in *GetCoverage* result

Test id: /conf/core/getCoverage-response-contents

Test Purpose: Requirement /req/core/getCoverage-response-contents:

The response to a successful GetCoverage request with coverage identifier

id shall consist of the coverage component of the

OfferedCoverage identified by that id, unless the server supports a

WCS extension which overrides this requirement.

Test method: For all coverage types supported for all coverage types supported and for all

coverage encoding formats (i.e., format encoding extension) supported by

the server under test:

- Perform two GetCoverage requests on the same coverage where the request envelopes contain a non-empty overlap. If the coverage type supports subsetting then include trim and slice operations in the coverage requests, otherwise retrieve the complete coverage twice.
- For all locations present in both coverage responses (i.e., for all locations in the overlap region) check that corresponding locations in both response coverages have identical values.

Pass test if all comparisons reveal equality.

A.1.38 *GetCoverage* trimming operation

Test id: /conf/core/getCoverage-response-trimming

Test Purpose: Requirement /req/core/getCoverage-response-trimming:

The response to a successful GetCoverage request on coverage identifier id of admissible type containing no slicing and exactly one trimming operation with dimension name dname, lower bound parameter evaluating to low, and upper bound parameter evaluating to high shall be a coverage identical to c, but containing all points of c with location inside b, and no other points.

Test method:

Send valid *GetCoverage* requests to the server under test with a single trimming as the only subsetting operation. Check correctness of the coverage response returned. Do so for all dimensions supported by the server and for subsetting dimensions at any position in the list of dimensions.

Pass test if all checks succeed.

A.1.39 *GetCoverage* slicing operation

Test id: /conf/core/getCoverage-response-slicing

Test Purpose: Requirement /req/core/getCoverage-response-slicing:

The response to a successful GetCoverage request on coverage identifier id of admissible type containing no trimming and exactly one slicing operation with dimension name dname, and slice point s **shall** be a coverage identical to c, but containing exactly those cells from c which lie within b, with dimension dname removed from both the coverage's domain set and all of the coverage's cell coordinate positions, with the number of dimensions of the result coverage set to the number of dimensions of c

Test method:

Send valid *GetCoverage* requests to the server under test with a single slicing as the only subsetting operation. Check correctness of the coverage response returned. Do so up to the maximum number of dimensions supported by the server and for subsetting dimensions at any position in the list of

dimensions. Pass test if all checks succeed.

A.1.40 Dimension subsetting sequence invariance in *GetCoverage*

Test id: /conf/core/getCoverage-response-multiple-subsetting

Test Purpose: Requirement /req/core/getCoverage-response-multiple-subsetting:

The response to a *GetCoverage* request containing multiple dimension—Subset elements **shall** be identical to applying the evaluation steps in Subclauses 8.4.2.3 and 8.4.2.4 to the coverage addressed in any sequence.

Test method: Pick some combination of trimming and slicing operations on a given cov-

erage. Construct a set of *GetCoverage* requests by building all permutations of these subsetting operations. Compare the results of all requests whether

the result returned is identical. Pass test if all checks succeed.

A.1.41 *GetCoverage* exceptions

Test id: /conf/core/getCoverage-exceptions

Test Purpose: Requirement /req/core/getCoverage-exceptions:

When a WCS server encounters an error while performing a *GetCoverage* operation it **shall** return an exception report message constructed in accordance with Table 20 and chosen as follows:

- if the error occurs while performing some extension functionality: an exception as specified by the respective extension;
- otherwise, if an error occurs which is described in column "meaning of exception

code" in Table 20:

the corresponding exception as listed in Table 20;

- otherwise:

an exception as specified in Clause 8 of [OGC 06-121r9].

Test method: For each exception referenced in the requirement: Send an erroneous

GetCoverage request to the server under test provoking this exception, as per its definition. Check for proper exception reporting. Pass test if all

checks succeed.

A.1.42 Information coherence across request types

Test id: /conf/core/information-coherence

Test Purpose: Requirement /req/core/information-coherence:

For every coverage identifier returned in a *GetCapabilities* response, *DescribeCoverage* and *GetCoverage* requests on such an identifier **shall** always deliver information about the same OfferedCoverage object.

Test method: Send a valid *GetCapabilities* request to the server under test to obtain an

identifier list, idList, of the coverages offered.

For each identifier id within idList:

- Issue a valid *DescribeCoverage*, resulting in response d_{id}
- Issue a valid *GetCoverage* request retrieving the complete, unchanged coverage as specified in Subclause 8.4.2.2 (i.e., without any subsetting operation), resulting in response g_{id}
- Check if common components of d_{id} and g_{id} (as per schema) are equal

Pass test if all checks succeed.

A.1.43 Protocol binding extensions

Test id: /conf/core/protocol-extension

Test Purpose: Requirement /req/core/protocol-extension:

For the transmission of all operation requests and responses, WCS implementations **shall** support at least one WCS protocol extension, that is: an extension whose URI starts with

http://www.opengis.net/spec/WCS protocol-binding

Test method: Determine the list of supported extensions via a valid *GetCapabilities* re-

quest; check that there is at least one protocol extension listed.

-- end of ATS --